

6

MICROCOPY RESOLUTION TEST CHART NATIONAL BUREAU OF CHANDERD DWY 4



US Army Corps of Engineers

Kansas City District

# Harry S. Truman Dam and Reservoir, Missouri

American Archaeology Division Department of Anthropology, University of Missouri - Columbia Columbia, Missouri



DTIC FILE COPY

~ \* \* \* \* \* \*

|        | ASSILLED       |     |           |                      |  |
|--------|----------------|-----|-----------|----------------------|--|
| CURITY | CLASSIFICATION | .⊃₹ | THIS PAGE | (When ()are Entered) |  |

| REPORT DOCI   | UMENTATION PAGE   | READ INSTRUCTIONS<br>BEFORE COMPLETING FORM   |
|---|---|---|
| REPORT NUMBER   |   | I HECHIENT'S LATALOU NUMMER   |
|   | HD 41034/2  | 1   |
| TITLE (and Subtitie)  |   | S TYPE OF REPORT & PERIOD COVERED   |
| Cultural Resources Surv   | vey, Harry S. Truman Dam  | FINAL 1975-1980   |
| and Reservoir Project,  | Missouri, Volumes I - X   |   |
|   |   | S PERFORMING ONG REPORT NUMBER  |
|   | National Martine  | N/A<br>B CONTRACT OR GRANT NUMBER(s)  |
|   | horst, Nanette M. Linderer,   |   |
| House, Lisa G. Carlson,   | l Piontkowski, Deborah E.   | Contract Number:  |
| Michael K. Trimble,   | , pavia n. di ni in.  | DACW41-75-C-0202  |
| PERFORMING ORGANIZATION NA  |   | 10 PRT HAM ELEMENT PROJECT TASK   |
| University of Missouri  |   | ANEA S WORK UNIT NUMBERS  |
| American Archaeology D  |   |   |
| Anthropology, Room 15<br>Columbia, Missouri 65  | - Switzler Hall<br>211  | N/A   |
| 1 CONTROLLING OFFICE NAME A   |   | 12 HEPORT DATE  |
| US Army Engineering Di  |   | February 1983   |
| 700 Federal Buildinz,   |   | 13 NUMBER OF PAGES  |
| Kansas City, Missouri   | 64106<br>ADDRESS II Utterent from Controlling Office  | 2,054<br>1* SECURITY CLASS (at this report  |
| US Army Engineering Di  |   | 1 SECURITY CLASS (of this report  |
| 700 Federal Building,   |   | Unclassified  |
| Kansas City, Missouri   |   | 154 DECLASSIFICATION DOWNGRADING  |
|   |   | inclassified  |
|   |   |   |
| 18. SUPPLEMENTARY NOTES   |   |   |
| 9. KEY WORDS (Continue on reverse   | aide it mecassary and identify by block number  | ,<br>,  |
| Historical Gazeteer   | Euro-American Settlement  | Sac River   |
| History   | Site Testing  | Pomme de Terre River  |
| Architectural Survey  | Rock Sheltern   | Grand River   |
| Archeological Survey  | Environmental Studies   | Deepwater Creek   |
| Artifact Analysis   | Osage River   | Tebo Creek  |
| The ten volumes report<br>S. Truman Dam and Rese<br>counties in southweste<br>of historical, archite<br>and 1977. Volume I co<br>background for histori | the results of a cultural r<br>rvoir Project, Henry, Bentor<br>rn Missouri. The combined v<br>ctural, archeological survey<br>ontains an outline of Osage F<br>cal studies; Volume II is a<br>le architectural survey of th | resources survey in the Harry<br>a, St. Clair, and Hickory<br>volumes relate the findings<br>vs conducted between 1975<br>River history to serve as a<br>historical gazeteer. |
| D FORM 1473 EDITION OF  | I NOV 65 IS OBSOLETE UNCLASSI   | L I ED  |
| ··  | UNCLASSI  | FEILU   |

•

UNCLASSIFIED

SECURITY CLASSIFICATION OF THIS PAGE (Then Date Entered)

Block 20.

through IX report the archeological survey of the reservoir. Volume IV is a description of the archeological survey, the results of that survey, and an analysis of prehistoric settlement-subsistence patterns in the reservoir area. Volume V contains analyses of surface collections obtained during the survey, and includes studies of chipped stone tools, ground stone tools, hematite, ceramics, and projectile points.

Volume VI consists of an interpretation of the Euro-American settlement of the lower Pomme de Terre River valley. Volume VII is a study of the results of preliminary testing at several sites in the lower Pomme de Terre River valley. Volume VIII contains the results of excavations in rock shelters along the Osage River. Volume IX contains studies relating to tests conducted in early occupation sites in the reservoir area, and an analysis of some Middle Archaic materials.

Finally, Volume X contains four environmental study papers, detailing the bedrock and surficial geology, the historic plant resources, and special studies of the soils and geology or portions of the reservoir.

Block 7.

Russell L. Miller, Stephen A. Chomke, Andrea L. Novick, Charles E. Cantley, Janet E. Joyer, R. A. Ward, T. L. Thompson, C. V. Havnes, F. B. King, and D. L. Johnson.

## UNCLASSIFIED SECURITY CLASSIFICAT IN VE THIS PAGE (When Data Envered)

(

## CULTURAL RESOURCES SURVEY

# HARRY S. TRUMAN DAM AND RESERVOIR PROJECT

VOLUME II

HISTORICAL RESOURCES: HISTORICAL GAZETTEER AND MITIGATION RECOMMENDATIONS

> by Curtis H. Synhorst

k

6

A PROJECT CONDUCTED FOR THE UNITED STATES GOVERNMENT U. S. ARMY CORPS OF ENGINEERS KANSAS CITY DISTRICT

Under Contract No. DACW41-75-C-0202

by

501 361 3 5 1584 532

AMERICAN ARCHAEOLOGY DIVISION DEPARTMENT OF ANTHROPOLOGY UNIVERSITY OF MISSOURI-COLUMBIA

#### REPORTS OF THE

#### CULTURAL RESOURCES SURVEY

# HARRY S. TRUMAN DAM AND RESERVOIR PROJECT

#### Volume 1: CHRONOLOGY OF OSAGE RIVER HISTORY, by Curtis H. Synhorst. 399 pp.

Volume 11: HISTORICAL GATETTEER AND MITIGATION RECOM-MENDATIONS, by Curtis H. Synhorst. 340 pp.

Volume III: ARCHITECTURAL SURVEY, by Namette M. Linderer. 85 pp.

Volume IV: THE ARCHEOLOGICAL SURVEY, by Donna C. Roper. 253 pp.

#### Volume V: LITHIC AND CERAMIC STUDIES

- Part I: Ground Stone Implements, by Michael Piontkowski, pp. 1-25
- Part II: Hematite in the Harry S. Truman Reservcir Area, by Deborah E. House, pp. 27-72
- Part III: Introduction to the Truman Reservoir Pottery, by Lisa G. Carlson, pp. 73-120
- Part IV: Projectile Points, by Donna C. Roper and Michael Piontkowski, pp. 121-268
- Part V: A Preliminary Examination of Chipped Stone from Truman Reservoir, Missouri, by David E. Griffin and Michael K. Trimble, pp. 269-349

Volume VI: EURO-AMERICAN SETTLEMENT OF THE LOWER POMME DE TERRE RIVER VALLEY, by Russell L. Miller. 75 pp.

Volume VII: ARCHEOLOGICAL TEST EXCAVATIONS IN THE HARRY S. TRUMAN RESERVOIR, MISSOURI: 1975, by Stephen A. Chomko.

Volume VIII: ARCHEOLOGICAL TEST EXCAVATIONS: 1976, by Andrea L. Novick and Charles E. Cantley. 126 pp.

- Volume IX: PRELIMINARY STUDIES OF EARLY AND MIDDLE ARCHAIC COMPONENTS
  - Part I: Preliminary Archeological Investigations at Two Early Archaic Sites: The Wolf Greek and Hand Sites, by Michael Piontkowski, pp. 1~58
  - Part II: The Distribution of Middle Archaic Components in the Truman Reservoir Area, by Janet E. Joyer, pp. 59-80
- Volume X: ENVIRONMENTAL STUDY PAPERS
  - Part I: Bedrock and Sufficial Geology of the Earry 5. Truman Reservoir Area, West Central Missouri, by R. A. Ward and T. L. Thompson, pp. 1-21
  - Part II: Report on Geochronological Investigations in the Barry S. Truman Reservoir Area, Benton and Hickory Cristies, Micsouri, by C. Vance Haynes, pp. 23-32
  - Part III: Spatial and Temporal Distribution of Plant Resources in the Harry S. Truman Reservoir, by Frances B. King, pp. 33-58
  - YPart IV: Soils and Soil-Geomorphic Investigations in the Lower Pointe de Terre Valley, by Donale Lee Johnson, pp. 59-139

# CULTURAL RESOURCES SURVEY

HARRY S. TRUMAN DAM AND RESERVOIR PROJECT:

HISTORICAL RESOURCES, VOLUME II

# CONTENTS

| I.   | Introduction to Historical Gazetteer   | 1   |
|------|--|-----|
| II.  | Historical Gazetteer   | 5   |
| III. | Tabulation of Place Names in Historical<br>Gazetteer   | 264 |
| IV.  | Coded References for Historical Gazetteer  | 329 |
| v.   | Mitigation of the Impact of the Harry S.<br>Truman Dam and Reservoir on the Cultural-<br>Historic Resources in the Upper Osage<br>River Valley | 336 |

1 -, H-1

# INTRODUCTION TO HISTORICAL GAZETTEER

The Historical Gazetteer is intended mainly to be a reference work. However, in studying the names of places, one also encounters patterns that give new perspectives on the culture and history of the Osage River region. The patterns described below are one part of the heritage of place names.

Most broadly, dividing places between two categories, natural features (rivers, streams, creeks, prairies, springs, land forms), and cultural features (counties, towns, townships, schools, churches, ferries, mills), we find that there has been a tendency in the naming of places for the names of natural features to also attach themselves to cultural features. It was common for people to name their churches for rivers or streams (14%) or for land forms, situation, or location (21%). Likewise, many towns (17%) were named for their setting or other physical attribute, about one half of these for rivers and streams. However, the movement from the name of a natural feature to a cultural feature, did not work in the other direction. That is, rivers, creeks, streams, and other natural features only in very exceptional instances (less than 1%) took their names from towns, schools, churches or other cultural features. The identity of places by nomenclature tended to flow more from nature to culture than from culture to nature. Taking the specific kinds of places individually, we find a rough chronological outline that helps explain the more general pattern.

The Osage River and its larger tributaries were the first places named by white men in the region. The French attached names to these navigable waterways because of their economic importance which made each deserving of an

I

individual identity. In each of the names of the fourteen largest rivers and streams, some aspect of this French influence still remains, though often in a corrupted form. Of less importance to the French, who were fur traders or trappers and therefore not permanent settlers, but of prime importance to the American settlers who followed them, were the smaller streams or creeks. Most often the settlers named these smaller tributaries either for a characteristic plant or animal (35i) or some other natural endowment of the stream (19%). These features were flowing parts of nature before the settlers arrived and natural names seemed appropriate and meaningful for knowing the identities of these places. When later settlers arrived, they found early settlers and families, living along the streams almost as a part of the natural setting, and attached the names of these early settlers to the streams and creeks (31%).

While rivers and streams were important as positive reference points in the natural environment, the large expanses of tall grass or "prairies," were less positive reference points, known most often (67%) for their length, size or shape. Since the prairies were known as obstacles to transportation, common reference would be to a place "twelve miles across the prairie," hence, "Twelve Mile Prairie." Of all the names for natural places, these names, as well as the prairies themselves, have been changed the most by men. None of the historic prairie names are now commonly attached to these places that have long since lost their prairie character to agricultural subdivision.

Land forms and springs tended to acquire names of similar type and proportion as streams and creeks. Families and local figures gave names to many land forms (46%), followed in importance by descriptive names (20%), and

flora and fauna (13%). For springs, a name embodying the description, location, or character of the spring was most often attached (52%) followed by the name of a geographically close family or local figure (29%).

For the most part, cultural features acquired names after natural features. However, chronological generalization here is loose and adequate only for the broadest overview. The counties, first of the cultural features named, were named by the Missouri State Legislature before the Civil War, and reflect not that body's awareness of the natural environment but its desire to glorify national political figures (86%). Local families and early settlers were much more important in the naming of local settlements or towns (35%) than were these state and national figures (9%). Many towns took their names from natural features (17%), about half of these from rivers and streams. But few towns (4%) took their names directly from the flora and fauna that gave their names to so many natural features, especially rivers and streams. The hunters and gatherers who named so many streams and creeks were less influential by the time settlements formed.

County sub-divisions or "townships" were formed all through the nineteenth century. But more often their formation followed the growth of concentrations of families or settlements from which they took their names (22%) than preceded the growth of settlements to which they gave their names (1%). Even more often, the townships took their names from important natural features (31%), usually from the dominant river or stream. As in the case with towns, local figures were more important for sources of township names (20%) than were national or state figures (16%). Also as was the case with towns, the flora and fauna were relatively unimportant (2%) as sources of names for

و ال

townships. This was also the case for schools (7%) and churches (6%).

4

Schools and churches grew up together, usually following the formation of settlements. Schools, therefore, often took their names from towns or villages (18%), local landowners or local figures (25%). Almost as important was the natural setting (24%). But far down the list in importance were national figures (2%), ideals (5%), and church or Biblical influences (3%). Perhaps surprisingly, churches themselves got names more commonly from their natural setting (36%) than from Biblical or nominally religious sources (24%). The important businesses that were also important site referents, ferries (90%) and mills (55%), most often took their names from their owners and operators.

The brief, abstract, and suggestive comments above are not meant to summarize all the meaning of the Historical Gazetteer. While patterns are contained in the names of places, and are worth studying since the naming of places was an unplanned yet patterned form of behavior, the heritage of place names also finds importance in the diversity of names, the socially individual names like Fraction Point, Hog Skin, Lizard Lick, Bugtussle, Crackerbox, Hardscrabble, Hog Eye, Needmore, and many others, that defy neat categorization but remain part of the heritage of place names.

II HISTORICAL GAZETTEER Aaron Post Office (Bates) Near the west line of Mingo T. Established about 1892 and named for Aaron Stayton. OSHB, 63; BAB Adobe Church (Henry) Built in 1842 of adobe brick by Amasa Jones on his farm in Walker T. Named for construction material. HHSC, 452, 453 Adrian (Bates) Town in SE Deer Creek T. on Mo. Pac. R.R., founded in 1880 and named either for a Michigan town or for one of Mr. Talmadge's (general passenger agent for R.R.) sons. MHR, 10: 197-213; BCR Adrian School (Bates) Transferred from town. SSE Agricola School (Henry) NE Big Creek T. Named for Masonic Lodge in Carrsville. WHD; SSR Akard (Cedar) Later Owen's Mill A trading point near the mouth of Bear Creek named for Judge J. M. Akard. Established at the end of the Civil War. Also known as Hubbard Mill, Tatum Mill, Crows Mill. Dam built SE; NE; NE2, T34; R26. JAJ; JAG Alberta Post Office (Henry) Northern Bethlehem T. established at Will Logan's store. Named for Alberta Steele (1381), the admired daughter of Jack Steele, a Clinton traveling man

who stopped at the store often Now extinct. HH, 204

Alder creek (Cedar)

A stream flowing near El Dorado and emptying into Cedar Creek named for the many alder bushes growing along its course. JAJ; JR

UNU, UN

Alder School (Cedar)

A local family name. SSR

Alexander's Mills (Benton)

A post office in SW Alexander T. from 1862 to 1868. Named for Judge George Alexander, an early settler from Kentucky who first settled on Turkey Creek in 1832. He was elected county judge in 1836 and served until 1844. LHB, 17

# Alexander Township (Benton)

SW corner of county, taken out of earlier Montgomery T. which is now NW corner of Hickory County. From 1873 to 1876 it was known as Alexandria T., then reverted to Alexander T. Named for Judge George Alexander.

LHB, 33

Alice (Cedar)

Named for a woman in the neighborhood. A store NW of Stockton 8 m. and founded about 1870. (J. A. Jackson; J. A. Gunnier) Also called Horse Creek and Mule Creek. CGM, 127-8

 $CGM_{12}^{-0}$ 

Allen School (Benton)

Located in NE Tom T. and named for a landowner in

the area.

Allen's Prairie (St. Clair)

In Collins T. named for a family living on the prairie. Named for the prairie area near Colling back in the 1840's. Named for William Allen, a settler there. People in the bottom lands did not appreciate the land in the Allen prairie as being very productive. A few people settled there and broke the prairie with mule and bull tongue and plow. Allen came from Virginia in about 1840 with a large family and many slaves. Allen was one of the few men in the neighborhood wealthy enough to have a saddle horse especially used for riding and saved from the plow. HHSC, 1051

Almon (Hickory)

0

1

e

A post office, 1886-1922 in the E part of Stark T. A family name. Formerly called Goose Neck. The town was not platted. A water mill was built about 1854 on the Little Niangua Creek and the post office was established in 1868. HHI, 50

Altona (Bates)

A village in SE Grand River T., laid out in Jan. 1860 by William Crawford who named it for his home town, Altoona, Pa. But Eaton says it was named for the Prussian city of Altona, near Hamburg. This contention is supported by the spelling. Perhaps this is a case of "contamination" or double origin.

HCB, 828; MHR, 10: 208

Altona School (Bates) From the town. American School (Henry) In Walker T. Named to distinguish it from Germantown district nearby. Also called "Sorghum College" from the sorghum made near the school. SSR; JO Amity School (Cedar) An ideal name. SSR Amoret (Bates) A town on the K.C., Ft. Scott and Gulf R.R. in W part of Homer T., laid out in 1890 by the Missouri Coal and Construction Company. Named by the founders for the Amorites, one of the tribes of Canaan (Gen. 15:16). The Amorites were as ungodly and depraved as any tribe of Canaan. AHB, 275 Amos (Vernon) A town laid out in 1894 when the K.C. Southern R.R. was built and named for Mr. Amos Nickerson who already had a store there. VPB, 29 Amsterdam (Bates) (earlier Burrows) Laid out by the Amsterdam Town Company when the K.C. Southern R.R. was built in 1891. The railroad was financed by Holland Capital and the town was named for Amsterdam, Holland. AHB, 267 Antioch Christian Church (Hickory) 1 m. SW of Pittsburgh. The building was put up in 1875. Cf. above. Perhaps 30 Missouri counties have a church named "Antioch," usually Christian.

łe

Biblical name. GHH, 256 Antioch Church (Hickory) Primitive Baptist church on North Prairie, 4 m. NW of Cross Timbers. This was the first church in what was then (1833) Benton County. LHB, 68 Antioch School (Benton) (Henry) Biblical. SSR Appleton City (St. Clair) (earlier Arlington) This name was given to the town about 1872 in honor of D. S Appleton (1824-1890) of the Appleton Pub. Company who gave \$500 library to the City. EB, II, 123 Appleton Township (St. Clair) Organized in 1880 and named for the town. HHSC, 1000 Ararat School (St. Clair) A biblical name. SSR Arbor Grove M.E. Church South (Vernon) In Montavallo T. organized in 1881 by Mrs. Sarah G. McAllister and named for the bush arbor office in which the first Sunday School was held. HVH, 861 Archer Creek (Benton) In E Cole T., a west branch of Big Buffalo Creek. Probably a family name.

9

Ċ.

Argos (Benton) Extinct town just a mile or less E of Warsaw on the road toward Jefferson City. NMM, 1846 Arkansas School (St. Clair) In Dallas T. named for its location in country similar to Arkansas and for the backwoods people. SSR Arlington (St. Clair) (later Appleton City) Laid out Sept. 22, 1870 and named for a man who ran a hotel there. HHSC, 1,004 Arnica (Cedar) (later Fincastle) Named for a spring which people thought contained the medicinal properties of arnica. Called Fincastle in 1882. (Arnica -- herb with yellow flowers made into tincture and used as stimulant and curative for bruises and sprains) Now extinct. GH Arthur (Vernon) Village laid out by Frank P. Anderson March 30, 1881 on the Mo. Pac. R.R. named for one of Mr. Talmadge's sons (general passenger agent for the R.R.) BCR Arthur School (Vernon) From town. SSR Ashworth School (St. Clair) For a local figure. SSR

Athol (Bates)

L

A coal station in Western Lone Oak T. on Mo. Pac. R.R. Named for a station, now extinct. Probably for a sub-division of E. K.C. named by an investment company for a hilly district in northern Perthshire, Scotland, then shortened; now a stock American place name.

AB

Austin City (Henry) (also part of Deepwater P.O.) Town in S part of Walker T. started by Dr. Amasa Jones and John H. Austin, teacher at Harmony Mission for whom the town was named. The P.O. was called Deepwater because there was another Austin in the state. The town was moved to Germantown about 1864. Today all that remains is an adobe house.

ABC; NBC

Austin's Mill (Vernon) (later Ball's Mill, then Balltown, then Little Osage) W part of Osage T. founded by Cecil D. Ball in 1839 for whom it was later named. Originally named for D. H. Austin who came from Ky. to Mo. in 1835 and had a mill there in 1836. VH, II, 652

Avery (Benton and Hickory)

Village on the border line between Benton and Hickory and partly in both. Named for Henry Avery one of the commissioners appointed by the General Assembly of Missouri in 1837 to select a county seat for Benton Co. First stock of goods brought to this trading point by Wright and Rash, Feb. 10, 1890, 1 m. E of the present village site. In

1897, William Bynen built the first store on the present site. PG Avery School (Benton) In SE Alexander T. for the town. SSR Avery Settlement (Henry) In NW Tebo T., named for a family who settled there in an early day. HHSC, 91 Avola (Vernon) Town in SW Drywood T. platted in 1869 named from a combination of letters of two or three names of early settlers in that community. VH, 576 Avola School (Vernon) From the town. SSR Bacon Township (Vernon) Organized out of Osage T. in 1856 and named for James Bacon who lived in St. Clair on the Vernon County line as early as 1840. He died Oct. 28, 1854. HVH, 709 Badger School (Vernon) Named for Dr. Albert Badger, a local figure. SSR Badger Township (Vernon) Organized in 1873 and named for Dr. Albert Badger,

a popular physician. He came from New Orleans and settled in the NE part of Vernon in 1844. Died March 14, 1911. HVH, 438 Bagnell Dam (Miller) Named for town which was named for William Bagnell, the contractor who built the branch line of the Mo. Pac. R.R. of which Bagnell is the terminal. PG 1886 Baird College (Henry) Founded at Clinton by H. T. Baird of Hardin College, for whom it was named. Extinct. HH, 162 Baker Post Office (St. Clair) In N part of Jackson T. established in 1869, discontinued 1918. Named for Mr. Ike Baker (1848- ) who was postmaster. HHSC, 1040 Baker's Store (Cedar) Baker's Store is a country store named for the owner and operated since 1915. JAJ; JAG Bakersville (Vernon) A settlement six miles and a half NW of Nevada established in 1926 by George Baker for whom it was named. DF Balke Prairie School (Benton) In North Central part of Williams T. named for a family who owned land on this prairie.

(

ŀ

Ballard Post Office (Bates) NW Spruce T. established about 1886 and named for Hon. J. N. Ballard (1842-7) presiding judge of the county court and later state senator. BCD Ballard School (Bates) From town or P.O. SSR Ballou's Branch (Benton) A small branch, 4 m. long, in S part of Lindsey T. emptying into the Osage R. Named for D. C. Ballou, who called out the militia during the Slicker War in 184(-1. Also judge of the circuit court, 1859. He was the first surveyor (1840-44) and first resident attorney in the county. GHB, 455, 486, 491, 526 Balm (Cedar) (earlier Cedar Springs) So called for the medicinal qualities of the water. Laid out in 1884. MHR 16, 421 Balltown (Vernon) (earlier Austin's Mill, Ball's Mill, later Little Osage) Adopted by Mr. Ball soon after 1839 when he set up a country store and home. HVH, 386 Barber Hollow (Benton) NW Lindsey T., leading E into Little Tebo Creek. Probably family name. Barker's Creek (Henry) Tributary of Tebo Creek in SE Springfield T. named for Dick Barker, an early settler who settled on

the stream near Mt Olivet Church in 1839. HHSC, 479

# Barnes School (Cedar)

Local family name.

### Bates County

Western border county in Missouri. Origin of name is controversial. For Frederick Bates (1777-1825) sec. of La. Ter. 1806-12, sec. of Mo. Ter. 1812-21, gov. of Mo. 1824-5, or for his still more famous brother Edward Bates (1793-1869) lawyer and Congressman, 1826-28, national Whig leader and Attorney General of U. S. under Lincoln, 1860-4. All the possibilities presented by F. Shoemaker in Bates County Democrat, June 22, 1916. The matter favors Edward Bates. See Territorial Laws, II, 331 and Laws of Missouri, 1840-1, p. 30 for reference to the original act creating the county which settles the question, "... a new county to be called the county of Bates, in honor of Frederick Bates, Late Governor of the State of Missouri." The area of Bates County was successively included in Howard Co. (1816), Cooper Co. (1818) then in Lillard Co. (1820), Jackson Co. (1825). It was finally named Bates County by Act of Legislature on Jan. 16, 1833; then Jan. 29, 1841 it was attached to Jackson Co. for civil and military purposes. In 1855 the present Vernon Co. was cut off and the boundaries have since then remained fixed. An old settler, remembering the frequent reorganizations of counties in this territory, said "We lived in four counties ... and did not move once ... it was first Van Buren, then Cass, then Vernon and now Bates." For Bates County history see:

م' لم

History of Bates County, Mo., (Cleveland, 1918), 983 p. Old Settlers' History of Bates County, Mo. (Amsterdam, Mo. c. 1897), 212 p. History of Cass and Bates Counties, Mo. (St. Joseph, 1883). OSHB, 195-6 Batesville Post Office (Bates) Named for county and located at Harmony Mission in 1841 and moved to Papinsville in 1848. Name given to Harmony Mission, the only settlement shown in Bates County in the 1840's. AHB, 307; M Baugh School (Benton) NW Lindsey T. named for owner of the land. SSR Bear Creek A tributary of the Osage mentioned by Pike in Coues. Does not appear on present maps. Named for an Indian chief. CZP, n. 382; HHSC, 889 Bear Creek (Cedar) (also called Payntersville) Town named for nearby creek. Began as a trading post in the 1850's. Just after the Civil War Charles W. Paynter and Jefferson Jackson opened a store there. People started calling the village Payntersville, but the P.O. was still called Bear Creek. JR, JAJ, JSB Bear Creek (Henry) Tributary of Deepwater Creek. Probably named for the animal. HHSC, 468

Bear Creek Church (Henry) Methodist Episcopal Church organized in 1835 and named for nearby creek. HH, 120

Bear Creek School (Cedar) From town or township.

Bear Creek School (St. Clair) From stream.

Bear Creek Township (Henry)
In SW county, organized in 1873 and named for the
stream.
HHSC, 468

Beaver Creek (Benton) See Knobby Creek.

Bedford (Vernon) (later Handley, then Panama) The earliest name of a town in the coal mining district in the north part of Osage T. founded about 1880; named for Jack Bedford, coal mine operator and superintendant for the Rich Hill Mining Co. and owner of the land. After Bedford lost influence, renamed Handley. WHA, NH

Bee Branch (Henry)

A tributary of Big Creek in the NW Big Creek T. named for the wild bees so common along the creek in trees. (common in Missouri) WHD

Bee Branch School (Henry) For the stream.

Bellamy City (Vernon) Town in Dover T. laid out by Thomas Bellamy in Sept. 1882. Named for his brother Henry R. Bellamy who came from Carthage in about 1881. Both were from England originally. HVH, 848 Bellamy School (Vernon) For the town. Bells Mill (Bates) Saw mill on the Marais des Cygnes built shortly after the Civil War and named for James S. Bell (1836-?), who came to Bates in 1867. HCB, 892 Bell's Mill (Cedar) Built on Bear Creek in the 1840's and named for the builder and operator, Mr. Bell. JAW, JSA Bells Mill Post Office (Bates) In E New Home T., named for the mill above. Belmont (Henry) (later Spring Grove, then Windsor) Earliest name for town in NE Windsor T. founded by R. F. Taylor and Mr. Majors in 1855. Later called Spring Grove because Belmont was already taken as a P.O. name. Called Belmont either after the wife of a founder or after Portia's home in Shakespeare's Merchant of Venice. HHSC, 379, 384 Belmont School (Eates) Literary? Belmont School (Vernon) SW Harrison T. built in 1855 on land given by James McKell. Literary name? above.

بر المور

Belvoir (Vernon) (earlier Son's Ferry) After Belvoir Castle in Leicestershire, England. Norman-French name. HVH, 547

Belvoir School (Vernon) For town.

Bender's Field (Benton) At the confluence of the Grand and Osage Rivers. W&M, III, 146

Benton County

In west central Missouri. Organized Jan. 3, 1835 out of parts of Pettis and Greene counties. In 1845 it lost some territory to the new Hickory County. In 1841 it lost some territory to Camden County, land west of the Niangua. In 1845 it lost 216 sq. m. in NW, between Windsor and Ionia, to Pettis. Named for the U.S. Senator (1821-51). Counties in seven other states bear his name; thirty towns and villages. For Benton County history see:

Frontier Days, Pioneer History of Benton County, Mo. (Lincoln, Mo. New Era Pub. Co., 1963) 30 p. History of Cole, Moniteau, Morgan, Benton, Miller, Maries and Osage Counties, Mo. (Chicago, Goodspeed, 1889) 1172 p. History of Benton County, Mo., James H. Lay and George C. Worth, (Warsaw, 1912) 135 p. A Sketch of the History of Benton County, Mo., James H. Lay, (Hannibal, 1876, reprinted) 76 p. The History of Benton County, K. K. White and K. W. Miles (Clinton, 1969) 3 v.

```
Benton School (St. Clair)
     For Mr. Green Benton, local leader.
Benton Township (Cedar)
     Laid out by first court and named for T. H. Benton.
     Established May 8, 1845. Reorganized May 25, 1857
     and Feb. 6, 1880.
     HC, 390-7
Bentonville (Benton)
     Post office since 1891 in SW Alexander T. for
     Senator Benton or the county.
     MHR, 10:209
Berry Bend (St. Clair)
     Bend in Osage R. in NE St. Clair next to Benton
     County; the area labelled "park" on Z. Pike's
     notebook map.
     JZP, pl 18
Berry School (Henry)
     For local figure.
Bethel Church (Benton)
     Christian Church on Little Tebo Creek organized
     June 24, 1842, discontinued by 1861. A biblical
     name, the site of Jacob's dream (Gen. 28: 19),
     signifying the house of God.
     LHB, 68
Bethel Church (St. Clair)
     In N Polk T. organized April 29, 1837 by Rev.
     Elijah Williams and Rev. Niram Savage. From
     Bible as above.
     HHSC, 1044
Bethel M.E. Church (Vernon)
     Erected in Coal T. in 1876. From Bible as above.
     HVH, 566
```

20

Bethel School (Bates) From Bible as above. Bethel School (Cedar) From Bible as above or from church. Bethel School (Vernon) From Bible as above. Bethlehem Baptist Church (Henry) In Bethlehem T. organized in Sept. 1854 by Elder Peter Brown at the residence of James Lee. From Bible meaning "house of bread." HHSC, 487 Bethlehem School (Henry) For church. Bethlehem Township (Henry) In SE organized in 1873 out of part of Grand River T. and named for the church. HHSC, 486 Bever School (Bates) For local figure. Big Buffalo Creek (Benton) Flows out of Morgan through E. Benton. So called for buffalo found here by early settlers. AM Big Buffalo School (Benton) NE Cole T. named for stream or animal. SSR Big Coal Bank (Henry) Coal bank 3½ m. from Windsor named because of its notable size.

HHSC, 380

R

4

¢

Big Coon Creek (St. Clair)

Tributary of Sac River in S. part of county. Named for raccoons. HHSC, 889

Big Creek Township (Henry)

In N. county, one of the first four T. created. Reorganized in 1873. Named for the stream. First voting precinct and election Aug. 1836. HHSC, 444

Big Deer Creek (Hickory and Benton)

Flows NE from Hickory into Benton and into the Osage River. Named for the plentiful deer and called big to distinguish it from its tributary, Little Deer Creek. CGM, 23

Big Mill Creek (Hickory) See Mill Creek.

Big Monegaw Creek (St. Clair) (also Big Monegan) Tributary of the Osage River named for the Indian Chief of Osage. CZP, 385

Big Spring (Benton) Medicinal spring near Cole Camp. Named for its size. GHB, 459

Birch Branch (Vernon)

1

Tributary of Little Drywood Branch in north central Center T. named for the tree. HVH, 583

Bird Branch (Benton) In NE Lindsey T. running east where it joins Duren Creek. Named for a local family. RIR Bird School (Benton)

In SE Alexander T. named for Bird Branch.

Birdsong Post Office (St. Clair)

In center of Washington T. named for W. S. Birdsong who owned the farm adjoining the P.O. Birdsong Was a Missionary Baptist minister born in 1859 in Moniteau Co., Mo. and came to St. Clair in 1869.

Bishop's Store (Benton)

In S Alexander T. The post was originally established by John F. Hogle, an Indian agent for the U.S. Government, and a Frenchman named Narcisse Pensineau at the mouth of Hogle's Creek, where they found the largest Indian village. Then called Hogle's Trading Post and was the first white settlement in Benton Co. Around 1832 Thomas J. Bishop set up a store here but folded in 1837-38 when the Indians left. The village of Bishop's Store had a P.O. from 1860 to 1868. LHB, 15, 25

Black Jack (St. Clair) (Also Sample)

This name was given to Sample Post Office by the settlers for its location in black jack timber. LC

Black Jack School (St. Clair) For the town or post office.

Black Oak (Hickory) See Preston.

Black Oaks Creek (Henry)
Tributary of Grand River in S Bogard T. named
for the trees along the stream.
HHSC, 440

Black School (Bates)

For A. Black, a local figure.

Black Sulphur Springs (Benton)

Six medicinal springs 5 m. W of Warsaw, on the Osage R. noted as a resort before 1861. Probably called "Black Sulphur Springs" to distinguish them from nearby White Sulphur Springs. Campbell (1874) called them Clark Sulphur Springs, for an early landowner. GHB, 458

Blaine (Benton)

P. O. in 1892 named for James Gillespie Blaine (1830-93) now extinct.

Blaine (Vernon) (later Marion, then Humble, then Horton) On the Osage River, ½ m. N of the Marmaton, laid out on land given by Charles L. Humble on March 29, 1884, after whom it was later renamed. The original name for the Plumed Knight who lost race for presidency in 1884. HVH, 394

Blair Line (Henry and St. Clair) See the K.C., Osceola and Southern R.R.

Blair School (Vernon)

From Civil War days.

Blairstown (Henry)

Town in NE Bogard T. laid out by a R.R. company and named in honor of John I. Blair (1802-99), a noted capitalist, who was connected with the R.R. for years and worked on 20 R.R. over his career. Blairstown located July 9, 1885 on R.R. HH, 105, 163

```
Blairstown School (Henry)
     From the town.
     SSR
Blakely's Mill (St. Clair) (earlier Boots Mill, later
     Iuka Springs)
     Blakely bought the mill from Boot after the Civil
     War.
Blakey's Mill (Cedar)
     Built in 1840's on Sac River by Blakey.
     HC, 360
Blakey Church (Vernon)
     First church in Clear Creek T. built by Rev. R. A.
     Blakey from whom it was named in 1857.
     HVH, 458
Blalock School (Henry)
     E Bethlehem T. built before 1861. Named for Mr.
     Blalock's home, nearby. In 1881 replaced with
     Star School.
     SSR
Bledsoe (Hickory)
     P. O. 1867-8 in E Montgomery T., 3 m. N of Wheat-
     land. Named because the office was kept in
     Bledsoe Montgomery's house. He was a son of
     Judge Joseph C. Montgomery for whom Montgomery T.
     was named. Bledsoe was a settlement before Wheat-
     land was founded, on the Quincy and Hermitage
     Road. Bledsoe was on the Butterfield Stage route,
     the Warsaw and Bolivar road.
     NMM, 1860
Bledsoe's Landing (Benton)
     Where old military road from Palmyra to Springfield
     crossed the Osage R., 11/2 m. above Warsaw.
```

(

Established in the fall of 1831 by Lewis Bledsoe for whom it was named. Also called Osage, New Town or Log Town and Bristoe's Town. In 1837 it rivaled Warsaw for the county seat. The settlement survived as late as 1855. This place called "Osage" on <u>Revised Greenleaf Brattleboro, 1842</u> ma<sub>2</sub> WG; LHB, 36

Blue Branch (Benton)
SE Lindsey T., running N into the Osage R., named
for color of water.

Blue Mound School (Vernon) For mound nearby. SSR

Blue Mounds (Vernon) (Also called Twin Mounds) Two natural mounds located in NE Blue Mount T. From a distance the larger mound appears hooded or capped in a blue veil. CZP, n. 385

Blue Mound Township (Vernon) For mound above.

Blue Ridge School (St. Clair) For landscape. SSR

Bluff Springs School (Cedar) For a stream.

Board School (Vernon) For Mr. Abel S. Board, a local figure. SSR

Boeschenville (Benton)

A P.O. 1876-1900 in NE Benton on Haw Creek named for two early settlers on that creek, John and

•

Gesche Boeschen. First called Boeschen's Store. GHB, 512 Bogard Township (Henry) In NW Henry, organized Aug. 1857 and named for the stream. There never have been any towns in the T. unless Urich, founded in 1871, can be called a town. HHSC, 429, 439, 440, 441 Bohrenburg School (Benton) (Also Bahrenburg) In central Williams T. named for early landowner. SSR Bone Fork Creek (Bates) Tributary of Miami R. in NW Pleasant Gap T. named for a man who settled in this county several years before the Civil War. HCB Boone Branch (Benton) In N Union T., a branch of Mossy Creek. Boot's Mill (St. Clair) (later Blakely's Mill, then Iuka Springs) Earliest name of a town in NW Osage T. named for Martin S. Boot, a native of Virginia, who came to St. Clair in 1853. HHSC Bowen (Henry and Johnson) In Windsor T. of Henry on county border, established by Bowen Coal Co. in 1930 for which it was named. RJB Bowling Green School (St. Clair) Borrowed from Ky. SSR

```
Box School (Benton)
     In WC Fristoe T. named for a landowner.
     SSR
Box Township (Cedar)
     Laid out by the court in 1855 and named for Mr. Box
     who dug his coffin out of a big walnut log about
     1835. This odd behavior caught wide attention and
     so the T. was named for him.
     HC, 390; JAJ
Boyler's Mill (Benton)
     P.O. 1867-8 on NE border of Cole T. later moved
     into Morgan Co. Probably named for an early
     proprietor.
     GG
Boyler's Mill (Benton)
     P.O. from 1874, 1876-1921 16 m. SW of Versailles
     in NW Buffalo T. Named for James Byler, changed
     to Boyler by P.O. department. A water flour mill
     located here. Spelled Byler's in Hayward's
     Gazetteer in 1853.
     HG
Brackney School (Bates)
     For a local figure.
Bradford School (St. Clair)
     For a local figure.
Brandon (Benton)
     P.O. 1910-33 near the N border of White T. Named
     for a prominent landowner.
     EHP
```

đ

[\_\_

Brauersville (Benton) P.O. 1886-97 and small village in Union T. named for Frederick Brauer (born about 1826) who served as postmaster for 8 years. PG Brickley Hollow (Benton) In central Cole T., leading SW into Cole Camp Creek. A family name. Brill's Hill (Benton) Scenic hill along the shore of Lake of the Ozarks named for an early landowner, Charles Brill who was a Union soldier in the War of 1861. CGM, 494 Bristoe's Town (Benton) See Bledsoe's Landing. Bristow (Vernon) Town in Badger T. established about 1889 or 1890. Named by a person in the neighborhood for Senator Joseph Little Bristow (1861-), who was assistant postmaster general. Bristow was a senator from Kansas (1909-1915). MBM Bronaugh (Vernon) Town in Moundville T. laid out in spring of 1886 when the Nevada and Minden R.R., now the Joplin Branch of the Mo. Pac. was built by the Bronaugh Town Co. Named in honor of W. C. Bronaugh, owner of the land where it was built. Capt. C. Bronaugh spent 13 years trying to secure freedom for the Younger boys who had been sent to prison for life after the Northfield, Minnesota raid, Sept. 7, 1876. Bronaugh, like the Youngers, was a

Confederate soldier. When the Younger boys were finally released, Capt. Bronaugh brought them back to Henry and Vernon counties, where both got a hero's welcome. HVH, 721; HH, 208 Bronaugh Church (Henry) In SE Springfield T. named for Mr. Frank Bronaugh. HHSC, 484 Bronaugh School (Henry) For Judge C. C. Bronaugh, a local figure. Browder School (Hickory) In S Stark T. named for an early landowner. EIM Browning School (Henry) For Mr. Frank Browning, a local figure. Brownings Ferry (Henry) Near Brownington on Grand River, run by Mr. Browning before the Civil War. GG Brownington (Henry) Village adjoining Consville, founded by Capt. Consallis or Consalus, in 1869 on the Clinton and Osceola R.R. and named by the people for Mr. Browning who had been a large slave owner and owned land on which the town was built. Mr. Consallis (Consalus) was a Republican and therefore not respectable enough to have the town named for him. HHSC, 465Brownington Presbyterian Church (Henry) Organized in 1873 and named for the town. HHSC, 465

```
Brownington School (Henry)
     From the town.
Brown Mill (St. Clair)
     Water mill on Clear Creek west of Tiffin 2 m. built
     about 1850 and named for an early settler who
     operated the mill.
     HHSC, 871
Brush College School (Bates)
     For flora.
     SSR
Brush College School (Vernon)
     For flora.
     SSR
Brush Creek (Benton)
     Rises in NW Benton and flows SW into Henry and Tebo
     Creek near the county boundary. Named for thick
     brush on its banks.
     GHB, 456; PH
Brush Creek (St. Clair)
     Tributary of the Sac E. in S St. Clair named for
     the brush on the banks.
     HHSC, 889
Brush Creek School (St. Clair)
     From the stream. See Civil War Cemetery in school
     yard and Capt. B. F. Cook's stone.
Brushy Branch (Bates)
     Tributary of Elk Fork in E Grand River T. mentioned
     by Pike and named for brush on the banks.
     CZP, n. 389
Brushy Branch (Henry)
     Tributary of Deepwater Creek in W Walker T. Named
```

for brush on banks. HHSC, 450 Brushy Church (Henry) Organized by S. Brown in 1877 in Bogard T. Named for its location near Brushy Creek. Now extinct. HHSC, 442Brushy Creek (Benton) In E Cole T. rising near Zora and running SW into the Osage R. near Lakeview Heights. Named for brush on the banks. Brushy Creek (Henry) Tributary of Big Creek in Bogard T. named for the brush on its banks. JO Brushy M.E. Church (Henry) Organized in Oct. 1866 on Brushy Creek in Walker T. named for its location and later moved to Prairie Zion Church. HHSC, 453Brushy Mound (Bates) SE New Home T. named for the brush growing on the mound. BM Brushy Mound (Vernon) (later Letiembre Hill, then Tiembre Hill, then Timbered Hill) First name of a natural hill on S side of Marmaton in Blue Mount T., for flora. VH, II, 648 Bryan School (Bates) For the Great Commoner, William Jennings Bryan. SSR

32

I

Bryan School (Vernon) For the Great Commoner, William Jennings Bryan. SSR Buck Branch (Benton) In the center of Union T. running W into Big Deer Creek and named for the animal frequently spotted by pioneers along its banks. Buckeye Creek (St. Clair) (Later Wrights Creek) Charted by Pike in St. Clair Co. Named for the flora growing along its banks. CZP, II, n. 381 Buckhorn School (Bates) In SE Last Boone T. and named for a Buck's horn that had been nailed over the door by two men in the community in an attempt to settle a dispute whether to name the school for Mr. Halderman or Mr. Galloway, two citizens. SSR Buckley Hollow (Benton) In N Union T. leading W into Big Bear Creek and probably named for an early landowner in the county. Buffalo Creek (Benton) See Big Buffalo Creek. Bugtussle (Cedar) A store established about 1921 E of Arnica was named this jokingly and became customary. 3.7 m. E of Arnica -- at the turn of the road -- where the road jogs south. The store ran until the 1940's. JAG; AMW; CA

Bull's Horn River (Vernon) Named for Marmaton on Bradbury's map. Bunker Hill School (Henry) In E Bogard T. built on a hill and named for a fist fight between early settlers that earned the region the reputation for being the site of the "Battle of Bunker Hill." SSR Burdett (Bates) A town in WC East Boone T. on Mormon Fork Branch, laid out in 1870 by Daniel Cauthrien and Oliver B. Heath and named after Hon. S. S. Burdett (1836-1914), a member of Congress from 1869-73. AHB, 264 Burnett's Branch (Bates) Tributary of the Marais des Cygnes in New Home T. Named for Jermiah Burnett who came to New Home T. in 1849. HCB, 890 Burdett School (Bates) From the town or P.O. Burnett Station (Johnson) Burgess School (St. Clair) For Mr. Benton Burgess, a local figure. SSR Burns School (St. Clair) Named for Mr. John Burns, a local figure. SSR Burrows Post Office (Bates) (Later Amsterdam) In WC West Point T. named for first postmaster, Freeman Burrows. OSHB, 62

34

Busbee School (Vernon) Named for Mr. Moses Busbee, local figure. SSR Butcher (Hickory) Once known as Fairview. W Hickory on Hwy T, W of 62. Butler (Bates) Town in C Mount Pleasant T. laid out April 19, 1852 and named for Orlando Butler (1791-1880) of Ky. who was very popular with the southern Democrats and ran for President in 1848. AHB, 247 Butler Academy (Bates) Organized in 1874 in Butler and named for the town. Destroyed by fire in 1900. HCB, 865 Butler School (Bates) From the town. Butler Township (St. Clair) In NE St. Clair, organized in 1868 and named for William Orlando Butler, general in the Mexican War and Congressman (1839-43). HHSC, 1034 Byler Branch (Benton) In central Cole T. rising near Edmonson and running SW into Cole Camp Creek. Early spelling of Boyler of Boyler's Mill in same locality. Calhoun (Henry) Town in SE Tebo T. laid out by James Nash in 1837 and named after John C. Calhoun (1782-1850) of S. C. Nash first settled on this place in 1835. Calhoun was the leading contender for location of

the county seat until the commissioner; decided to found it at the center stake of Rives County and hence, Clinton. HHSC, 425-7

Calhoun School (Henry) From the town. SSR

Cal Waldo Bend (St. Clair) (Later Harris Bend)
Fork in the Sac River named for Calvin Waldo who
settled on the Sac River in Osceola T. about 1832.
d. 1858.
HHSC, 823

Campbells Station (Bates)

Town on the Marais des Cygnes River established after the Civil War and named for a family store near there. Now extinct. WRM

Camp Branch (Bates)

Tributary of the Osage, in SW Hudson T. named by early settlers for the people who camped there on their way to the Kansas Territory. AHB, 282

Camp Branch (Henry)

Tributary of Deepwater Creek in E part of Walker T. named because settlers camped here when freighting goods across from Boonville. HHSC, 450

Camp branch (Vernon)

Tributary of the West Fork of Clear Creek so named because Confederate soldiers camped here during the Civil War. VH, II, 536

Camp Branch Church (Henry) (earlier Stone Chapel, later Montrose Cumberland Presbyterian Church) Given in 1869 for the stream. Camp Branch M.E. Church (Henry) Organized in 1850 in Walker T. named for the nearby stream. HHSC, 454 Camp Branch School (Henry) For the stream. Camp Clark (Vernon) Located 3½ m. SE of Nevada by Brig. Gen. Harvey C. Clark, Brig. Gen. James A. DeArmand, and Major Willia: L. Chambers in 1908 and named for Clark, commander of the Missouri National Guard (1899-1921). PMP Cane Hill (Cedar) Trading point in S Cedar. Tom Dale and his son, Bill, and John Rountree opened the first business there in 1868. Dale named the place for the cane produced here. (Most descriptive place names with "cane" or "caney" modifiers are found in SE Mo.) In 1975 still a thriving general store with gas pumps and a few new houses close by. JR Cane Hill School (Cedar) From the town. Cantrell Hollow (Benton) In N Union T. leading SW into Big Deer Creek. Probably a family name. Caplinger Mills (Cedar) (earlier Williams Mill, later Sacville)

Town named for Samuel Caplinger who moved there from Tenn. in 1842 and bought Williams Mill on Sac River. MHR, X, 273 Caplinger Mills School (Cedar) For the town. Carbon Center (Vernon) Town settled in 1879, laid out in 1881. In center of the coal fields in NE Osage T. Named for the mineral deposits. HVH, 394 Cardinal River (Benton) See Turkey Creek. Carl School (Vernon) For Mr. Ursula A. Carl, a local figure. Carrsville Mill (Henry) Established in Big Creek T. by early settler for whom it was named. (W. H. Dorman) 12<sup>1</sup>/<sub>2</sub> m. NW of Clinton. In 1874 it had a flour mill, general store and 50 people. CGM, 231 Carrsville Post Office (Henry) (later Petersburgh) Earliest name for town in Big Creek T. Established about 1875. Carrsville Union Church (Henry) So named because all denominations met there. HHSC, 446Catherine Post Office (St. Clair) In SW Polk T. Established in the store of Mr. Vigus Bridges and named for a daughter of one of the postal officials. PG

Cave -- There are probably 50 places in Missouri with cave in the name, Cave Springs, etc.; but none in the Osage region. Lots of them are just to the east and south.

Cedar Church (Cedar)

Baptist, organized by Obadiah Smith in 1838 and named for the creek. It served as church, school house and community center.

Cedar County

U

Named for Cedar Creek, not as Eaton says, for the main stream in the county which is the Sac River. There were cedars on the bluffs overlooking this stream, as with most hill streams in the early days. (<u>Session Acts</u> 1844-5) First settlers, John Crisp, Robert Graham, Thomas English and Mr. Crump, located on Sac R. 2 m. W of Stockton, on Nov. 17, 1832. Created Feb. 14, 1845 from parts of Dade and St. Clair. Seat of justice located at Stockton in 1846. For Cedar County history see:

Early Days in Cedar County, F.M. Williams (K.C. 1908) 48 p.

History of Hickory, Polk, Cedar, Dade and Benton Counties, (Chicago, 1889) 967 p. Historical Sketches of Cedar County, Mo., Clayton Abbott (Stockton, 1967) 276 p. Missouri History in Cedar County, Clayton Abbott (Greenfield, 1971) 600 p.

C, I, 549, 550, 551

Cedar Creek (Cedar)

م' اس

Cedar Creek was so called by first settlers for the trees.

Cedar Creek (Henry) Tributary of Grand River in S Leesville T. Named for flora. There are more than a dozen Cedar Creeks in Missouri. HHSC, 471 Cedar Grove Church (Benton) A Baptist church 6 m. SW of Warsaw, organized in 1868 and named for the Cedar grove. HC, 518 Cedar Hall School (Cedar) Named for its location. Cedar Mill (Cedar) Built on Cedar Creek by John G. Williams who came from Cole County in 1837. WC, 14 Cedar Springs School (2) (Cedar) From town. Cedar Springs (Cedar) (later Balm) Established about 1880 and named for county. Cedar Township (Cedar) Laid out in 1845 and named for the county (Mo. 16), p. 390. Reorganized May 25, 1855, Feb. 6, 1880. HC, 390-5 Cedar -- Perhaps the most common descriptive modifier in Missouri place names with about 200 schools, towns, creeks, townships, etc. running from Cedar Bay, Branch, Bluff, Creek, Falls, Fork, Grove, Hill, Mill, Ridge, Springs, Valley, -ville. Centennial School (St. Clair) See Howell

Center School (2) (St. Clair) Named for its location SSR Center Township (St. Clair) In center of St. Clair, organized about 1890 and named for its location. Center Township (Hickory) In center of Hickory, one of the original townships created in March, 1845. Named for location. GHH, 230 Center Township (Vernon) Organized in 1855 and named for its location. HVH, 5.3 Centerview School (Benton) Center of White T. Named for location. SSR Centerville (Cedar) Trading point 18 m. NW of Stockton at very early time. Destroyed during Civil War and never rebuilt. Laid out in 1857 by Joshua Howell. ADH Chalk Level (St. Clair) Village started in 1866 in N Center T. Legend says it was so called because the people were reputedly "pretty level headed" and they could "chalk" it down. More likely so called because of white chalky soil. Another doubtful story of origins related to a carpenter who had a spiritlevel and he spent much time chalking and leveling everything he built. Locals started talking of the place as Chalk Level. HHSC, 1023, HAH

L

ł

(

Chalk Level School (St. Clair) From the town. SSR Chalk Level Township (St. Clair) In NC St. Clair organized Nov. 4, 1869 and named for the town. HHSC Chapman (Benton) P. O. 1887-1893 72 m. E of Warsaw and named for the man who gave the land for the townsite. POG, 249 Charlotte Township (Bates) In WC Cates. AHB, 273 Charlow Branch (Vernon) (also Shiloh Branch) Tributary of the Little Osage in Richland T. This form of the Biblical "Shiloh" is probably the earliest given the stream by the earliest settler who was part Indian and lived on its banks. VH, II, 659 Cherry Creek (Cedar) Flows into Horse Creek and named for the cherry trees which line its banks. JL, GWB Cherry Dale School (Benton) In N Lindsey T. named for its location amid many wild cherry trees. SSR Cherry Grove School (Bates) For flora. SSR

42

ſ

Cherry Valley School (Cedar) For location. SSR Chicago, Rock Island and Pacific R.R. (Benton) Through Ionia and Brandon. Chartered by Illinois Leq. in 1847, amended, 1851. Childers (Hickory) P.C. 1886-1910 in NE Jordan T. near Benton-Hickory line. First called Roney for George Roney, postmaster. Name changed to Childers in 1900. Now extinct. WW, 401 Childers Creek (Cedar) Childers Creek named for pioneers of that name who lived along it. AMW, FMD Chloe Post Office (St. Clair) NW Butler T. named for Miss Chloe Phillips (1892- ) daughter of Dr. Phillips whose store housed the post office. TGB Chorette's Mill (Bates) On the Marais des Cygnes 2 m. from Harmony Mission in 1833 and named for John B. Chorette, a Frenchman. AHB, 284 Chouteau's Store (Bates) This was a settlement on the Marmaton R. at the mouth of Big Drywood Creek near where the town of Deerfield now is. Named for Pierre or Auguste Chouteau.

Clair Springs (Cedar) Just south of the county line near where Cedar Springs now is. Perhaps named for its closeness to St. Clair county. Clark Creek (Benton) Rises in NW White T. and flows into Tebo Creek. Named for family who owned land along it. FMB Clark Sulphur Springs (Benton) See Black Sulphur Springs. Claud (Cedar) Charles E. Eliston put up the store and had the trading point named Claud for his nephew. 7 m. NE of Caplinger Mills and 9 m. W of Humansville. JSB, JAJ Clay Hill School (Bates) For soil. SSR Clay Post Office (St. Clair) НG Clayton Station (Vernon) (later Eve) Town 2 m. NW corner of Coal T. laid out after completion of M.K. & T. R.R. in honor of Powell Clayton of Kansas and Arkansas (Governor, Arkansas, 1868). HVH, 565 Clear Creek (Vernon, St. Clair) Speedwell T. in St. Clair and into Grand R., earlier called Peshaw or Beshaw Creek. Named for quality. CZP, II, n. 385

44

ł

I

Clear Creek (Benton) Rises in SW White T. flows S into Tebo Creek and named for its clear water and gravel bed. CGM, 23 Clear Creek (Cedar) Named for its water. JSB, JAJ Clear Creek Church (Benton) Baptist church on Clear Creek. LW, 129, 130 Clear Creek Township (Vernon) In EC Vernon organized about 1866 and named for the stream. HVH, 453 Clear Spring (Cedar) (later Lebeck) Named for Clear Creek JAJ, JSB Clear -- Rivals "Cedar" as common component in Missouri place names. Clear Creek, Water, Springs, View, Branch, Fork, etc. Cleveland School (Henry) For President G. Cleveland. SSR Climax School (St. Clair) Ideal name? SSR Cline Hill School (Cedar) A local family name. SSR

Clinton (Henry) County seat laid out by Anderson Young, Daniel M. Boone and Daniel McDowell in 1836. Land was entered Dec. 12, 1837. Named in honor of Dewitt Clinton, (1769-1828) governor of N.Y. and prime mover in constructing the Erie Canal. The town was incorporated in 1865. By 1874 it was on its way and becoming a commercial center, being at the junction of the M.K. & T. R.R. with the K.C. M. & M. R.R. It lies on the north border of Grand River on the border of a high rolling prairie. Aug. 26, 1870 the Tebo and Neosho R.R. reached the town ... prosperity. HH, 105; CGM, 231-2; C, II, 31-2 Clinton Academy (Henry) Founded in 1879 by Prof. W. H. Stehl in Clinton and named for the town. Extinct about 1891. HHSC, 337 Clinton School (Henry) From town. SSR Clinton Township (Henry) S Henry, originally part of Grand River T. and Springfield T. In 1860 it was all in Grand River T. Organized in 1872-3 and named for town. Clintonville (Cedar) Laid out in 1857 by G. B. Adcock and named for the neighboring town of Clinton. CGM Clintonville School (Cedar) From the town. SSR

Cloverdale (Benton) Town in central White T. P.O. in 1867-8. A favorite place name where there is clover; it is found in nine other states. CGM, 23 Clover Dale School (Vernon) For flora. SSR Coal (Henry) SE of Clinton on the R.F.D. from Clinton to Alberta. Sec. 19 T41 N R 24 on Hwy 7, named for the mineral. See Coale. Coal Bank B: anch (Vernon) Tributary of Moore's Branch in Coal T. named for coal along its banks. WJM Coal Branch (Henry) Tributary of Deepwater Creek in SE Osage T. named for mineral. HHSC, 467, 468 Coal Creek (Vernon) Tributary of Clear Creek named for the coal mines in this section. DLF Coal Hill (Cedar) W of Cedar Springs 3 m. R27W church, school and 4-H Club. Coal School (Henry) Transferred from the town. SSR

Coal Township (Vernon) In NW Vernon organized after 1856 and named for the mineral. HVH, 582

Coale (Henry) (earlier Coale's Store, then Galbreath, then Coalesburg) Replaced Coalesburg in 1893 to avoid confusing the mail with Clarksburg. More recently the "e" has been dropped. HH, 123

Cobb (St. Clair) (earlier Ritchie Mill, then Howard's Mill) Given Ly Bob Evans for a large pile of corn cobs left where he had been feeding stock all winter. BHB

Cogswell's Mill (Vernon)

On S side of Marmaton near the Deerfield T. line and named for Mr. J. C. Cogswell who came to Vernon in 1853 from Jackson Co., d. Nov. 26, 1872. HVH, 893

1.

P. O. since 1853 in central part of Williams T. on Cole Camp Creek, laid out as a town in 1857. Named like Cole County for Capt. Stephen Cole, a famous Indian fighter, who had camped on the creek. Cole was born in Virginia and came to Mo. in 1807 and settled first on Loutre Island in present Montgomery Co. Settled near Boonville and was later wounded in the Salt River Indian skirmish. Cole's Fort is near Boonville. He served in the Mo. Territorial Leg. after the War of 1812 and was finally killed by Indians in F5-2

Cole Camp (Benton)

on the Rio Grande opposite El Paso. Big, strong, illiterate frontiersman. Unionist center in the Civil War and called "the cradle of most of liberty in Missouri" by Maj. Small. HHM, I, 182; W&M, I, 38e

Cole Camp Creek (Benton)

Rises in S Williams T. and flows S into the Osage R. Pike called this the Francis River. The stream has also been called Vermilion and Coal Camp. Vermilion for the red earth produced by burning the shale overburden in coal fields. Either variant spelling of coal or after Stephen Cole as above. (See Cole Camp) CZP, I1, 377; MHR, X, 209

Cole School (St. Clair)

In Roscoe T. named for a man who owned a farm where the school was built, later renamed River View School for its new location. SSR

Cole Township (Benton)

One of four original townships organized Feb. 1835 and then included all of Cole and Union and E side of Fristow T. and NE corner of Hickory Co. RLR

Colesburg (Henry) (also Coale)

Settled in 1859 and called Cole's Store. 1867-30 -Galbreath; 1880 - Colesburg. HHSC, 477, 478

Coleville (Bates)

Town in Deer Creek T. laid out April 29, 1859 by Silas Gilmore and Samuel Cole, for whom it was narasi. HCB, 823

```
Coleville School (Bates)
     For the town.
     SSR
College (Hickory)
     Settlement 2 m. N of Cross Timbers on the road to
     Warsaw.
     CM
Collen's Ford (Vernon) (earlier Rapids de Kaw)
     Adopted in honor of Peter Collen, a Frenchman who
     was the first white settler in Blue Mound T. in
     1836 or 7 on S Bank of the Osage. Also called
     Colley Ford.
     HVH, 511; CZP
Collins (St. Clair)
     Town in central Collins T. laid out in 1885 on
     land granted by George Nettleton and William
     Robinson. Named for the township.
     SCP, 53
Collins Mill (Henry)
     In SE Henry erected in 1835 by William Collins
     for whom it was named.
     HHSC, 901
Collins School (Cedar)
     From the town.
     SSR
Collins School (Henry)
     For O. B. Collins, a local figure.
     SSR
Collins School (St. Clair)
     For town.
     SSR
```

Collins Township (St. Clair) In SE St. Clair organized in 1872 and named in honor of Judge William Collins (1856- ) judge of county court. HHSC, 1050 Coloma (Henry) Town in Big Creek T. laid out Oct. 30, 1855 on land granted by Alfred Kemsey, Nathan D. Lane and Gideon Dunham, trustees of the Concord School District. Probably named after towns in California, Louisiana, Kansas, Michigan, Wisconsin of the same name but who knows which? Columbia Hall School (Henry) From lodge or hall. SSR Comer School (Henry) For R. E. Comer, a local figure. SSR Como (Henry) (later Grange Hall, then Piper) Earliest name for town in central Walker T. started about 1880 and named for Lee Covey who had a store there and Will Moberly (Co-Mo). Concord School (Bates) Ideal name. Perhaps the most common American name for schools and churches. SSE Concord School (Benton) In Fristoe 7. SSR Concord School (Cedar) SSR

51

6

6

1

•

Concord School (Hickory) In E Wableau T. SSR Concord School (St. Clair) SSR Conley Branch (Benton) In E Fristoe T., running NE into Turkey Creek, a family name. Connely's Springs (Vernon) (later Fair Haven Springs) Earliest name of a town on the W line of Bacon T. named for J. W. Connely who came from Cole County to Vernon County in 1881 and laid out the town July 23, 1885. HVH, 721 Consville (Henry) Town in Osage T. laid out in 1869 by Capt. J. L. ), a native of N. Y. who came Consollis (1835to Henry in 1857. Town is now part of Brownington. HHSC, 463, 746 Cook's Mill (Cedar) 1 m. below the mouth of Horse Creek on a branch 200 yards away from Cedar Creek, named for its builder and owner, Mr. Cook. FK, GWB Cook's Mill (Henry) Pre-Civil War grist mill on Grand R. named for its builder, Jacob Cook. HCP Coon Creek (St. Clair) For animal or for Jacob Coonce, the first permanent white settler. JΜ

Coon Creek (Bates) Tributary of Elk Fork River in SE Grand River T. named for raccoons found along this creek by the early settlers. BM Coon Creek Baptist Church (St. Clair) On Allen's Prairie in Collins T. organized in 1842 and named for its location on Coon Creek. Moved to Collins about 1885. HHSC, 1052 Coon Creek Settlement (St. Clair) Settlement on Coon Creek made in 1838 in W St. Clair and named for creek. One of the first settlements in St. Clair County. Originally called Coonce Creek for Jacob Coonce, the first permanent white settler in the county. RPJ; JM Cooney Creek (Benton) In SE Cole T., running SE into the Osage River. Cooper College (Vernon) Organized in 1892 by a number of citizens of Moundville and named for Mr. W. H. Cooper, one of the foremost citizens of the town. VH, II, 644 Cooper County (Benton) When Missouri was first divided into counties, Benton County, north of the Osage, was part of Cooper County. ΜМ Cooper Creek (Henry) Tributary of Deepwater Creek in the central part of Fairview T. Named for an early settler. HHSC, 467

53

E 1

Cooper School (Benton) In central Tom T., a family name. JRB Copeland Post Office (St. Clair) In N Monegaw T. named for Jim Copeland who ran the store after settling here from Virginia shortly after the Civil War. RPJ Copperas Springs (St. Clair) In Monegaw T. south of present site of Johnson City named for the sulphate of iron in the water. AΗ Corbin Post Office (St. Clair) In N part of Polk T. established by Jim Corbin for whom it was named. JC Cornersville (Hickory) A P.O. from 1867-68, 1886-96 4 m. E of Weaubleau. The P.O. was kept in the home of John Gentry and mail was supplied twice a week by horseback to Wheatland. Also Cornersville's in Maryland, Mississippi and Tennessee. 15 m. SW of Hermitage PG Cornett School (Henry) For J. B. Cornett, a local leader. SSR Corn Hill School (Benton) For the corn grown in this N part of Tom T. SSR Cornland (Bates) On the Marais des Cygnes at the iron bridge on

the road to Rich Hill in New Home T., named for the rich corn land. AHB, 279 Cornland School (Bates) From town. SSR Cottey College (Vernon) In Nevada and named for the Misses Cottey of Knox County, Mo., who gave the buildings. Founded by Mrs. Virginia Alice Cottey Stockard and presented by her to P.E.O. Sisterhood. HVH Cottonwood Branch (Bates) Tributary of the Marais des Cygnes in SE New Home T. Named for the trees. WRM Cottonwood Branch (Henry) Tributary of Honey Creek rising in central Shawnee T. named for the trees. JSB Cottonwood Branch (Vernon) (originally Gut Creek) Renamed for offensiveness of the name Gut Creek. DF County Line School (Henry) In Osage T., named for location on St. Clair -Henry line. SSR Courtney (Bates) Prentice Courtney tried to establish this town in W Boone T. in 1890; he failed.

55

Ŀ

ł

Cove City (Bates) Town in NW Mingo T., of great importance in the 1870's now extinct. Named for the creek. AHB, 262 Cove Creek (Henry) Tributary of Grand River in Henry. Rises in E Mingo T. in Bates Co. Named for early settler. BM Cove Creek Baptist Church (Bates) Organized March 21, 1871, located in Mingo T. Crackerbox (Cedar) Name of a tiny store opened about 1910 and run about 10 years, so called by locals for its size. GH Crane Creek (Hickory) Flows into Pomme de Terre just below Hermitage. Named for Taylor Crane, a pioneer farmer. Many Cranes used to be found here. JOT Crawfish Hollow (Benton) In NE Linsey T., flowing SW into Little Tebo Creek. Named for the crayfish that abound in the creek. Crawford School (Bates) Named for Col. Crawford, a local figure. SSR Crawley School (Vernon) For Henry Crawley, a local figure. SSR Cream Ridge School (Hickory) 3½ m. E of Pittsburgh. Named for the colored rock

strata on the ridge. EIM Crescent Hill (Bates) (earlier Union Town) Called Crescent Hill in 1862 for the round hill on which it stands. The Mo. Pac. R.R. bypassed it, and it is now extinct. AHB, 263 Crescent Hill Lake (Bates) In NE Deer Creek T. named for the town. Crescent Hill School (Bates) For the town. SSR Crest (Benton) Town in E Williams T. and a station on the Chicago, Rock Island and Pacific R.R. The name is descriptive of the high point of land on which the town stands. RM, 226 Crews School (Henry) For a local figure. SSR Crook's Springs (St. Clair) Resort established in Roscoe T. in 1929 by Mr. Lee Crook (1869- ) for whom it was named. Crook came to St. Clair in 1876. Cross Lane School (Hickory) In Montgomery T. named for its location at cross roads. EIM

Cross Roads (St. Clair) (later Damascus) A store in Butler T. started about 1890 and named for its location. Later the post office was established and a new name was needed -- chose Damascus. BW Cross Roads School (St. Clair) See Fraley. SSR Cross Timbers (Hickory) (originally Garden City) P.O. since 1867-8 in the WC part of Cross Timbers T. on Stark's Creek platted Feb. 24, 1871 by Ezekiel Kirby. The term "cross timbers" used for a belt of forest land in prairie. Cited in DAE in 1820 and in Washington Irving's Tour of the Prairies in 1835. MHR, XI, 173 Cross Timbers Township (Hickory) In NC part of Hickory formed by court in 1873 and named for its chief settlement. Carved out of Stark T., reduced in 1881 to W boundary on the river and further cut by creation of Jordan T. GHH, 230 Crow and Crutchfield (St. Clair) (later Osceola) Store at an Osage River crossing erected in 1836 and named for Phillip Crow and Richard P. Crutchfield. Later renamed Osceola upon erection of other buildings. HHSC, 982 Crow Island (St. Clair) In the Osage River below Osceola. Named for

Phillip Crow who built the first home in Osceola. SCD, 12/24/14 Crow's Mill (Cedar) Built on Cedar Creek in 1840's or 50's and named for the owner. Also called Owen's Mill. HC, 357 Culver (Bates) Town in SE Shawnee T. established about 1894 and named for A. H. Culver, a merchant who came to Bates from Illinois in 1878. BCD, 5/18/16 Cumpton School (Bates) Named for Mr. J. M. Cumpton, a local figure. SSR Curtis School (Henry) For Capt. Curtis, a local figure. SSR Dallas Township (St. Clair) SE county organized in 1872 and probably named for C. M. Dallas (1792-1864), vice president in 1844. RPJ Damascus Post Office (St. Clair) Replaced Cross Roads when that place got a post office, named for the old capital of Syria. 1 Kings 19:15 Dana (Bates) (earlier West Point) A post office occupying the town site of West Point established in 1886. OSHB, 63 Dan Waldo Bend (St. Clair) Town on Sac River in Roscoe 1. named to the fact

who came to this county with the first settlers. HHSC, 832 Davison Bend (St. Clair) On the Osage R. in Jackson T. named for a man who settled in the bend of the river. HHSC, 1039 Davis School (Benton) A school in SE Union T. named for the original site. JRB Davis Township (Henry) In SW Henry, organized in 1873 and named for William Davis (1814- ) a native of Kentucky who came to Henry from Pike in 1856. HHSC, 457, 734 Deadwood Branch (Vernon and Barton) (later Drywood Branch) Empties into the Marmaton in Vernon and given name by pioneers for the ridges along its course covered with dead timber. HVH, 154 Decherd (St. Clair) (earlier Vista; later Vista) Given for Mr. Hugh Decherd, postmaster at Osceola. Decherd was from Texas, moved to St. Clair in 1874 and was sheriff (1896-1900). Mr. Dawson was furious at the name change so in 1891 he changed it back to Vista. HD Dederick (Vernon) (also spelled Dedrick; earlier Good (200) For P. K. Dedrick of Albany County, N.Y. who granted land Feb. 24, 1903 when the Eldorado

Dranch of the M.K. & T. R.R. was built. VPB, 4,7

60



| a Pankar un Panar - Constantino - Constantin | 19月1日,19月1日,19月1日,19月1日,19月1日,19月1日,19月1日,19月1日,19月1日。<br>19月1日——————————————————————————————————— | a (), 2,2,2, <sup>4</sup> ™ • 12 ( <sup>1</sup> |
|--|--|---|
| · .  |  |   |

13

ī



Dederick School (Vernon)
 For the town.
 SSR
Deep Creek (Benton)
 See Little Tebo Creek.
Deep Slough Branch (Bates)
 Tributary of the Marais des Cygnes in NW New Home
 T. named by the settlers for the depth of the
 stream.

```
Deepwater School (Henry)
     For the town.
     SSR
Deepwater Township (Bates)
     AHB, 271
Deepwater Township (Henry)
     In SW Henry organized in 1840 and named for the
     stream. The stream was the principle attraction
     to settlers of the early 1840's, and the settle-
     ments along its banks were some of the earliest
     in Henry County.
    HH, 100
Deer Creek (Lates)
     Tributary of Grand River in the North part of
     Bates, named by settlers for the deer in the
     section.
    HCB, 760
Deer Creek (Cedar)
    Tributary of Silver Creek and named by pioneers
     for the abundance of deer.
    TGR; THBD
Deer Creek (Henry)
    Tributary of Grand River rising in Deer Creek T.
    and named for the popularity of deer hunting
    along its heavily wooded banks.
    HHSC, 379
Deer Creek (Hickory and Benton)
    Rises in N Hickory and flows into Osage R. Named
     for fauna.
    EHP
```

1

Deer Creek -- Of the 10 "Deer Creeks" in Missouri, 6 flow through Osage River counties. Besides the ones listed in Bates, Cedar, Henry, Hickory-Benton listed above, others are in Polk and Osage counties, downstream a bit. Also "Deer Creeks" in Clinton, Knox, MacDonald and Monroe counties. Indication that deer were as important to the early white settlers in the Osage Valley as they had been to the Osage Indians.

Deer Creek School (Henry) From the stream. SSR

Deer Creek Township (Henry)

In E Henry, organized in 1873 and originally part of Tebo and Springfield townships. Named for the stream.

НS

Deerfield (Vernon)

Town in N Deerfield T., laid out Dec. 19, 1871 by David Redifield and named for the township. HVH, 522

Deerfield School (Vernon)

For the town. SSR

Deerfield Township (Vernon)

In NW county between the two Drywoods, organized in 1855 and named by the soldiers of Ft. Scott who hunted the great herds of deer on the range in this section. HVH, 516 Dell (Benton) A town in N Fristoe T., 6 m. S of Warsaw named originally "Dell Delight" and had a P.O. by that name from 1876 to 1895. Name shortened to Dell in 1895 and discontinued in 1910. GHB, 512 Dell School (Vernon) For the situation or landscape. SSR Delmar Post Office (Henry) In NW Davis T. established in the store of T. A. Law and James Law and named by postal authorities. Perhaps for one of the seven Delmars in other states or for Delmar Avenue in St. Louis. TAL Diamond Grove School (Vernon) For the flora. Diamond Mill (Bates) Erected in 1869 to N Butler by D. S. Fairchild and named by him; probably an emblematic name. HCB, 860 Diamond Point School (Henry) Emblematic name. SSR Diehr School (Vernon) Named for Mr. Alva Diehr, a local figure. SSR Dillon School (Bates) For Mr. M. L. Dillon, a local figure. SSR

11

Dillon Creek (Henry) Tributary of Grand R. in Bethlehem T. named for an early settler. HHSC, 481 Dillon School (Benton) In NW Benton, NW part of Cole T.; a family name. JRB Dillon School (St. Clair) For John Dillon, a local figure. SSR Ditler Branch (Benton) In N Lindsey T., a branch of Clear Creek, probably a family name. Ditto Post Office (St. Clair) (earlier Spring City) Adopted about 1886 when the name Spring City was rejected by postal authorities. The name Ditto was selected, meaning "the same" (as Spring City). WTB Dixie School (Bates) In East Boone T. built about 1870 on land given by Mrs. J. B. Masterson. She wanted it called Dixie for her southern sympathies. SSR Dixon's Mill (Henry) Erected on Honey Creek in 1838, owned by John Dixon for whom it was named. WHD; HHSC, 101 Dixon's Store (Cedar) (also Red Hill) Named for the owner, established about 1900.

1

11

Dodson Mounds (Vernon)

A natural mound located in NW Walker T. and named for Dr. J. N. B. Dodson who came from Camden County in 1855, d. March 17, 1893.

Dollie (St. Clair)

Where Monegaw flows into Osage, doubtless means Dottie. Mentioned in Coues Expedition of Pike n. 385.

CZP, n. 385

Donia Post Office (St. Clair)

In west part of Speedwell T. named for Caledonia Bunnell Dade (1857- ) whose husband owned the land where the office was established in Mr. Markham's store. Mrs. Dade came to St. Clair from Randolph in 1871. TED

Dooly Bend School (Hickory)

SW of Hermitage. A family name and also located in the bend of a creek. James Dooley entered land here in 1852 and the school name was a corruption of his name. GHH, 223

Dottie Post Office (St. Clair)

In Osage T. W of Monegaw Springs, named by Mr. Huston, postmaster at Roscoe, for his daughter. Later moved to Monegaw City. JSP

Double Branch (Bates)

Tributary of the Marcus Des Cygnes in E Lone Oce T. named for two branches that come together in Lone Oak T. HCB, 760

Double Branch Church (Bates) Named for stream. Double Branch School (Bates) For the stream. SSR Double Lake (Bates) In E New Home T., named for two small lakes joined together by a small body of water. ΒM Douglas School (Bates) For Stephen A. Douglas. SSR Dover Township (Vernon) In SW Vernon, organized after Aug. 6, 1872. Origin uncertain. Either for one of the 24 Dovers in the U.S. or family name, or possibly, Dover, England. HVH, 842 Downing School (Vernon) For Mr. William Downing, a local figure. SSR Doyal Township (St. Clair) In SE St. Clair, organized in 1872 and named for H. L. M. Doyal. RFJ Doyelston Post Office (St. Clair) On the Bolivar road, 7 m. S of Osceola established in 1870 with H. L. M. Doyal as postmaster. The spelling changed to more usual form of the name. HHSC, 1053

67

L

L

l

Drexel (Cass and Bates) (earlier Stuart City) Adopted in 1891 for Anthony J. Drexel, Philadelphia capitalist and surveyor. CCL, 3/2/16

Drywood Branch (Vernon and Barton) (see Deadwood Branch) CZP, II, n. 386

Dry -- This is a very popular place name in Missouri with perhaps 200 dry bayous, branches, creeks, forks, hollows, lakes, ridges, springs and valleys. But most of these are found in Eastern Missouri, the wettest part of the state. In the seven SW Missouri counties under study here, only Drywood Branch has "dry" in the title. These are the most often drought stricken of Missouri counties and the descriptive title dry probably fits more locations here than other areas of the state.

Duck Creek (Benton)

N. Lindsey T., an eastern branch of Clear Creek. Named for the wild habitat for ducks. GHB, 456

Duck Creek (Benton)

In White T. Barker's Creek flows into it. GHB, 456

Dumpling Creek (Henry)

Tributary of Grand River in E Bethlehem T. said to be named for its rapid flow, giving the word "dumpling" a new meaning. TWO

Duncan Creek (Vernon)

A tributary of Little Osage R. in W Henry T. and named for Peter Duncan who settled on the east

side of the creek in 1839. He was wounded in the Civil War and shortly died. HVH, 410 Dunham School (Henry) For A. J. Dunham, local figure. SSR Dunkard School (St. Clair) For a group of local inhabitants. SSR Dunnagan's Grove (Vernon) In SE Dover T. and named for Samuel Dunnegan who settled near the Barton County line in 1844. He died in 1867. VH, II, 552 Dunnegan's Mill (Cedar) Francis Dunnegan, an uncle of T. H. D. Dunnegan of Bolivar, a pioneer, settled near Sac River in 1856 and built a mill just above the bridge of U.S. Hwy 54. It was used till about 1880. THBD Duren Creek (Benton) Rises in NE Lindsey T. and runs E into Cole T. to join Cole Camp Creek. For Mannen Duren who settled near its mouth Feb. 1831 and was Lindsey's T. first election judge. LHB, 16 Durham Hollow (Benton) In N Fristoe T., running E into Turkey Creek near its mouth. Probably named for the Durham cattle. (Duroc, below)

69

C

ł

Durham School (Vernon) For William Durham, a local figure. SSR Durnell Chapel (Hickory) A Baptist church E of Weableau named for the numerous Durnell family in the neighborhood. JPD East Boone Township (Bates) In N Bates, named for Daniel Boone and its location. AHB, 263 East Fairview School (Vernon) For location. East Fork (Cedar) (also Little Sac) Used in the early days to designate East fork of Sac River. JSB East Fork of Burnett's Creek (Bates) E tributary of Burnett's Creek. BM East Fork of Tebo Creek (Henry and Benton) Tributary of Tebo Creek for which it is named. Rises in Johnson County. HHSC, 374 East Liberty M.E. Church (Vernon) In Henry T. organized in 1884. Ideal name for a location. HVH, 413 East Otter Creek (Henry) Tributary of Otter Creek for which it was named. SC

1

```
East School (Henry)
     For local figure.
East Washington School (Vernon)
     A name of direction and location.
     SSR
Eaton (Cedar)
     20 m. NW of Stockton. Destroyed in Civil War and
     not rebuilt.
     CGM
Ebb Post Office (St. Clair)
     In SW Roscoe T. named for Ebenezer Vaughn, son of
     Rev. Vaughn who lived in the neighborhood.
    MS
Edgewood (Henry) (later Tightwad)
     Earliest name of town in Leesville T. given for its
     location on the edge of the timber. Later renamed
    Tightwad.
Edgewood School (Bates)
     For its situation or landscape.
     SSR
Edgewood School (Henry)
     For situation or landscape.
     SSR
Edmonson (Benton)
    A P.O. 1887-1915 in N Cole T. A family name.
    MHR, 10: 197-213
Edmonson School (Benton)
    Above
     SSR
```

71

4

•.

L

Edsall (Cedar) 3½ m. SW of Filley and 6½ m. NW of Stockton. After 1838 John Edsall operated a store there. WW, 355; CA, 170 Edwards (Benton) A P.O. since 1886 on the W branch of Deer Creek, 6 m. SW of Knobby, named for an early settler who owned land in the vicinity. MHR 10:210 Edwards School (Bates) For Mr. D. C. Edwards, a local figure. SSR Edwards School (Benton) In SC Union T. named from the village. SSR Eldorado School (Bates) In Homer T., an ideal name, also known as Hot Water School, a nickname earned when men came to move the school and were met by angry women who threatened to throw hot water on them. The school was not moved. SSR El Dorado School (Cedar) For the town or township. SSR El Dorado Springs (Cedar) Laid out July 20, 1881 by Natt and Payton Cruse who ran the first business, and so called from Spanish, "The Golden," by way of one of the 14 other El Dorado's in the U.S. A noted health resort. MHR 10: 273

72

```
Elk Creek (Benton)
     See Flat Creek.
Elk Fork (Bates)
     Tributary of Grand River in NE Bates named for a
     watering place for elk in this section in early
     days and for crookedness of the stream.
Elk Fork Post Office (Bates)
     In home of William Crawford near Llk Fork Creek,
     1861-3.
     BRC
Elkhart (Bates)
     Town in central Elkhart T. founded after 1872 and
     named for the T.
     LSHB, 63
Elkhart Township (Bates)
     In NW Bates, named for Elkhart, Indiana, organized
     about 1868.
     CCB, III, 263
Elkton (Hickory)
     P.O. since 1867-8, 86 in central part of Tyler T.
     first settled by Dr. Blue and named from animal.
     2\frac{1}{2} m. SW of Elkton is the site of one of the two
     Butterfield Stage stops in Hickory County. The
     State Historial Marker in town is not the spot.
     The Yoast Place is gone, but the place is marked
     by two pear trees, an old cellar and a few rocks.
     MHR 11: 173
Elkton School (Hickory)
     Central Tyler T. named from the village.
     SSR
```

73

4

Ellis (Vernon) (formerly Prewitt) Renamed from Prewitt to Ellis because the M.K. & T. R.R. demanded a shorter name. Named either for a company employee or for first passenger to alight. Ellis Branch (Vernon) Tributary of Little Osage R. in E Henry T. and named for Mr. R. T. Ellis who came to Vernon in 1866. HVH, 417 Elliston School (Cedar) Family name. SSR Elm Branch (Henry) Tributary of Grand River in Davis T. named for the large elms that grew along the edge of the stream. HHSC Elm Branch School (Henry) For the stream. SSR Elm Grove School (St. Clair) For flora. SSR Elswick School (Bates) For Oliver Elswick, a local figure. SSR English Settlement (St. Clair) On the Big Monegaw in the S part of Appleton T. settled about 1839 and so named to distinguish it from the Indian settlements. HHSC, 1002

74

N

Enoch Post Office (Vernon) In Richland T. and named after Enoch S. Weyland who came from Ohio to Vernon in 1838. VH, II, 760 Enterprise School (2) (Bates) Ideal name. SSR Enterprise School (Henry) See Miller. SSR Eureka School (Vernon) Emblematic name. SSR Eve (Vernon) (earlier Clayton Station) Given in 1886 to avoid confusion with Clayton in St. Louis and was given by Mrs. I. B. Crockett. Feminine Christian name. JBJ Evening Shade School (Benton) In E Fristoe T. named for its location. JRB Excelsior School (Cedar) Ideal name. SSR Fairfield (Benton) P.O. since 1853 on the Pomme de Terre River in F Alexander T., organized Mar. 15, 1869 on the farms of two early settlers. A stock, complimentary, American place name, 25 in the country. One version of this name's origin tells that

1

H

when the Indians and the whites were confronting one another, the whites found themselves at a disadvantage and invited the Indians to come down on the field and fight fair. MHR 10: 197-213

Fairfield School (Benton) School in E Alexander T. named for the village. SSR

Fair Haven School (Vernon) From the town. SSR

Fair Haven Springs (Vernon) (earlier Connely's Springs) Adopted 1895 when settlers decided to make a health resort at the place. VH, I, 523

Fairmount (Henry)

Town in Bear Creek T. laid out on land granted by Jerhome (sic.) McAbee on June 6, 1857, probably descriptive.

РВ-Н

Fairmount School (Bates)

For the situation or landscape. SSR

Fair Oaks (Bates)

Settlement in Hudson T. established in 1920 by Tr. Troy Brown and named for the oak trees there.

Fairplay School (Bates)

ldeal name. SSR

Fairview (Vernon) Town in SW Drywood T., laid out by Mr. Thomas R. Dawes before the Civil War. Locally descriptive name. VH, II, 572 Fairview Church (Bates) In Elkhart T., doubtless descriptive local name. LC Fairview Church (Vernon) In E Moundville T. organized about 1880 and named for its location in open country and for its fair view. SH Fairview School (Bates (3), Benton, Cedar (3), Henry, Hickory, Vernon) Perhaps the most popular stock name for schools in Missouri. SSR Fairview Township (Henry) In SC Henry, organized in 1873, originally part of Springfield T., named for the school. MD Fan School (Bates) In NE Deer Creek T. named for a decoration over the door. Later when the fan was painted red, white and blue, the school's name was changed to Red, White and Blue School. SSR Eardo (Benton) F.O. 1895-1901 probably for William George Farge (1818-81) one of the founders of Wells, Fargo

77

1

Express Co. and mayor of Buffalo, N.Y. 1862-66. Fargo, N.D. was named for him. RIR Fargo School (Benton) In NW part of Tom T. named for the former village. JRB Farmers Institute (Henry) School in Bear Creek T. built before 1873, named for its location in a farmers' section. SSR Feaster Branch (Benton) In NW Cole T., running S into the Osage R. named for eacly landowner. JRB Feaster School (Benton) In SW Cole T. named for the landowner. SSR Feely Junction (Bates) (later Monteith) First name given to a R.R. junction located in NW part of Lone Oak T., established about 1885 and named for the Feely family. ΗA Ferry School (Vernon) For Benjamin E. Ferry, a local figure. SSR Field's Creek (Henry) (earlier Lake Creek) Given by settlers for Mr. Joseph Fields, the first sheriff of Henry County who settled on creek in N part of the T. about 1831 or 1832 but died in 1836. HHSC, 318

1

.

Field's Creek School (Henry) From the stream. SSR Fields' Creek Township (Henry) In central Henry and named for Joseph Fields by Way of the creek. Organized in 1873, originally part of Grand River and Springfield T. HHSC, 90, 435 Fifteen Mile Prairie (Benton) (or 15 Mile Prairie) Just S of Osage River in eastern Benton County running N and S into Hickory County - on the W side of the Pomme de Terre is Twenty-five Mile Prairie. (No other distinguishing feature of the prairies -no particular animals.) The prairies were obstacles and hence named for their length. Filley (Cedar) Named for Chauncey I. Filley, senator from St. Louis. JAJ Fincastle (Cedar) (earlier Arnica) Laid out in 1882 by T. T. Loy and M. Jacobs. Reason for name unknown. HC, 421 Finey (Henry) In SE Osage T., established by J. D. West. Named by West for a child of his brother. RLT Finey School (Henry) For the town. SSR ishing Branch (Bates) Tributary of Elk Fork in SE Shawnee T., named for

4

ł

| its numerous fishing holes.<br>BM  |
|--|
| ng Hollow Branch (Henry)<br>Tributary of Grand River in Davis T., named for the<br>great number of fishing holes.<br>HHSC, 458   |
| Lake (Bates)<br>Tributary of Miami River, in the W part of Lone<br>Oak T., named by early settlers for number of fish<br>then found in the lake.<br>BMW  |
| Creek (Benton, Pettis, Morgan)<br>Rises in NW White T. of Benton, flows N, apparently<br>named Elk Creek on some maps in Benton County.<br>Probably descriptive name, a corruption of the<br>French "plat" for shallow. The river does deserve<br>this name. |
| Rock Creek (Benton)<br>In E Cole T., a W branch of Brushy Creek, probably<br>named for the flat rocks found in the bed.  |
| Rock School (Cedar)<br>For location.<br>SSR  |
| Rock School (Vernon)<br>For minerals and soil.<br>SSR  |
| ng Branch (Benton)<br>In E lindsoy T., a western branch of Little Tebe<br>Creek, named for an early landowner in the vicinity.   |

80

-

ъ

[•

1

•

•

•

Flint Springs School (Hickory) In E Jordan T. named for an early settler and its location near a spring. SSR Flint -- There are about 30 descriptive names in Missoury with flint as a component but none in this area. Perhaps like "dry" flint is too common to be descriptive in southwest Missouri. Flowing Springs School (Cedar) From a stream. SSR Fly Creek (Vernon) In Clear Creek T. and named for the great swarms of flies that once bred near the stream. HVH, 453 Fly Creek School (Vernon) For the stream. SSR Foland's Branch (Vernon) Tributary of the Marmaton R. in NE Washington T., and named for Jacob Foland who came to Vernon from Tenn. in 1857, d. 1898. HVH, 484 Forbes School (Bates) For Mr. S. Y. Forbes, a local leader. SSR Fordney School (Benton) In SW Williams T., a family name. SSR Forest Grove (Cedar) 8¼ m. SE of El Dorado Springs WW, 355

81

E.(

Forest Grove School (Cedar) For its location. SSR Forest Grove School (St. Clair) In Speedwell T., also called Greasy Corner School for the crossroads where clay road becomes very slippery when wet. BZ. Forest Home School (Cedar) From town or township. SSR Forrest Chappel (Hickory) A M.E. Church, five miles E of Pittsburg built in 1887. GHH Fort Carondelet (Vernon) Established by Pierre Chouteau, Sr., under the authority of Spain in 1794-5 and named for Baron Carondelet, Governor General of La. The fort was no longer standing when Pike went through (Aug. 1806) but he refers to it as "the position where Mr. Chouteau formerly had his fort, not a vestige of which was remaining, the spot being marked by the superior growth of vegetation." The location of Fort Carondelet is still disputed. Coues puts it at Halley's Bluff concurring with Holcombe's History. Carl Chapman supported this with archeological evidence in "The Indomitable Osage in Spanish Illinois (Upper Louisiana) 1763-1804." However, Jim Atteberry of Lowry City disputes all these versions, pointing to building remains coinciding with the dimensions of the fort laid

1

out by the Spaniards and reprinted in Houck's <u>Spanish Regime in Missouri</u> a mile east of here. Donald Jackson's edition of Z. Pike's Journals (1966) presents a convincing version of Pike's trupthat puts "Chouteau's Fort" (Carondelet) several miles east of Atteberry's location. One further possibility is that since Chouteau had to build the fort not for his own protection but as part of the bargain he entered with the Spaniards, he did not build a fort or just put up a rude cabin. Pike's elliptical comment may be ironic "the spot being marked by the superior growth of vegetation." CZP, II, 384; CP; JZP; HVH; JA

## Forthview (Benton)

Eı

On the Lake of the Ozarks in N Union T., a descriptive name.

## Fort Lyon (Benton)

P.O. 1868-70, 1876-1902 in W White T., 19 m. NW of Warsaw, named for Gen. Nathaniel Lyon (1818-61) who commanded the Union Forces in Mo. until he was defeated and killed in the Battle of Wilson's Creek, August 10, 1861. Counties are named for him in Kansas, Iowa, Minnesota and Nevada and there is Lyon Park and Lyon School in St. Louis. After the Battle of Cole Camp, June 19, 1861, Lyon chased Governor Jackson's rebel forces through Warsaw south to battles at Carthage and Wilson's Creek.

LHB, 72

## Fort Toothman (Bates)

NW in Charlotte T., a federal fort built in late 1862, housing a colored regiment of 150 to 200 troops. Somewhere near the fort, towards the

Marais des Cygnes River, is the site of the Battle of Toothman. Named for the Toothman farm nearby. OSHB, 187-88 Foster (Bates) (earlier Walnut) Given in honor of Gov. Charles Foster of Ohio (1928 1904), then known as "Calico Charley," who was secretary of the Walnut Land and Coal Company, having just completed his term (1880-4) as Governor of Ohio. AHB, 277 Foster School (Bates) From town or post office. SSR Fowler Chapel (Benton) M.E. Church 1 m. W of Lincoln, named for the main supporter and organizer, Samuel Fowler. GHB, 217 Fowler School (Cedar) Family name. SSR Fox Ridge School (Hickory) See Independence School. SSR Fraction Point School (Benton) In NE Fristoe T., the district is very small, hence the name. JRB Fraley School (St. Clair) In Dallas T., named for a man who owned the land, but the building was later moved to a cross roads site and renamed Crossroads School. SSR

-

Francis River (Benton) See Cole Camp Creek. Francis School (St. Clair) In Appleton Township, named for the wife of the County Superintendent, who helped to get the school for the district. RI Franklin School (Bates, Henry (2), Vernon) For Benjamin Franklin. SSR Frazier School (Vernon) For Joseph A. Frazier, a local figure. SSR Fredonia (Benton) A P.O. 1896-1910 on the Osage River in N Union T. This is very popular American place name found in 17 other states with ideal significance. It was once proposed as a name for the U.S. - Home of Freedom. Fredonia School (Benton) School in NE Fristoe T. named from the town. SSR Freedom Church (Henry) In Bethlehem T. named by a family of early settlers. TWO Freedom School (Benton) School in W Alexander T. SSR Freedom School (Henry) From the church. SSR

85

Freeman School (St. Clair)

In Roscoe T. named for Ansel Freeman who owned the land before the Civil War. When it was rebuilt, the school was called Green Valley School for its situation.

SSR

"Free Nigger Springs" (Benton)

Near Fairfield named for two free Negroes, Lige and Manuel, who settled there between 1833 and 1836. GHB, 465

Freeze Out School (Bates)

In NE Spruce T. named for its desolate location. LC

Fremont (Cedar) (earlier Lancaster, later Stockton)
Given in 1847 for Gen. John C. Fremont and kept
till 1857 when it was changed to Stockton.
HC, 174

Friendship School (Cedar) Ideal name,

SSR

Freund School (Benton)

In E Williams T., a family name. SSR

Frisco R.R. (St. Clair and Henry)

This national R.R. purchased the K.C., Osceola and Southern R.R. running from Kansas City to Springfield. The major commercial artery for the "Golden Valley" region in 1900. In 1901 with purchase of the Memphis R.R., the Frisco controlled all three previously competing lines between Springfield and Kansas City, reduced service and raised rates,

```
making this route profitable for the first time
     since the rails were laid.
     HH, 200-202
Fristoe (Benton)
     Town in SE Fristoe T. with P.O. since 1896, different
     from the early trading post N of Warsaw known as
     Fristoe Town in 1837. Both were named for Judge
     Markham Fristoe, early settler.
     MHR, 10: 197-213
Fristoe School (Benton)
     In SE Fristoe T. named from the town.
     SSR
Fristoe Town (Benton)
     Early trading post N of Warsaw established by
     Judge Markham Fristoe and a rival with Warsaw for
     the county seat in 1837. On the Sedalia road and
    was also known as Old Town to distinguish it from
     the newer Osage or Bledsoe's Landing which was
     called New Town.
    LW, 30
Fristoe Township (Benton)
    Organized June 18, 1845 and named for Judge Mark-
    ham Fristoe, then on county court bench.
    MHR, 10: 197-213
Fry School (Bates)
    For T. J. Fry, a local figure.
    SSR
Fuller (Benton)
    P.O. 1897-9
    PG
```

1

Gaines (Henry) (earlier Gains Farm, also Goughi) Shortening of Gaines Farm adopted in 1886. First named for its location on Ben Gaines' farm. TΡ Galbreath (Henry) (earlier Coale's Store, later Coalesburg, then Coale, also spelled Galbraith) Given in 1861 when J. D. Galbreath occupied the store until 1867. He came from Tennessee in 1861. HHSC, 447 Galinipper Creek (St. Clair) (earlier Light Creek) Given because of profusion of large galinippers (large languid mosquitos) on the stream. RPJ Galmey (Hickory) P.O. 1888-1904 in SW Center T. spelled Calmey on highway map. Trading point, not surveyed as a town. HHi, 56-7 Gardner's Mill (St. Clair) On Weaubleau Creek in Polk T. erected in 1845 by James Gardner who settled from Tennessee in 1842. HHSC, 957 Gardner's Mills Post Office (St. Clair) In Polk T. named for Gardner's Mill. CGM Garland (Henry) (also New Covington and later Harvey) Town in Honey Creek T. laid out about 1890 by the St. L. & S.F. R.R. on Bill Covington's land and named for his son Garland. The station was renamed New Covington in 1894 because another town on the R.R. line in Kansas was called Garland. The town name changed with the station.

HH, 162

88


-

Garland School (Henry) From the town. SSR Garrett's Mill (Benton) A sawing, planning, hub and spoke mill on Grand River, 3½ m. NW of Warsaw, running in 1874 and named for the owner. CGM Gasconade County (Cedar, St. Clair, Hickory, Benton) When Missouri was first subdivided, Gasconade County included a huge area south of the Osage and north of Wayne County. MM George School (Henry) For William George, a local figure. SSR German Center School (St. Clair) In Butler T., named for the large number of Germans in the neighborhood. As a result of the anti-German feeling in WW I, the name was changed to Valley Center School for its situation. SSR Germantown (Henry) (also Noah Post Office) Town in N Deepwater T. started in 1857, platted by Peter Richard Kenrick, archbishop of St. Louis diocese of the Roman Catholic Church and named for the German Catholics who settled there. The post office was called Noah because there was another Germantown in Mo. After the R.R. located 3 m. away, many of the houses and stores were moved to Montrose. HHSC, 407

89

4

```
Gerster (St. Clair)
    Town in central Dallas T., laid out in 1898 on land
     granted by George Gerster (1864- ), S. W. Gerster
             ), and Adam Gerster (1861- ), for whom
     (1854~
     it was named. They came from Hickory in 1896.
     SWG
Gerster School (St. Clair)
     For the town.
     SSR
Gibson (Benton)
     P.O. 1889-1891, named for the first owner of the
     store here.
     JRB
Gill School (Vernon)
     For J. F. Gill, a local figure.
     SSR
Glade Springs School (Vernon)
     From a church.
     SSR
Glendale School (Henry)
     For situation.
     SSR
Glendale School (St. Clair)
     See Sweet.
     SSR
Glendale School (Vernon)
     For situation.
     SSR
Glenrock (Henry)
     A trading point in SF Leesville T. established
```





MICROCOPY RESOLUTION TEST CHART NATIONAL BUREAU OF STANDARDS-1963-A

about 1880 and named for the man who first had a store there. Now extinct. WS Glenwood School (Henry) For situation. SSR Glenwood School (Vernon) For situation. SSR Globe School (Benton) School in NC Union T. named for the school's globe used in studying geography. SSR Goddard Branch (Bates) Tributary of Deepwater Creek rising in Spruce T. and named for Dr. Goddard who practiced in Johnstown before the Civil War. CAL Goddard's Mill (Bates) In Charlotte T. on the Goddard Branch, named for Dr. Goddard (above). Goff's Post Office (Henry) First P.O. in the county established in 1835 in Deer Creek T. and named for William Goff, postmaster. HHSC Golden School (Benton) In NE White T., an ideal name signifying "the way of wisdom is golden." JRB

Good Hope School (Henry) In Bethlehem T., named for the church and also known as Pretty Bob Creek School for its location near the creek. WGY Goodin School (Bates) For a local figure. SSR Goodin School (Bates) In Deer Creek T., a family name of earliest settler. Later changed to Possum Trot School for its location in rough, rugged terrain surrounded by timber. Later renamed Hess for Gotlib (sic) Hess who gave the land. SSR Goodrick (Vernon) (later Dederick) Earliest name of a town in Clear Creek T. named for Isaac Goodrick, owner of the town site. HVH, 458 Goose Creek (Hickory) Settlement on Little Niangua R. in E Hickory County. Goose Lake (Bates) In NC New Home T. named for the geese that used the lake in early days. JNA Gouge-eye (Henry) (also Goughi and Gaines) Given by Mr. Will Wright for P.O. in California or for the frequent fights that took place here. GMM Graceland (Cedar) For the beautiful country; closed with rural

e

delivery soon after it was established about 1900. GH Graham School (St. Clair) For a local figure. SSR Grand Daddy's Branch (Henry) Tributary of Deepwater Creek in central Walker T. named for its flowing through W. A. Gates' farm. Gates was known as Grandaddy to the whole neighborhood. HHSC, 450 Grand Osage Village (Vernon) Early Indian village located E of Horseshoe Lake where Little Osage received a creek from the south and named for the Grand Osage Indians. The village is gone and leaves its trace in the name Old Town Branch. CZP, II, 386 Grand River Tributary of the Osage, rising in Kansas and so named for its being the largest river in that area. It joins the Osage NW of Warsaw. This is an Americanization of the original French name Riviere Grande, the "big river," it is the largest branch of the Osage after the Sac and Niangua. Also known as South Grand River to distinguish it from the larger Grand River in Northern Missouri. Mentioned by Pike. CZP, II, 379 Grand River Township (Bates) In NW Bates, named for the river and organized in April 1870 out of Minto and Spruce T. A4B, 262

93

Grand River Township (Henry) Organized in 1860 in SE Henry and named for the river. Abolished in 1873. HHSC, 159 Grand View School (Bates) (St. Clair) (see Ledbetter) For situation. SSR Grange Hall (Benton) Assembly hall at Palo Pinto where Grange held its meetings. GHB, 512 Grange Hall (Henry) (earlier Como, later Piper) Give: about 1887 for the Grangers who had a lodge there, later renamed Piper when P.O. established; there was already another office named Grange Hall in the state. MAD Grange Hall (Henry) In Walker T. named for the town, changed to Piper School (above). SSR Grant School (Henry) For a local figure. SSR Grapevine P.O. (St. Clair) In Center T. near Ohio P.O. named for Hugh Johnson's large vineyard. So called by the settlers for this landmark. SJH Greasy Corner School (St. Clair) See Forest Grove. SSR

ŀ

Ţ,

e

1

Greasy Nation School (Vernon) (later Phillips School for Jack Phillips) In the NW part of Dover T., a satirical name for the character of the children who attended school. SSR Green Castle School (Bates) In Osage T., probably descriptive. Given by Bates County residents proud of their fertile and beautiful countryside. SSR Greene Springs (Vernon) Springs in NE Badger T. named for Mathew J. Greene, who settled from North Carolina in 1865 in Virgil T., then moved to Badger T. in 1870, from there to California where he died in 1910. HVH, 439 Greene Springs (Vernon) Town laid out by Mathew J. Greene on Sept. 25, 1886 on John C. Shaffer's land and named for the adjoining springs (above). Greene Township (Hickory) In SE Hickory, one of the original five townships created in March, 1845. Probably named, like nearby Greene County and twelve other American counties, for the Revolutionary War hero General Nathaniel Greene (1742-86). Greenfield School (Benton) In NC White T. for location. JRB Green Ridge School (Bates) (Cedar) (Henry) For location. SSR

```
Green Springs School (Vernon)
     From the town.
     SSR
Green Top School (Vernon)
     See Leach.
     SSR
Green Valley School (Bates) (St. Clair) (Vernon)
     For situation.
     SSR
Green View School (Bates)
     For situation.
     SSR
Greenwood School (St. Clair)
     See Shryer.
     SSR
Green -- The region has more than its share of place
     names with "green." Contrast this with "dry."
Griesel Post Office (St. Clair)
     In Washington T., named for John A. Griesel, post-
     master.
     LC
Griggs School (Bates)
     For W. M. Griggs, a local figure.
     SSR
Gum Springs (Cedar)
     For an old Cumberland Presbyterian campground four
     miles W of Stockton. It was family name of local
     landowners.
     JAG; JAJ
Gum Springs School (Cedar)
     SSR
```

96

NÍ.

)

Gut Creek (Vernon) (later Cottonwood Branch) Tributary of the Marmaton in Richland T. so called by Mr. Beard for its peculiar shape. Hackberry Creek (Vernon) Tributary of Drywood Creek in W Deerfield T. named for the hackberries growing along its banks. HVH, 576 Hackler School (Bates) For R. Hackler, a local figure. SSR Haletown Settlement (Vernon) In Center T. named for the Hale Brothers, John Hale who came to Vernon from Tennessee in 1840 and Luke Hale who came in 1841. VH, 545 Halley's Bluff (Vernon) On S bank of Osage River in Blue Mound T. and named for Col. Anselm Halley, who came from Harmony Mission in 1839. CZP, II, 384 Hallico River (Hickory and Benton) See Hogle's Creek. Hall School (Cedar) A family name. SSR Halls Point (Cedar) Now extinct. On Turkey Creek, 6 m. west of Humansville. NMM Hamlet (Cedar) For Charles Hamlet, store owner.

Hamlin's Mound (Vernon)

Natural mound in NW Blue Mound T. named for Collin Hamlin who came here from Ky. in 1857. HVH, 535

98

Handley (Vernon) (earlier Bedford, later Panama) Named for Joe Handley, a coal miner who owned half the land, later renamed because there was another Handley in the state. Shipping station built and named by the M.K. & T. R.R. for J. W. Handley who came to Vernon about 1883, died 1929. NH

Happy Hill School (Bates)

In Pleasant Gap T., named by the boys of the community for its location on a hill and for the shouting Methodists who held meetings there. Also called Sheep Skin School for the sheep that were stolen and skinned near the school in the lawless days after the War.

SSR

Haran (Hickory)

Now known as Weaubleau.

Hardscrabble (Bates) (also Johnstown)

Nickname given for the "hardscrabble" (poor land yielding little with much effort) farmers and miners who drank and got in brawls and would flee across the county line when officers tried to arrest them. OSHB, 195

Hardwood (Vernon)

Settlement on the Vernon-Barton County line on a branch of the Big Dry Wood Creek. NNM Harlan Junction (St. Clair)

In N Doyal T., named for the maiden name of Mrs. E. W. Tracy, whose husband was station agent at Vista.

HHB

Harmony Mission (Bates)

Mission sent to the Osage Indians in 1821 and located on the Marais des Cygnes River about six miles from its junction with the Osage, on land granted by the Indians in Council. The Mission was sent by the United Foreign Missionary Society, representing the Presbyterian and Dutch Reformed Churches. The "family" included 10 men, 15 women, and 16 children enlisted from many Eastern states. They set out from N.Y.C. on March 7, 1821, reached Pittsburgh and started down the Ohio on April 19, reached St. Louis June 5, and arrived in the Osage country and met the Indians August 2. After 15 discouraging years, the Mission was abandoned. The name came not from the socialistic communities patterned after Robert Owen's New Harmony, Indiana, but with reference to the union of different denominations in the establishment of the mission. AHB, 51; HHM, I, 197; HHAI, I, 887; MHR, 9: 102-3, 83-91; 19: 409-18; 20: 3-8-92; VH, I, 173-6

Harmony School (Bates)

For mission.

Harper Post Office (St. Clair)

For Mr. Green Harper, a local figure.

Harris (Vernon)

R.R. station in SW Harrison T. on the K.C.S. R.R.

named for George W. Harris who owned a large farm where the R.R. built a station. CPr Harris Bend (St. Clair) (earlier Cal Waldo Bend) Given when W. J. Harris moved in the bend from Virginia in 1870. Harrison Township (Vernon) SW Vernon, originally (1842) included the entire W 1/2 of Vernon in honor of William Henry Harrison, ex-President, by Judge William Profitt. HVH, 765 Harris School (St. Clair) From the bend (above). SSR Hartley (Cedar) A store established about 1914 in SE Cedar and named for Dick Hartley, the owner. SHa Hartley School (Cedar) Local family name. SSR Hartville School (Hickory) In W Cross Timbers T., a family name. SSR Hartwell (Henry) Station on the K.C. & S. R.R. in Honey Creek T., named for a surveyor of the R.R. HH, 159 Hartwell School (Henry) For the town. SSR

100

í

í

```
Harvard School (St. Clair)
     See Lizard Lick.
     SSR
Harvey (Henry) (also Garland, earlier New Covington)
     Station on the St. L. & S.F. R.R. in NE Honey Creek
     T., given in 1894 for Fred Harvey, owner of the
     Harvey restaurants. Town called Garland.
Harviell (Henry)
     10 m. NW of Clinton, 4 m. SE of Church.
     WW, 399
Harwood (Vernon)
     Town in SE Bacon T., laid out by John T. Birdseye,
     May 27 1882, agent for Charles E. Brown of St.
     Louis, one time owner of the land. Named for a
     St. Louis minister.
     HVH, 722
Harwood School (Vernon)
     For the town.
Hastian (Benton)
     P.O. since 1886 in N Union T., named in honor of a
     local family.
     MHR, 10: 210
Hastian School (Benton)
     School in W Cole T. named for the village.
     JRB
Haw Creek (Morgan and Benton)
     Rises in SW Haw Creek T. in Morgan and flows N and
     enters Benton Co. and reenters Morgan. Named for
     the many black haw trees in the area.
```

Hawkins Branch (Vernon) Tributary of Big Drywood Creek in Moundville T., named for John Hawkins, an early settler. VH, I, 640 Hay Creek (Henry) Tributary of Osage R. in Osage T., named for the tall prairie grass that grows along the edge of the bank. SC Haymaker's Mill (Bates) On the Marais des Cygnes River about 1870 and named for Mr. Haymaker. In 1880 it washed away. AHB, 278 Haynes School (Bates) For Mr. H. O. Haynes, a local figure. SSR Hazel Dell School (Bates) (Cedar) (Vernon) For situation. SSR Hazel Valley School (Hickory) In E Cross Timbers T. EIM Head of Steamboat Navigation at the Osage (Vernon) This location changed depending on the weather, but maps showed it as the junction of the Little Osage and Marais des Cygnes Rivers. For practical purposes, little freight was ever carried above Osceola.

CM, 1861

N

ĽJ

 $\sim$ 

1

•

Heard's Spring (Hickory)

N of where Wheatland now stands. It served as temporary county seat in 1845 and part of 1846, until the permanent selection of Hermitage. Named because it was located on John Heard's farm. GHH, 230-2

Heath's Bend (Benton)

.

ł

On the Osage River, a prairie bottom named for O. G. Heath, landowner. LHB

Heath's Ferry (St. Clair) (earlier Taber's Ferry) Given when Milton Heath took over the ferry. HHSC, 1073

Helton Branch (Benton) In NW Union T., leading W into Turkey Creek, a family name.

Henry County (earlier Rives)

In WC Missouri, organized in 1835 under the name of Rives but changed to Henry for Patrick Henry in 1841. In 1820 part of Lillard County, in 1830 Davis and Blackwater Townships in Lafayette County were organized and included in territory of Henry County. In 1832 Tebo T. was organized including the future Henry and Johnson counties. In May 1834 Springfield T. was organized and together with Tebo included the area used in making Henry County the next year. The law establishing Rives County, named for William C. Rives of Virginia, was approved Dec. 13, 1834. In 1840 Rives became a

Heimsath's Store (Benton) See Lake Creek.

Whig and the name was changed in honor of another famous Virginian, Patrick Henry. HH, 79, 80, 84, 87, 104-5; HHSC, 131-2 Henry Township (Vernon) (earlier Summers T.) First named Summers when reorganized in 1856, renamed in honor of John McHenry of Bates. HVH, 409 Hermitage (Hickory) P.O. since 1867-8, 1886 in central Center T. platted in 1847 and made county seat by a vote of the people March 14, 1847. Bought from Thomas Davis. Commissioners chose the name, after the residence of Andrew Jackson, "Old Hickory," before the site was chosen. The pioneers were mostly Jacksonian Democrats from Tennessee. Later there were strenuous rivalries for removal, but all were defeated. MHR, 11: 173; HHi Herrel School (Bates) For J. L. Herrel, local figure. SSR Hess School (Bates) See Goodin. SSR Hickory Branch (Bates) Tributary of Mormon Fork, named for the trees along its banks. ΒM Hickory Branch (Bates) Tributary of Bone Fork in East Boone T., named by early settlers for the trees on the banks. BMW

.

Hickory County SW Missouri, organized February 14, 1845, the year of President Jackson's death and named in his honor (1767-1845). "Old Hickory" as he was known, died at his home "Hermitage" hence the county seat of Hickory County. Gannett says this name alone or with suffixes is borne by 46 places in the U.S. MHR, 11:172; GCD Hickory Grove Church (Henry) Organized August 16, 1874 by Rev. John A. Murphy in Tebo T., named for its location in a grove of hickory trees. HHSC, 423 Hickory Grove School (Cedar) (Henry) (2) For situation. SSR Hickory Township (Benton and Hickory) NE corner of Hickory County and cut off with Hickory County, Feb. 14, 1845. Named for A. Jackson (above). GHH, 476 High Hill Church (St. Clair) In Butler T. SE of Lowry City, built about 1890 by the Baptists. Named for location. JP High Hill School (St. Clair) For situation. SSR Highland School (Henry) For situation. SSR

```
High Point School (2) (Cedar)
     For situation.
     SSR
Hightower's Branch (Vernon)
     Tributary of Marmaton R. in N Walker T., named for
     Joshua Hightower who came from Camden Co. to Vernon
     in 1854, d. 1898.
     VH, I, 532
Highway School (Vernon)
     See Smith.
     SSR
Hillsdale School (St. Clair)
     For situation or landscape.
     SSR
Hillside School (Bates)
     For situation.
     SSR
Hill's Mill (St. Clair)
     Horse mill erected in 1837 and operated by Wright
     Hill.
     HHSC, 1061
Hink School (Benton)
     In SE Williams T. A family name.
     JRB
Hockman (Benton)
     A P.O. 1886-1904 in E Fristoe T., 9 m. E of Dell
     and named for W. W. Hockman, farmer born in Ohio
     in 1834 who moved to Benton in 1875.
     MHR, 10: 210
Hoffman Bend (St. Clair) (also spelled Huffman)
     Near Roscoe and named for David Hoffman who came
```

from Virginia in 1836. HHSC, 833 Hoffman's Ferry (St. Clair) (also spelled Huffman) Ferry across the Osage R. operated by David Hoffman in 1839 for whom it was named. HHSC, 833 Hogan's Crossing (Vernon) On Drywood in Coal T., and named for Parson Henry Hogan, who preached at Westminister Church. VH, II, 500 Hog Branch (Bates) Tributary of Mulberry Creek in the W Homer T., named for hogs in this vicinity. BM Hog Eye (Vernon) (later Nevada City, then Nevada) Earliest name for settlement in central Vernon, later renamed. So called for the hog wallow in the center of the settlement. Given about 1850. AJK Hogle Creek Prairie (Hickory) In S Montgomery T., named for the creek. MW Hogles' Creek (Hickory and Benton) Rises in Hickory County, runs through E St. Clair and flows NE into Benton and the Osage. Named for John F. Hogle, German and government Indian agent before 1832. His trading post was at the mouth of this stream. On Pike's map this stream charted and spelled Hallico River. Sometimes called Noyles Creek. Before Hogles trading post was well known, this stream was called Rain River on some maps. LHB, 15; CZP, II, 380

د کمب

Hogle's Creek P.O. (St. Clair) In Jackson T., named for the creek. RPJ Hogles Creek School (Benton) School in NW Alexander T. named from Hogles Creek. SSR Hogles Trading Post (Benton) See Bishop's Store. Hog Skin School (Bates) Pleasant Valley. SSR Holloway Island (Benton) Island in the Osage R., in bend just above the mouth of Grand R. The source of name not ascertained, possibly connected with Capt. John Holloway, who raised a militia company in 1846 for the Mexican War and served under Gen. Sterling Price in New Mexico. Also led militia company during the Slicker War. GHB, 492; CZP, II, 379 Homer Township (Bates) In W Bates. AHB, 274 Honey Creek (Henry) Tributary of Big Creek, rises in NW Shawnee T., named for the honey found in numerous beehives in the trees along the stream. HHSC, 430 Honey Creek Township (Henry) In NW Henry organized in 1873 and named for the stream (above).

Hoover (Vernon) (later Stotesbury) Given to town in SW Henry T. for Hoover Town Assoc. by the trustees when it was laid out Dec. 3, 1883 by Jacob Rumbaugh and Richard Kaufman. Called Hoover for the Hoover brothers who had a store there after coming from Kentucky in 1870. HVH, 414 Hoover Chapel M.E. Church South (Vernon) In SW Henry T., organized in 1871 and named for the Hoover Brothers, leading members. VH, II, 599 Hoover School (St. Clair) For Jim Hoover, a local figure. SSR Horn Branch (Benton) In SW Cole T., running S into the Osage River. Horse Creek (Cedar) Tributary of Cedar Creek in Cedar County, located in SE Montevallo T., and named by the settlers for the horses hidden here by horse thieves after the Civil War. HVH, 851 Horse Lot Branch (Bates) Tributary of Bone's Creek in SW Mound T. named by early settlers for the horse lot close to the stream. BMW Horseshoe Bend (St. Clair) S corner of Jackson T. named for its shape, 8 m.

NE of Osceola. Full circuit of the bend 6 m. but the obstacle across the heel of this shoe is  $\frac{1}{4}$  of a mile. In the 1870's it was a prospective site

1

L

for a large water mill. In those days there was a lake in the middle of the bend and thousands of ducks were killed there. On the east side of this bend on the old Lenner Gover farm is the Gover Mill that did a big business about the time of the Civil War. Part of the mill was ruined. "I wish some painter would lose his way on some June day, and find himself on a point over looking this grand scene and give us a painting which would give him great peace and give us great pleasure." HHSC, 440; SCD, 3/6/13 Horseshoe Lake (Henry) W Honey Creek T., named for its shape. HHSC, 440 Horseshoe Lake (Vernon and Bates) County line, named for its shape. CZP, II, 386 Hortense Post Office (Henry) In NW Leesville T., by Mr. John Whiteside, in his store and named by his wife for a character in a serial story running in the local newspaper. HH, 204 Hortense School (Henry) For the town. SSR Horton (Vernon) (earlier Blaine, then Marion, then Humble) In 1890 Mr. Humble refused to donate land to the R.R. for cattle pens so the town was moved two miles N and named by the R.R. for an official of the company. HVH, 394

د هر

```
Horton School (Vernon)
    For the town.
     SSR
Hot Water School (Bates)
    See Eldorado.
     SSR
Howard (Bates) (later Hume)
     Earliest name selected but never officially adopted
    of a town in Howard T., laid out August 14, 1880 by
    Noah Little and named for the T. Renamed Hume
     because there was another Howard in the state.
     BFJ
Howard School (Vernon)
     For Avery B. Howard, a local figure.
     SSR
Howard Township (Bates)
     In SW Bates, for Gov. Benjamin Howard (1760-1814),
     Governor of La. Territory (1810-12) and first
     governor of Missouri Territory.
     AHB
Howard's Mill (St. Clair) (earlier Ritchie Mill, later
    Cobb)
    Adopted in Civil War for John Howard who took over
     the mill. Howard came to St. Clair in 1837 from
     Kentucky. Mill destroyed by fire in 1890 and P.O.
     renamed Cobb.
     HHSC, 1061
Howard's Mound (Vernon)
     Natural mound in Blue Mound T. named for Avery B.
     Howard who came from St. Clair to Vernon in 1855.
     He died in 1864.
     HVH, 535
```

Howell School (St. Clair) In Appleton Township, named for James Howell who lived nearby. When new building was erected in 1876, the name was changed to Centennial School with reference to the year. SSR Hoyle's Branch (Vernon) (later Reed's Branch) Tributary of Osage R., the earliest name given to a branch in Metz T., originally named for Esq. Hoyle, early settler. VH, II, 604 Hudson (Bates) (later Lahia P.O.) First name of a town in N Hudson T. laid out in 1867 by Judge Charles I. Robards in anticipation of the R.R. and named by the colony of New York immigrants who had settled there, for Henry Hudson and the river. The M.K. & T. R.R. missed the town and it quickly became extinct. The Lahia P.O. established on the site. AHB, 282 Hudson School (Bates) From the town. SSR Hudson School (Cedar) Local family name. SSR Hudson Township (Bates) In SE Bates, named for the town. Huffman's Creek (Hickory) In Stark T. flows NE into Little Niangua River, named for an early settler and landowner on its banks. GHH, 205

112

Ì

í

```
Hughes School (Benton)
     NW White T., named for ancestors of George H. Hughes
     who settled in the spring of 1832.
     LHB, 12
Hulda (Benton)
     See Mount Hulda.
Humble (Vernon) (earlier Blain, then Marion, later Horton)
     In honor of Charles L. Humble who gave the land.
     HVH, 394
Humble School (Vernon)
     For above.
     SSR
Hume (Bates) (earlier Howard)
     Adopted in 1880 for the Hume Distillery at Louis-
     ville, Kentucky. Three barrels of whiskey had been
     shipped from this distillery to Howard, Kansas but
     mistakenly delivered to Howard, Missouri. It
     arrived when the people were hunting for another
     name because Howard was already the name of another
     P.O. in Missouri.
     ABH
Hume School (Bates)
     From the town.
     SSR
Huntingdale (Henry)
     Town in SW Shawnee T., founded about 1855 on land
     granted by J. B. Swindell and named by him for its
     location as a great hunting place in an earlier
     day.
     HHSC, 432
```

```
Huntingdale School (Henry)
     From the town.
     SSR
Huntley Mill (Henry)
     Built in 1845 on Grand River in Clinton T., named
     for the man who ran it.
     HHSC, 101, 320
Hutaler School (Benton)
     A school in the SE White T., named for an early
     settler.
     JRB
Hyatt School (St. Clair)
     In Speedwell T., named for Clay Hyatt, owner of
     the land on which the school was built, but renamed
     Dewey School for Admiral Dewey (1837-1917) when
     Hyatt antagonized the school officials.
     SSR
Hyattsville (Cedar) (later Olympia)
     Named for Mr. Hyatt who ran the first store.
     AMW; JL
Iconium (St. Clair)
     In SE Jackson T., established in 1879 on land
     granted by Levi Gover. One of St. Paul's first
     churches in Asia Minor.
     Acts 13: 51
Iconium School (St. Clair)
     From a town or P.O.
     SSR
Igo Post Office (Vernon)
     1 m. NE of Bronaugh named by the citizens for a
     remark made by George Hardy. During a dissention
```

i

filled discussion on what to name the place, Hardy got up and left saying, "Call it whatever you please, but here's where I go to dinner." Later moved to Bronaugh. OWN; PG Independence School (Bates) Ideal name. SSR Independence School (Cedar) (2) Ideal name. SSR Independence School (Henry) Ideal name. SSR Independence School (Hickory) W of Pittsburg, an ideal name but locally called "Fox Ridge School" for the many foxes in the neighborhood. SSR Indian Creek (Benton) Tributary of Cole Camp Creek in SE Williams T., a favorite hunting ground of the Indians. Many Indian relics on its course. CGM Industry (Henry) In N Honey Creek T., laid out on land granted by Leander Bensley, July 14, 1883, probably an ideal name. PG Ionia (Benton - Pettis) On the county line, belonging to different counties at different times. Pettis (1833-35), Benton (1835-45), February 26, 1845 when 24 sq. m. in NW Benton were cut off, Ionia was on the line. 1876-95 listed as a Pettis P.O. (Ionia City), 1896-1904 listed as Ionia still in Pettis, but since 1910 it appears a, Ionia, listed for Benton. Originally called Peel Tree for the Peeled Tree there noted as a landmark by early settlers. Ionia named for the ancient country in Asia Minor, a name taken by many Masonic lodges with reference to the five Masonic "orders of architecture," Tuscan, Doric, Ionic, Corithian, and Composite. Probably directly for the Masonic order, indirectly for ancient history.

Ionia School (Benton)

M

NE White T., named from the P.O. SSR

Iron Springs (Vernon)
 Near Nevada, for rusty water, by Mr. West.
 MMS

Island Slough (Bates)

A cut off between the Marais des Cygnes and Burnett's Creek, named for the island formed by the cut off and the deep ditch.

Iuka Springs (St. Clair) (earlier Boot's Mill, then
Blakely's Mill)
Given by Dr. J. W. Wheeler who had a drug store
there and granted land for the town in July 1887.
Wheeler named it for an ludian.
AWA

Ivy (Cedar)

W. E. Phipps started a store here about 1910 and named it Ivy for the quantity of ivy growing on

the nearby swamp land. In 1890 there were 40 people living here. Now there is nothing to mark the spot. CA Jack Branch (Benton) NE Union T., running W into Knobby Creek, for an early landowner. Jackson Mill (Henry) Water mill on Grand River in Clinton T., established about 1840 by Mr. Jackson. Disused about 1900. JSBa Jackson School (Cedar) For a famous man (Andrew Jackson). SSR Jackson School (St. Clair) For a local figure. SSR Jackson Township (St. Clair) NE St. Clair, organized in 1841 and named for Andrew Jackson (1767-1845). HHSC, 1037 Jaketown (Cedar) (P.O. Mollie) For the trading point, Jake Dixon's store. JAG; GH Jefferson Park School (Henry) (2) For Thomas Jefferson. SSR Jefferson School (Vernon) Above. SSR

Jefferson Township (Cedar) Above, laid out in 1845. HC, 390 Jenkin's Bridge Post Office (St. Clair) In Dallas T., on Weaubleau Creek, perhaps where TT crosses Weaubleau Creek - Wilkerson's Mill. HG Jeríco Springs (Cedar) Laid out in June, 1882 by D. G. Stratoon who bought the land. Named as a combination of the ancient Jericho and an early landowner, Joseph B. Carico. MHR, 10: 273 Jerusalem (Cedar) Given jokingly and unofficially by the residents to a part of Jerico Springs cut off from the main town by Jordan Creek. The residents make fun of their imaginary Biblical trips from one town to the other. AMW, JL Johnson Branch (Benton) NW Union T., running W into Turkey Creek, named for a family. Johnson City (St. Clair) Town in Monegaw T., laid out on land given by James E. Patterson and William Hodgson on Feb. 23, 1867 and named for Andrew Johnson (1808-75), then President of the U.S. HHSC, 1021 Johnson City School (St. Clair) From the town. SSR

1

.

Johnson School (Bates) For Mr. Seneka Johnson, a local figure. SSR Johnson School (Cedar) (Vernon) Family name. SSR Johnson Spur (Benton) Central Williams T., on the Chicago, Rock Island and Pacific R.R. named for the owner of the land on the ridge. LW, 69 Johnstown (Bates) (also Hardscrabble) Town in SE Spruce T., settled about 1845 and named for the number of men named John who lived there. Later nicknamed Hardscrabble. ("How Johnstown Got Its Name," Windsor Review, May 24, 1923) Don and Jim Johnson founded this town by opening their store here. In 1849, they acquired a P.O. It was a center for Indian traders who exchanged furs there for more trade articles. This lively trade center was decimated during the war and bypassed by the M.K. & T. R.R. OSHB, 27 Johnstown School (Bates) For the town or P.O. SSR Jonesville (Henry) In Fairview T., laid out August 7, 1857 on land granted by Humphrey Hogan, named for unknown person. HCP, 8

Jordan (Hickory) P. O. since 1910 in W Jordan T., 5 m. E of Cross Timbers. Named for the man who built a steam mill here in 1904, George W. Jordan of Drakesville, Iowa who formed a joint stock company together with others of Appanose County, Iowa. GHH, 61 Jordan Creek (Cedar) Stream running through Jerico Springs from Jerusalem. Named for the river in Palestine because it was near Jerico. AMW, JL Jordan Township (Hickory) NE Hickory, cut off from Cross Timbers T., exact date uncertain, named for its chief settlement. Journey's Branch (Vernon) (earlier Teel's Branch) Given when Peter Teel sold the land to J. B. Journey about 1880. ET Judy's Gap (Hickory) See Quincy. Kader (Cedar) Country store about the time of the Civil War, named by Julian Osborne, owner, for a friend who later became postmaster. FK; AMW Kansas City, Osceola and Southern R.R. (also Blair Line) (St. Clair and Henry) Built by John I. Blair, the R.R. went from Springfield to Kansas City and was a major commercial artery of golden valley. Purchased by the Frisco R.R. in 1900.

Katy Post Office (Vernon)

Office and station in Coal T. on the M.K. & T. R.R. (familiarly known as the "Katy") for which it was named. Later the office was moved to Eve. BJ; DF

Katy Railroad

See Missouri, Kansas and Texas Railway Company.

Kaysinger Bluff (Benton)

The Board of Geographic Names in Washington issued its report that the official spelling is "Kaysinger" not "Kasinger." The Army officially changed the name. Art Sindt, president of the Osage Valley Flood Control and Water Conservation Association in Warsaw, and Dr. Conso Sally, mayor of Warsaw, went before a Congressional committee to settle this matter and did research in old newspapers. Now the Corps will spell it Kaysinger. SCC, 11/19/59

Keck School (Vernon)
For William Keck, a local figure.
SSR

Keith (Bates)

On the St. Louis and San Francisco R.R. in N. Osage T., named for R.H. Keith in 1887, president of the Central Coal and Coke Company; now abandoned. WHA

Keith School (Bates) For the town. SSR

Kelley School (St. Clair) For a local figure. SSR

Kettermen Post Office (Vernon) SW Blue Mound T., for M. Kettermen in August 1880. HVH, 548 Kidd's Chapel (St. Clair) In Chalk Level T. built by the Methodists in 18and named for D. E. Kidd who owned most of the Land. HAH Kimsey School (Henry) For Mr. Littlebury Kimsey, a local figure. SSR Kimsey's Mill (Henry) Built in 1837 on Honey Creek in Big Creek T., by Littlebury Kimsey, for whom it was named. HHSC, 101, 126 Kimseyville (Henry) In Big Creek Township, named for a family of Kimseys, early settlers. Also Kimsey. Littlebury Kimsey and others settled here in 1832 and he built the first water mill in Henry County. HHSC, 432 King Prairie (St. Clair) In Dallas T., named for the Kings who came to St. Clair in 1834 or 1835 and owned some 400 acres of prairie land. HHSC, 1048 Kings Prairie School (St. Clair) For the prairie. SSR Kinneytown (Cedar) For a store on the highway between Steekten of Las Play, cstablished about 1905 and named for our con-JDH; JAG

Kisner Post Office (Bates)

NC Hudson T., named for Charley and Will Kisner who had a store where the office was located shortly after the Civil War. BMW

Kitten Creek (Vernon)

In SE Bacon T., named by the travelers who stopped overnight at Mrs. Melton's house at the headwaters of this stream, where the Harmony Mission Road crossed the stream, for the incredible number of cats she kept. HVH, 453

Klondike School (Bates)

6

In Walnut Township, S of Foster, named for the Klondike Gold Rush in 1897. The old circuit clerk went to dig gold and there was great excitement at the time. SSR

Knabbs Creek (Bates) (now spelled Knobbs)

Tributary of the Miami R. named for a man who settled on this stream at a very early date. Spelling changed through an error made by someone in plotting a map.

HCB, 760

Knobby (Benton) See Nobby.

Knobby Creek (Benton)

Tributary of Osage R., rising in Union T. named for the "knobby" character of the countryside. Sometimes called Beaver Creek for the animal found there. GHB, 454

```
Kreissel's Mill (Benton)
     P.O. in 1874. Mill in S William T., on a branch E
     of Cole Camp Creek, named for the owner, the mill
     was built by Christopher Kreisel and his son,
     Eugene who settled in Benton County in 1838.
     GHB, 723
Kreisel School (Benton)
     In SW Williams T. named from Kreisel's Mill, the
     early village was located here.
     SSR
La Due (Henry)
     Town on the M.K. & T. R.R. in Davis T. laid out on
     the land of William Davis in 1870 and named for
     Judge A. D. Ladue who organized the Tebo and
     Neosho R.R. and who operated the R.R. at the time
     of the establishment of the town.
     HHSC, 459, 460
La Due Christian Church (Henry)
     Davis T., organized in 1866 and named for the town.
     HH, 127
La Due School (Henry)
     For the school.
     SSR
Lady Branch (Vernon)
     Tributary of the Osage named for Wilton Lady, a
     Frenchman who was an early settler near the mouth
     of the stream.
     CZP, II, 385
Lafayette County
     In 1825 the name Lilliard County was changed to
     Lafayette County in honor of General Lafayette
     who visited the area in that year.
```

124

[ ...

Lahia (Bates) (earlier spellings, Lahi and Lahai)

P.O. established on the old town site of Hudson in 1877. Pronounciation agrees with earlier spellings. Probably spelling was changed from Lahai by common use of place names ending in -ia Californie, Virginia, etc. The origins, shadowy. Perhaps for its laying high on the prairie. Perhaps a shortening of the Biblical "La-hai-roi" Genesis 24: 62. AHB, 282

La Hunta (St. Clair)

Name given to the junction of the Osage and Sac rivers. This is undoubtedly an Anglo-Saxon corruption of "La Junta." The junction for joining of these two rivers -- phonetically known as La Hunta. "... any man ... might be thrilled with great thoughts as to what general things God was doing when these formations were taking place." SSD, 4/6/11

```
Lake Creek (Benton)
```

P.O. 1868-70, 1876-95, 1899-10 in the NE part of Williams T., named for the stream, Lake Creek. Written Lakecreek in 1910. First called Heimsath's Store for the owner of an early trading post. MHR, 10: 210

Lake Creek (Benton)

Rises in N Williams T., Benton and runs into Pettis and Morgan. Named because after high water, the creek floods thousands of acres of bottom land giving the region the appearance of being a lake with trees growing in it. MHR, 10: 210 Lake Creek (Henry) (later Fields Creek)
First name of a tributary of the Grand River, later
renamed Fields Creek. The original name was given
for George W. Lake, early settler.
HHSC, 435

Lake Creek School (Benton) In NE Williams T., named from the P.O. here. JRB

Lake George (Henry)

In N Honey Creek T., named for an early settler on whose land the lake was located. WHD

Lake of the Ozarks

An irregular body of water extending over four counties including Morgan, Camden, Benton, Miller, at one time said to be the largest artificial lake in the world. 129 miles long, comprising 95 sq. miles of water and shore line of 1300 sq. miles. Created in 1931 by the completion of the Osage Dam at Bagnell. Principal tributaries of the Osage flooded include Niangua, Little Niangua, Gravois and Glaize Rivers. The name was much disputed; the General Assembly of Missouri passed a resolution that it be called Lake Benton for Thomas H. Benton. J. W. Vincent, editor of the Linn Creek Reveille, tried to have it called Lake McClurg after Governor J. W. McClurg (1818-1900), who was governor of Missouri from 1868-1870. However, through popular use and by fiat of the builders, it came to be called the Lake of the Ozarks.

Lake Ozark Forest (Benton)

In NE Fristoe T., along the S bank of Osage R., named from the Lake.

Lake Sac-Osage (St. Clair) At Osceola, an artificial lake constructed in 1929 named for the Sac and Osage Rivers. LLU Lake School (Vernon) From the township. SSR Lakeside Estate (Benton) A lake resort, on the N bank of the Osage R. in S Cole T., named for its location. EJH Lake Springs Park (Vernon) (later Radio Springs Park) Earlie t name of a resort in Nevada begun by Harry C. Moore and later renamed Radio Springs Park. VH, I, 456 Lake Township (Vernon) In WC Vernon and named for the lake on the N side of the Marmaton in SW part of the T. HVH, 892 Lakeview Heights (Benton) P.O. since 1933 in central Cole T., named descriptively for location. Overlooks the Lake of the Ozarks from the N side. EHP Lamberton's Store (Cedar) Trading point named for Christopher I. Lamberton who built the store in 1838. WC, 14 Lancaster (Cedar) (later Fremont, then Stockton) Court ordered a town laid out Feb. 11, 1846 to be

the seat of justice, called Lancaster, probably for one of the 17 other Lancasters in the U.S. HC, 408 Landaker School (St. Clair) For a local figure. SSR Landon Branch (Vernon) Tributary of Little Drywood Creek named for a family that lived on the stream in early days. VH, I, 570 Land School (Henry) For Joe Land, a local figure. SSR Large Prairie (Vernon, Cedar) Prairie lands in S part of these two counties, east of the Osage line, 1808. WCM Lauder Branch (Vernon) Tributary of Moore's Branch in Coal T., named for a family who settled on the banks of the stream in an early day. WJ Lawler School (Henry) For Rev. William B. Lawler, a local figure. SSR Leach School (Vernon) In N Montevallo T., named for Charles Leach who gave the land. In 1886, when Mr. Leach moved away, the name was changed to Green Top School. The new name was given by F. H. King for a town in Adair County, Missouri. GF

128

Í

I

á

Lebeck (formerly Clair Spring) Ledbetter School (St. Clair) In Chalk Level T., named for Rufus Ledbetter, who owned the land where the school was built. When it was rebuilt, it was renamed Grandview School. HAH Leesville (Henry) (earlier Tebo) Adopted in 1857 in honor of Andrew Jackson Lee who came from Kentucky in 1830. Killed in the Civil War. Other proposed names for Leesville -- Centersville, Starvation Point, Pinch-him-slyly, Hardscrabble, Nigger Head. HHSC, 476 Leesville School (Henry) For a town. SSR Leesville Township (Henry) In E Henry, organized in 1873 and named for the town. HHSC, 471 Lefker Mill (Bates) Established on the Marais des Cygnes R. in 1870 and named for Judge John A. Lefker (1836- ) who came to Bates from Indiana in 1869. AHB, 275 Lefler School (Vernon) For Mr. Levi Lefler, a local figure. SSR Lelia (Cedar) For a store established about 1905, for a woman in the neighborhood, ½ m. SE of Balm. JDH; JAJ

Lemon Branch (Benton) In NW Cole T., running SE into Duren Creek. Leslie (Benton) (also Lessley) Former village on the S. boundary of Union T. Also spelled Lessley. Family name. This settlement Was not on a major road. CGM; M&A Letiembre Hill (Vernon) (earlier Brushy Mound, later Tiembre Hill, then Timbered Hill) Renamed Letiembre Hill about 1839 for Henry M. Le Tiembre, a Frenchman who settled there in 1838. Probably corrupted through phonetics first to Tiembre then Timber and Timbered Hill. HVH, 382 Levy (Henry) Station on the St. Louis & Kansas City C. & S. R.R. in W Bethlehem T., named for Robert Levy, owner of farm near where the switch was built. Now extinct. TWO Lewellen School (St. Clair) For John Lewell' a local figure. SSR Lewis School (Henry) From a town. SSR Lewis School (St. Clair) For Dr. Lawrence Lewis, a local figure. SSR Lewis Station (Henry) Town in Deer Creek T. on the M.K. & T. R.R. laid out on land of Howell Lewis (1808-1883), for whom it

130

ł

N

```
was named in c1871. Mr. Lewis, native of Virginia,
     came to Missouri in 1836.
     HHSC, 380, 484, 802; M, 1872
Liberty Baptist Church (Vernon)
     Early Baptist Church in Vernon, organized in 1848 in
     Montevallo T., disbanded in 1862 but reorganized in
     1867. Ideal name.
     VH, II, 623
Liberty Church (Hickory)
     M.E. church, 2½ m. S of Hermitage, erected in 1883.
     Ideal name.
     GHH, 256
Liberty Church (St. Clair)
     Baptist church in Jackson T. NE of Iconium, organized
     in 1890 in the Liberty School House for which it
     was named.
     LC
Liberty Hall School (Cedar)
     Ideal name.
     SSR
Liberty School (Bates) (Benton) (Cedar) (Henry) (St.
     Clair)
     Ideal name.
     SSR
Light Creek (See Gallinipper Creek) (St. Clair)
     Tributary of the Osage.
     CZP, 11, n. 383
Ligonier Post Office (Vernon)
     РG
```

.

Lima School (Henry) In Clinton Township, established about 1865. Probably from the South American city. SSR Lime River (later Weaubleau Creek) Named by the early settlers for the great quantity of limestone rock found in the creek. On Pike's Map (1806). CZP, II, n. 383 Limestone Branch (Bates) Tributary of the Miamí Ríver, located in E Elkhart T., named for the limestone rock along its banks. HCB, 824 Limestone School (Benton) School in S Lindsey T., named for the strata of limestone rock in the neighborhood. SSR Lincoln (Benton) A P.O. 1868-70, and since 1876 in SE White T., established 1869. A station on the Mo. Pac. R.R. named for the great emancipator, Abraham Lincoln. MHR 10: 210 Lincoln School (Henry) (Vernon) Historical name from the Civil War days. SSR Lindale (St. Clair) (earlier Marge) Given by the M.K. & T. R.R. May 1920 when a telegraph office was opened at the terminal here. ACJ, 1920 Lindley Creek (Hickory) Enters Hickory at SE corner and passes S into Polk,

reenters Hickory and flows into Pomme de Terre. Abraham Lindley entered land, 1847. GHH, 205, 222

Lindley Prairie (Cedar) A family name.

Lindley Prairie School (Cedar) Family name.

Lindsey Township (Benton)

One of original townships organized February, 1035 and at first included Morgan County W of Cole and Williams T., N of the Osage and Grand Rivers, and all of White T. The creation of White T. in 1838 reduced it to its present boundaries. Named for Judge John W. Lindsay, then on the court, later misspelling "Lindsey" was accepted. LEB, 26

- Linn Township (Cedar) Laid out by first court in 1845, named for the abundance of Linden trees in the region. WGB; AMW
- Lipe Branch (Vernon) (also called Mill Branch) So called for an old pioneer, Evan Lipe. HVH, 875
- Little Brush Creek (St. Clair) Tributary of the Osage in NC Osceola T., named for the brush growing along its bank. HESC, 976
- Little Clear Creek (earlier Little Peshaw) (Vernon) Given by settlers for the stream it empties later HVH, 453

Little Coon Creek (St. Clair) Tributary of the Osage River in W St. Clair named for the raccons in the vicinity. HHSC, 889 Little Cynthia Branch (Vernon) (also McDougal's Brance Named for Cnythia Brown. VH, II, 616 Little Deer Creek (Bates) Tributary of Deer Creek for which it was named. ABO Little Deer Creek (Hickory and Benton) Ríses in Jordan T., Hickory, runs N into Union T., Benton, then NW into Big Deer Creek. GHB, 454, 455 Little Deer Creek School (Bates) For the stream. SSR Little Drywood (Vernon) Tributary of the Marmaton. Smaller than the neighboring Drywood Creek. HVH, 516 Little Grant School (Henry) In W Shawnee T. named by L.P. Beaty upon the suggestion of Doc Clark, who said the school reminded him of a dwelling built by the Grant family. SSR Little Hogles Creek (Benton) In E Alexander T., running N into Hogles Creek near Wisdom. So named to distinguish it from Hogles Creek.

Little Jewel School (St. Clair) In Appleton T., one of the oldest schools in the region. The name is emblematic, probably for the first building's size. SSR Little Lake (Henry) In SW Bogard T., named for John Little on whose land it was located. Little settled here before the Civil War. HHSC, 440 Little Mill Creek (Hickory) Flows NW emptying into the Pomme de Terre. GHH, 206 Little Monegaw (St. Clair) (also Monegan or Monegau, earlier Mine River) Given for Monegaw Springs and because it is a smaller stream than its neighboring stream. CZP, II, 383; HHSC, 889 Little Niangua Baptist Church (Hickory) Organized in 1858, built about 1870. Now located 1 m. SW of Almon, named for location near the Little Niangua River. HHi, 50 Little Niangua River (Hickory) Tributary of Big Niangua R. about 6 or 8 miles above its mouth in W. Osage T. CZP, II, 205 Little Osage (Vernon) (earlier Austin's Mill, then Eal's Mill, then Balltown) Given by Cecil D. Ball in 1951 for the Osage River. HVH, 386

4

1

Little Osage River (Vernon)

From Kansas through N Vernon where it joins the Marmaton and empties into the Big Osage. Named for the tribe of Little Osage Indians. CZP, II, n. 386

Little Osage Village (Vernon)

Early Indian village located 6 miles from the Grand Osage Village and named for the Little Osages who before settled on the Missouri River, but according to Lewis and Clark, "finding themselves much oppressed by the saukees and other nations left this place and built a village five miles from the Grand Osage Town" about the beginning of the eighteenth century. It has long since disappeared. Mentioned by Pike as about 6 miles higher and on the other (W side of the Little Osage) side. TLC, I, 49; CZP, II, 387

- Little Pomme de Terre River (Hickory and Benton) Branch of the Big Pomme de Terre R., rising in S Wheatland T., flowing N and joining the Pomme de Terre near Fairfield. LHB, 68
- Little Robinson Creek (Vernon) Tributary of Robinson's Creek.
- Little Tebo (Henry) (later Sand Creek) First name of a tributary of Tebo Creek rising in SE Shawnee T. CZP, II, n. 379

Little Tebo Creek (Benton)

Rises in S White T., flows into Osage R. 1 m. below the mouth of Grand River and 2 m. above Warsaw.

Pike mistakenly calls it Vermillion R., but on his map charts it as Deep Creek, descriptively. Presently called Little Tebo to distinguish it from Big Tebo, or Tebo Creek, a few miles west which empties into Grand River.

CZP, II, 379

Little Turkey Creek (Benton)

W tributary of Turkey Creek in W Fristoe T., rising near Dell and running north. Named to distinguish it from Turkey Creek.

Little Weaubleau (Hickory)

Tributary of Weaubleau Creek for which it was named. Rises in Hickory County. HHSC, 1049

.

Lively (Benton)

P.O. 1901-10 in NE Union T. near the mouth of Knobby Creek named for the fact that business was lively here when the P.O. was first established. EHP

Lizard Lick School (St. Clair)

In Washington T., named for the great number of lizards in that section. Later people considered it undignified and changed it to Harvard School. SSR

Locust Grove (Henry)

Settlement and office in SC Henry in Bethlehem T., named for its location. HG

Locust Grove School (St. Clair) (Benton) For situation. .

Logan School (Henry) (Vernon) For William Logan, a local figure. SSR Log Town (Benton) See Bledsoe's Landing. Lone Elm School (Vernon) For the flora. SSR Lone Oak Branch (Bates) Tributary of Double Branch in E Lone Oak T., named for a lone oak tree visible for a great distance and a famous gallows in early days. BMW Lone Oak Post Office (Bates) (later Stumpton) First name of P.O. in WC Pleasant Gap T., named for the stream just half mile away. AHB, 281 Lone Oak School (Vernon) For the flora. SSR Lone Oak Township (Bates) In SC Bates County named for the stream. AHB, 279 Lone Spring (Hickory) P.O. 1886-1904 in SE Hickory near the Dallas County line. The P.O. was kept on the farm of Mrs. Elizabeth Franklin, first postmaster. Named for the only spring on her farm. JPD

5

```
Lone Star School (Bates)
     Emblem name.
     SSR
Lone Star School (Vernon)
     See Tucker's.
     SSR
Lonevale School (Henry)
     For situation.
     SSR
Longacre School (Vernon)
     For A. J. Longacre, a local figure.
     SSR
Long Ridge Church (St. Clair)
     Organized in 1869 in Dallas T., named for its
     situation.
     HHSC, 1048
Long Ridge School (St. Clair)
     See Stiles.
     SSR
Look Out School (Benton) (Henry)
     NE Fristoe T., named for its situation.
     SSR
Looney's Springs (St. Clair) (later Slat Creek Springs,
     then Magneola Springs)
     A white sulphur spring 3 m. E of Monegaw Springs
     given for the owner, John C. Looney.
     HHSC, 957, 1024
Lost Branch (Vernon)
     Tributary of Landon Branch in NW Drywood T., named
     because it sometimes retreats underground for a
     mile or so then appears again.
```

VH, II, 570

139

```
Lost Corner School (Bates)
     New Home T., named for its location on early survey,
     where it was not included in either New Home or
     Lone Oak T.
     SSR
Lost Creek (Vernon)
     In central Bacon T., named because it travels into
     the ground.
Louisville (Bates)
     Near mouth of Mine Creek started by McDaniel before
     the war who named it for Louisville, Kentucky.
     Extinct after the war.
     HCB, 958
Love School (Cedar)
     Ideal name.
     SSR
Lower Ferry (Benton)
     Crosses the Osage R. at Warsaw, established by
     George Hooper and named because it was below Upper
     Ferry.
     GHB, 505
Lowe School (Vernon)
     For Captain Manse Lowe, a local figure.
     SSR
Lowry City (St. Clair)
     In W Butler T., laid out in March 1871 when the
     Clinton and Osceola R.R. was begun and named by
     John Hancock in honor of a wealthy resident of
     Evansville, Ind., for whom he had formerly clerked.
     HHSC, 1034
```

Ì

```
Lowry City Junction (St. Clair)
     Built in 1885 on the Gulf and Frisco R.R., named for
     the town, discontinued about 1930.
     SCP
Lowry City School (St. Clair)
     For the town.
     SSR
L. P. Union School (Benton)
     In S Alexander T., the letters "L.P." stand for
     Little Pomme, the river near the school.
     VAL
Lucas Post Office (Henry)
     In W White Oak T., established in 1838, named for
     an early settler who kept the P.O. and the store.
     Laid out as a town in 1871; population 100 in 1874.
     HHSC, 449
Lucas School (Henry)
     For the town.
     SSR
Lutjen School (Benton)
     In N Cole T., a family name.
     SSR
Lutsenhizer Mill (Bates)
     On Straight Branch in 1841, named for Jacob Lutsen-
     hizer who settled here from Ohio in 1839; extinct
     after 1854.
     AHB, 292
Mabary School (Hickory)
     SE Start T., a family name, for John Mabary,
     sheriff of the county in 1855.
     GHH, 225, 241
```

```
McCall's Branch (Benton)
     In N Fristoe T., running N into the Osage R., named
     for a former landowner, H. M. McCall.
     CGM, 510
McCarty Creek (Vernon)
     Tributary of Clear Creek in W Montevallo T., named
     for Mr. McCarty who settled on the stream about 2 m.
     from Barton County line in 1833. He sold his claim
     in 1849.
     HVH, 851
McCoy's Branch (Vernon)
     Rises in N Deerfield T., and empties into the
     Marmaton, named for Mr. McCoy, an early settler
     killed during the Civil War.
     HVH, 516
McDavitt School (Bates)
     For Mr. J. P. McDavitt, a local figure.
     SSR
McDougal's Branch (Vernon) (also Little Cynthia Branch)
     Tributary of Horse Creek in Cedar County, named for
     A. McDougal who came to Vernon from N.Y. about 1870.
     HVH, 851
Macedonia (Hickory)
     P.O. 4 m. N of where Wheatland now is.
     PG
Macedonia Baptist Church (Hickory)
     Near Wheatland, built in 1880 and named for the
     place where Paul first began his missionary work
     in Europe (Acts 16:9).
     GHH, 255
```

ł

I

McFarland School (Benton) In NE Lindsey T., named for an early landowner. SSR McFlish Branch (Bates) Tributary of Mormon Fork, named for an early settless. JNA McHugh School (Vernon) For a local figure. SSR McKenzie's Branch (Vernon) Tributary of Osage River in W Bacon T. and named for Nelson G. McKenzie who came from Cooper County to Verson in 1840. He died in 1856. HVH, 709 McKill's Branch (Vernon) Tributary of Little Drywood Branch in S Harrison T., and named for Judge James McKill, Sr., who came from Morgan County to Vernon in 1846. He died in 1859. VH, II, 593 McKill's Chapel (Vernon) In S Harrison T., erected in 1860 and named for Judge James McKill (above). McKill School (Vernon) (above) SSR McKinley School (Bates) For William McKinley. SSR McMurdo School (Benton) In SE White T., named for the owner of land. FMB

McNeil School (Bates) For Mr. James McNeil, a local figure. SSR McNeil's Mill (Vernon) At Balltown and named for Col. R. W. McNeil who came from Ohio to Bates in 1843 and started a mill in 1852. He died Dec. 16, 1900. HVH, 388 McPeak Switch (Bates) On the St. Louis & San Francisco R.R. close to the Kansas line, named for John G. McPeak, a coal mine operator. He moved to Houston, Texas. WHA Madison Township (Cedar) Laid out in 1845 and named for James Madison. HC, 390 Magneola Springs (St. Clair) (earlier Looney's Springs, then Salt Creek Springs) Coined by Mrs. C. A. Mitchell, in 1911. She understood the word to be Latin for "great well." CAM Majorville (Benton) In NE Fristoe T., 2 m. E of Dell, named for a pioneer family, probably that of Lewis Redd Major, brother-in-law of Gen. George W. Smith, who came with him in 1833 from Kentucky to Pettis. See Smithton. HGS, 10Mallard (Henry) Station on the K.C. & S. R.R. in the central Honey Creek T., where duck hunters, who belonged to the

Kansas City Hunting Club, get off the train. Named for the ducks. JSB Malt's Point (Cedar) Settlement in Washington T. M and P Church (Hickory) In E Preston, established in 1899, shortening of Methodist and Protestant. EIM Manoa (St. Clair) (later Taberville) Earliest name of a village laid out in 1859 by Robert H. Sproull on land belonging to Dr. Taber on the N bank of the Osage River in Taber T. Manoa said to be an Indian name. Maple Dale School (Vernon) For the flora. SSR Maple Grove School (Bates) (Henry) (2) For flora. SSR Marais des Cygnes River (Bates) Rises in Kansas and flows through S Bates. First known as Marais des Cygnes on a map published by Bradford in 1838. The name means swan marshes and was given for the broad, swampy lowlands along its course. Indian legend repeated in old days had it that an Indian brave in love with an Indian maiden sought to prove his bravery in battle was killed, and the bereaved maiden went to this stream, saw her beloved, threw herself in and drowned, when a white swan appeared and hence the name.

AHB, 980; CZF, II, n. 386

145

1

ľ

Marge (St. Clair) (later Lindale)

First name of a terminal on the M.K. & T. R.R. 3 m. SW of Appleton City, built about 1915, later renamed Lindale, given either for Marge Duncan, whose father owned the land where the terminal was built or for Marge Donnahue, who was admired by some of the railroad officials. ACJ, 5/20

Marion (Vernon) (earlier Blain, later Humble, then Horton)
Given in honor of Gen. Francis Marion (1732-1795),
Revolutionary War hero known as the "Swamp Fox."
HVH, 391

Marmaton River

Tributary of the Little Osage River, rising in E Kansas and flowing through central Vernon. Perhaps of Indian origin, first meaning uncertain. Perhaps a corruption of the French Marmite, signifying pot or cooking kettle. The settlers called it "Mommytaw" and the earliest map shows it in 1839. HVH, 484

Marshall Creek Settlement (Henry) Named for the creek. LR

Marshall Creek School (Henry) For the stream. SSR

Marshall School (Bates) For a local figure. SSR

SR

Martin's Mill (Vernon)

In SC Virgil T. on Clear Creek before 1844. Probably named for an early settler. JH Marvel Post Office (Bates)

On the Marais des Cygnes in New Home T., appearing for the first time in 1853 Gazetteer. Discontinued after 1876. Named for the man who ran the P.O. ER

Marvin Post Office (Bates)

In Davis T., near where Delmar now is, named for a minister who was a prominent citizen in the community in an early day and also was in the legislature. WLP

Marvin School (Henry) For the town.

Masters (Cedar)

Trading point in SE Cedar, named for Col. James Master, a prominent Springfield lawyer who made a political speech there in 1895.

Mate Creek (Cedar)

Settlement on the Nevada to Stockton stage line on Horse Creek.

Matlock Hollow (Benton)
In W. Union T., leading W into Turkey Creek, named
for the residents.

Maurine (Henry)

H

Town on the K.C. & S. R.R. in Big Creek T., laid out by W. H. Dorman in 1885, named for his baby who died. Now turned back to farm land.

Mayesburgh (Bates)

Town in SE Mingo T., founded in 1878 and named for J. M. Mayes who had a store there.

May Hollow (Benton)

N Union T., leading E into Big Deer Creek.

Meadow (Cedar)

Store in Washington T., named for the meadow at the side of the store. Now gone.

Meadow County

Never organized. This was a railroad schemers idea. The R.R. interests attempted in 1870-1 to make the General Assembly carve out pieces of Pettis, Johnson, Henry and Benton counties, making Meadow County with the county seat at Windsor and Warrensburg, Sedalia, Warsaw and Clinton on each of the corners. The efforts failed at the 1872-3 session.

Melton's Branch (Vernon)

Tributary of Kitten Creek in SW Bacon T., named for Mr. Melton who came to Vernon County before 1850, died in 1891.

Melvin (Benton)

P. O. 1897-9, probably Christian name of first postmaster.

Memphis R.R. (St. Clair and Henry)
One of three competing R.R. between K.C. and Springfield. When the Frisco obtained the Memphis in
1901, it controlled all three of these parallel lines.

```
Merritt School (Henry)
     For Judge M. B. Merritt, a local figure.
     SSR
Merryfield School (St. Clair)
     For Mr. Elson Merryfield, a local figure.
     SSR
Merwin (Bates)
     In West Boone T., near the Kansas line, laid out at the
     time of the building of the K.C. P. & G. R.R. in 1891
     on land owned by L. S. Richardson, and named for
     James C. Merwin, R.R. promoter.
     BCD, 5/18/16
Merwin School (Bates)
     For the town.
     SSR
Metz (Vernon) (earlier Pleasant Valley)
     First named Pleasant Valley then renamed Metz during
     the Franco-Prussian War in 1870 soon after Gen.
     Bozaines' capitulation at Metz.
     HVH, 887
Metz School (Vernon)
     For the town.
     SSR
Metz Township (Vernon)
     Organized in 1873 and named for the town.
     HVH, 884
Miami Center School (Bates)
     For the stream.
     SSR
```

Miami River (Bates)

In SW Bates, flows in SE direction and empties into the Marais des Cygnes in Lone Oak T. Named for the Miami Indians who used to come from Kansas in dry weather to hunt and camp on its banks. HCB, 760

Miami Center School (Bates)

For situation or landscape.

Mid Way (Bates)

Filling station on Highwa<sup>7</sup>, 71 established about 1930 and named because it is midway between Rich Hill and Butler.

RBJ

1

Mill Branch (Vernon) (also called Lipe Branch) Tributary of Little Clear Creek in NC Montevallo T. named for an old mill pond. VH, II, 627

Mill Creek (Hickory) (also Big Mill Creek)
Rises near Nemo in N Green T., flows NW to join Big
Pomme de Terre near Hermitage. Named for an early
mill.
GHH, 205

Millers Branch (Vernon) Tributary of the Osage named for an early settler in Bacon T. CZP, II, n. 385; HVH, 711

Miller School (Bates)
For Mr. Alf Miller, a local figure.
SSR

Miller School (Henry) (Hickory) (Vernon) Named for local figures. SSR Mill Sap Creek (Bates) Tributary of Mormon Creek, rises in Mound T., flow: NE, named for a man Millsap, who was an early settler before the Civil War. JNA Milo (Vernon) Station on the Lexington and Southern R.R. division of the Mo. Pac. R.R. in NW Drywood T., laid out by J. L. Samples, October 4, 1881; named for Milo Main, an old resident of that locality. HVH Milo School (Vernon) For the town. SSR Mine Creek (Bates) Tributary of the Marais des Cygnes from Kansas into Walnut T., named for the coal uncovered by the constant washing of the stream and left exposed so people could walk along its banks and pick it up. RPJ Mine River (St. Clair) (On Pike's map, Mire Creek; later Little Monegan or Monegau or Monegaw) Earliest name of a tributary of the Osage in Pike's Journal (perhaps an error). CZP Mingo Creek (Bates) Tributary of Grand River, located in central Shawnee T., named for a tribe of Indians who lived along this stream. The Mingos were a detached band of

Iroquois who came from Ohio or Kansas in 1831 settling on the Neosho River, whence they went to Indian Territory in 1867. HCB, 760; HHAI Mingo School (Bates) For the stream. SSR Mingo Township (Bates) In NE Bates, named for the creek. AHB, 261 Minnow Branch (Benton) Rises in NW Buffalo T., Morgan County, flows into Cole T., Benton and joins Buffalo Creek. Minnows for bait were netted here. LTS Minor Creek (Henry) Tributary of Big Tebo in Deer Creek T., named for a man who owned the land on the creek in an early day. HS Minson Creek (Henry) A tributary of Deepwater Creek in SC Osage T., named for an early settler near the stream. HHSC, 467 Mission Branch (Bates) Rises in Pleasant Gap T., empties into the Marais des Cygnes in Prairie T. Named for old Harmony Mission by the old settlers. AHB, 317 Mission Branch School (Bates) For the stream. SSR

152

3

1.

Missouri Pacific Railroad (Benton) A branch line comes from Sedalia into Benton, through Mora, Cole Camp, Lincoln, Schuyler, and Warsaw. Thir R.R. incorporated on March 12, 1849. The Warsaw branch was incorporated February 24, 1853. LAM, 1852-3 Mitchell School (Cedar) For a local family. SSR Mobley School (Vernon) For Judge H. P. Mobley, a local figure. SSR Moffatt School (Henry) For a local figure. SSR Mokan (Bates) Town on the Mo.-Kansas line in Walnut T., named for the two states. Mollie (Cedar) (P.O. of the trading point Jaketown) Submitted to the Postal Department by Jake Dixon of Jaketown; named for a female member of his family. JAG Monegaw Post Office (St. Clair) On a hill near the present Monegaw City., named by Mr. Alton for the Springs. Moved to Monegaw City. SAH Monegaw Cave (St. Clair) One half mile from Monegaw Springs in Chalk Level 1., named for the springs. HHSC, 1030

153

N

.1

Ē

Monegaw City (St. Clair) In central St. Clair, begun by Mr. Houck before 1856; named for the springs. HHSC, 1030 Monegaw Mills (St. Clair) On Reids Creek, erected 1857, disappeared during the war. Named for location. HHSC, 1021 Monegaw School (St. Clair) For the town. SSR Monegaw Springs (St. Clair) (earlier Stinking Waters) Given for a famous Indian chief of legend, meaning "owner of such money." The legend told of Spanish silver hidden in a cave. When the Spaniards went to retrieve it, they were attacked by Indians and all but one died. But Monegaw aided one before he died and the Spaniard told him where the silver was stashed. The chief got hold of it and bought horses and a wife. No documentation of a chief of this name outside of accounts of the legend. HHM, 1, 250-3; HHSC, 1027; TOC, 25; VD Moneteith (Bates) (earlier Feely Junction) Given by the R.R. WHA Montevallo (Vernon) (earlier Old Montevallo)  $1\frac{1}{2}$  m. SE of the old town which was destroyed in the war. The present town was platted by Samuel Manatt,

Nov. 27, 1881, and the old name was kept.

HMH. 810

154

```
Montevallo Academy (Vernon)
     Chartered by a special act of the Legislature, Dec.
     12, 1855, named for the town and destroyed with the
     town.
     HVH, 858
Montevallo School (Vernon)
     For the town.
     SSR
Montevallo Township (Vernon)
     In SE Vernon and organized in 1855, named for the
     town.
     HVH, 851
Montgomery Branch (Hickory)
     In central Wheatland T., flowing NW into Montgomery
     T., emptying into the Little Pomme de Terre; named
     for the township.
    GHH, 206
Montgomery School (Bates) (Cedar)
     For a local figure.
     SSP.
Montgomery Township (Benton) (Hickory)
     Organized in 1835, comprising all of Tom and Alexander
     Townships, W Fristoe and NW Hickory County, running
     out beyond Quincy. In 1838 it lost all its Benton
    County territory to the newly formed Alexander T.,
     retained that in Hickory County, named for Judge
     Joseph C. Montgomery, then on the county court bench.
     Became one of the first T. in Hickory County in 1845.
    LHB, 24
Montrose (Henry)
     Town on the M.K. & T. R.R. laid out in 1871 in E
     Deepwater T. Three possible origins of the name:
```

1) the mound S of town was covered with wild roses; 2) named for Mrs. Joseph Patton, whose name was Rose; 3) named after the Count of Montrose, hero of a novel that Mrs. Patton was reading. HHSC, 409 Montrose Cumberland Presbyterian Church (Henry) (earlier Stone Chapel, then Camp Branch Church) Montrose School (Bates) (Henry) The one in Bates perhaps for one of Walter Scott's heroes. SSR Moon Lake (Vernon) In NW Flue Mound T., named for its shape. MJ Moore's Branch (Vernon) In S Coal T., named for a settler who lived on its head waters in Kansas. HVH. 562 Moore School (Henry) (St. Clair) For local figures. SSR Mora (Benton) In N Williams T., near the border of Pettis County, platted by the Mo. Pac. R.R. in 1882 as a flag stop on the R.R. The name is Spanish for raspberry and was perhaps brought back from the SW after the Mexican War. GHB, 492, 512 Mora School (Penton) School in N Williams T. named for the village. SSR

```
Morgan School (Hickory)
     EC Stark T., named for an early family who settled
     there.
     EIM
Mormon Fork Creek (Bates)
     Tributary of Grand River named for the Mormons who
     were driven out of Jackson County in 1833 and made a
     settlement on this creek.
     AHB, 264
Morris Place (Vernon)
     Laura V. Morris of St. Charles County, February 14,
     1889 gave land that lies N of the Lexington and
     Southern R.R. for a subdivision to be known as
     Morris Place.
     PBV, 4, 16
Moss School (Vernon)
     For Mr. M. J. Moss, a local figure.
     SSR
Mossy Creek (Benton)
     N Union T., running N into the Osage R., near Duroc.
     Named for the marshy boggy condition of the land
     adjoining the creek.
     VAL
Mossy School (Benton)
     N Union T., named for the creek.
     SSR
Motley School (St. Clair) (2)
     For J. D. Motley, a local figure, and Pink Motley,
     a local figure.
     SSR
```

I

ł

```
Mound Branch (Bates)
     Tributary of the Miami in the NW Lone Oak T., named
     for the mounds nearby.
     HCB, 760
Mound Lake (Bates)
     In SE New Home T., named for the mound nearby.
     BMW
Mound School (Henry) (St. Clair)
     For the situation.
     SSR
Mounds Post Office (Vernon)
     Near Bronaugh, named for location near three or four
     mounds.
     HAL
Mound Springs (Henry)
     In S Lessville T., named for the soft mushy substance
     built up into a mound by deposits from the springs.
     WS
Mound Springs School (Henry)
     From the springs.
     SSR
Mound Township (Bates)
     In NC Bates, named for a series of mounds throughout
     the T.
     AHB, 268
Mound Valley School (Bates) (Vernon)
     For situation.
     SSR
Moundville (Verson)
     ME Moundville T., laid out by Harvey Karnes on the
```

E:

8th of March 1860 and named for the natural mound on which it was situated. HVH, 789 Moundville School (Vernon) For the town. SSR Moundville Township (Vernon) Organized March 6, 1867 on petition of Harvey Karnes and others and named after the town. HVH, 785 Mountain Grove School (Cedar) For the town. SSR Mountain View (Benton) P.O. established as Mount View in 1853, changed to Mountain View in 1862, now extinct. Named for situation. SC Benton, settlement just ½ m. from Hickory County line. A Mt. View is also shown in Hickory County ½ m. S of the county line. GHB, 512; NMM Mt. Carmel Church (Henry) In Dav<sub>+</sub>s T., built by the Presbyterians in 1860. Biblical name. BIB, Jos. 19:26 Mt. Carmel M.E. Church (Bates) In Charlotte T., organized in 1875, for Biblical mountain where Elijah triumphed over the prophets of Baal. LIB, I Kings 18:19 Mt. Carmel School (Henry) From the church . SSP

159

)

٩

.

Mt. Enon School (Cedar) From a church or the Bible. SSR Mt. Enterprise (Cedar) 10 m. S & SW of Stockton near the site of White House which was completely destroyed in the Civil War. СМо, 127-8 Mt. Hebron Baptist Church (Vernon) In Virgil T., organized in 1868. Biblical. BIB, Jos. 15:54 Mount Heerman School (Benton) SE Alexander T., misspelling of Biblical Mount Hermon, conjectured site of the transfiguration. Perhaps mistaken for the Heerman family, long time residents. Mount Home School (Benton) School in SW Tom T., named for its location on a large hill. JRB Mount Hope Baptist Church (Henry) In Davis T., named for its situation on mound. HHSC, 487 Mount Hope School (Benton) School in N part of Alexander T., an ideal name. SSR Mount Hulda (Benton) Town in N Cole T., P.O. established 1903-17 under name of Hulda, changed to Mount Hulda in 1918. Origin uncertair. Mount Langdon (Cedar) Trading point & m. SW of Pleasant View near a mill on Cedar Creek. Origin unknown.

Mount Lasca School (Benton) NE Alexander T., named for its location. SSR Mount Olive School (Cedar) (St. Clair) From Bible or a church. SSR Mt. Olivet Church (Benton) (Henry) (St. Clair) A mountain near Jerusalem, site of Christ's ascension. BIB, Acts 1:9-12 Mt. Pleasant Church (Benton) M.E. church formerly called Poplar Bluff Church, taking its name from the schoolhouse of that name. Descriptive. Mount Pleasant Church (Henry) (later Urich Baptist Church) SW corner of Bogard T., on Knob Creek, on a mound. Mt. Pleasant Township (Bates) In central Bates, for its stately location. AHB, 273 Mount Taber Christian Church (St. Clair) 1882 in Taber T., a Biblical name; however, in the Bible it is spelled Tabor. BIB, Judges 4:6 Mount Vernon M.E. Church South (Vernon) In Clear Creek T., organized about 1861 on land given by Benjamin Snodgrass, probably named for the home of George Washington. SMS; VH, II, 553 Mt. Vernon School (Bates) A borrowed name from a state (Virginia). SSR

Mt. Victory School (St. Clair) Collins T., named by Mr. Wiegand for the victory won over the hill on which it stands. SSR Mount View (Benton) See Mountain View. Mount View School (Benton) SW Fristoe T., named from the P.O. SSR Mt. Zion Baptist Church (Henry) Organized at Huntingdale in 1855, a Biblical name. BIB, II Sem 5:6; HHSC, 433 Mount Zion Church (Henry) Cumberland Presbyterian Church organized in 1855 by Rev. Fines Washington in Windsor T., a familiar Bible name. BIB, I Kings 8:1; II Kings 19:18; HHSC, 393 Mt. Zion M.E. Church (Henry) S part of Osage T., organized about 1850, Biblical (above). HHSC, 466 Mt. Zion Post Office (Henry) Osage T., named for the church. MTP, PG Moxley Chapel (Benton) M.E. church, S, 1 m. N of Warsaw, built in 1882, named for an early settler who gave the land for the church. GHB, 517 Muddy Creek (St. Clair) Tributary of Osage in N St. Clair, named for its

mudiness. CZP, n. 386; HHSC, 889 Mulberry Branch (Bates) Tributary of the Marais des Cygnes located in NW West Point T., named for mulberry trees that grew along its bank. HCB, 760 Mulberry School (Bates) For the town or P.O. SSR Mulberry School (Hickory) In Cross Timbers T., in NE corner of the county, named for its location in a mulberry grove. EIM; JOT Mule Creek (Cedar) See Alice in Benton T. CMo, 127-8 Mulberry Creek (Vernon) Tributary of Pea Branch and named for the mulberry trees growing along its banks. HVH, 851 Mulberry Post Office (Bates) Office and town established in 1867 on the creek for which it was named. AHB, 275 Myers School (Hickory) N Wheatland T., named for a landowner on whose land the school was built. Discontinued. EIM

163

E i

Į.

N. & M. Connection (Vernon) (later Nassau Junction) First name of a junction on a lane of the M.K. & T. R.R. built in 1886 from here to Coffeyville. SE of Nevada, named for the Nevada and Minden Connection. Nash School (Vernon) For Mr. George Nash, a local figure. SSR Nassau Junction (Vernon) (earlier N. & M. Connection) Given by A.S. Blodgett, chief engineer in building the Nevada and Minden R.R. in 1886, adopted 1895, probably for Nassau, N.Y. JBJ; FEG National School (Benton) In S Tom T., an ideal name. SSR; JRB Nay (Benton) Central part of Williams T., a family name. VAL Needmore (Cedar) Name of a store 3 m. NE of Cane Hill, established about 1900 and named by a local joker as a pleasant criticism of the small amount of goods in stock. GH; JAG Nelson Creek (Henry) Tributary of Little Tebo Creek in SE Deer Creek T., named for a man who settled on the banks of the stream in early days. HHSC, 483; 15 Nemo (Hickory) P.O. 1895-6, 1900-10 in N Green T., 7 m. SE of Hermitage at the crossing of the Warsaw and Polivar

Road. Probably for Captain Nemo of Jules Verne's tremendously popular, <u>Twenty Thousand Leagues Under</u> <u>the Sea</u>. Local people believe the name is an outgrowth of the U. S. Postal Department's encouragement to choose short names, and they believe the name to mean "little." HHi, 62

Nemo School (Hickory) Named for the town. SSR

Nevada (Vernon) (earlier Hog Eye; then Nevada City) Shortening of Nevada City, adopted by order of first incorporation, March 3, 1869. The town is always pronounced Nevada while the state name is pronounced Nevada. The postal officials are credited (?) with picking this pronounciation. HVH, 606

Nevada City (Vernon) (earlier Nevada)

Given by Col. Hunter who had spent some years in California and suggested calling it after the county seat of Nevada County, California; given when the town was laid out by John W. Boyd of Jasper and Abram Cassel of Cass on Oct. 1, 1855. Nevada County, Calif. was the heart of the Mother Lode Country, where quartz gold mining and vein mining first replaced the hydraulic and placer techniques. This industrial mining introduced a new scale into the gold fields and many of the small independents left or became employees. Some returned to Missouri. HVH, 606

Nevada School (Vernon) For the town. SSR New Covington (Henry) (later Harvey; also Garland) Named for Bill Covington but changed to Harvey a tramonths later because there was another town on the R.R. by that name. JSB New Harmony School (Henry) (Vernon) Ideal name. SSR New Haven School (Hickory) Central Stark T., on the former location of Highway 65, named because it was a "new haven" or safe place. EIM; JPD New Home (Bates) Village in SW New Home T., laid out in 1869 and named for the residence of Col. Samuel F. Hawkins, whose wife named their home, "New Home." HCB, 892 New Home School (Bates) For the town. SSR New Home Township (Bates) In SW Bates, named for the town, organized out of Walnut T., Feb. 1872. AHB, 278 New Piper (Henry) N of Piper on Highway K. New Tiffin (St. Clair) (earlier Old Tiffin; also Whitley) When the P.O. at Old Tiffin was moved to Whitley in

1891, the post office officials refused to grant the office because there was another just two miles away; the people got the post office at Tiffin moved to the site of Whitley.

 $\mathbf{PG}$ 

L

New Town (Benton) See Bledsoe's Landing.

Nigger Creek (Benton)

E Lindsey T., running S into the Osage, named for the number of dark colored boulders, called "niggerheads" found in the bed of the stream.

Nigger Springs (Benton)

See Free Nigger Springs.

Noah Post Office (Henry) (also see Germantown) NC Deepwater T., at Germantown. Chosen for brevity of the name and also for the father of the only family saved at the deluge. BIB, Gen. 5:28-32; JJC

Nobby (Benton)

Village in E Union T., where a P.O. was twice established, 1886-88 and 1899-1910. Originally spelled Knobby but simplified in the 1910 Postal Guide; from nearby Knobby Creek.

MHR; 10:197-213; PG

Norris School (Henry) For the town. SSF

North Munder School (Dates) For the stream. SSR

```
Norris (Henry) (earlier Norris Forks)
     Shortened through usage, then adopted officially.
     HHSC, 446
Norris Fork (Henry)
     Tributary of Big Creek, named in memory of William
     Norris who settled on this stream in Henry in 1831.
     HHSC, 569
Norrisfork (Henry)
     So called, one word, a settlement before the Civil War.
     NMM, 1860
Norris Forks (Henry) (later Norris)
     Central Big Creek T., founded in 1875 and named for
     the stream. Later shortened to Norris.
     HHSC, 446
Norris School (Henry)
     For the town.
     SSR
North Muddy School (Bates)
     For the stream.
     SSR
North Dell School (Benton)
     Central Fristoe T., named for its location N of Dell.
     SSR
North Double Branch (Bates)
     Tributary of Double Branch in NW Pleasant Gap T.,
     named for its being a N tributary of Double Branch R.
     BMW
North Fairfield School (Benton)
     N White T., named to distinguish it from Fairfield
     School in Alexander T.
     JRB
```

N

North Indian Creek (Benton) See Williams Creek. North Pleasant Hill School (Benton) NW White T., named to distinguish it from South Pleasant Hill School. SSR North Post Office (Henry) In Clinton T., on the K.C., Ft. Scott and Memphis R.R. established when the R.R. was built and named for a man who came in from the east to operate the mines. PG North Star School (Benton) W Union T., an emblematic name. EJH Northville Post Office (St. Clair) GG Noyles Creek (Benton) See Hogles Creek. Nyhart Post Office (Bates) Named for Noah Nyhart, pioneer citizen of Bates. BCD Nyhart School (Bates) For the town. SSR Oakdale School (Henry) (Vernon) For the flora. SSR Oak Grove Baptist Church (Vernon) Organized Dec. 20, 1885 in Clear Creek T. and named for its situation. VH, 11, 553

)

I

ŝ

.)

Oak Grove School (Bates-2) (Benton) (Henry) (St. Clair-2) (Vernon) For flora. SSR Oak Hunter Hollow (Benton) N Union T., leading E into Big Deer Creek, named for the oak trees, noted for its number of oak hunters (squirrels) and their homes. Oakland School (Henry) For flora. SSR Oak Ridge School (St. Clair) (Vernon) SSR Ohio Post Office (St. Clair) 1<sup>1</sup>/<sub>2</sub> m. W of its present location, this P.O. was first established in 1878 and named by settlers from Ohio who came about 1870. HHSC, 1023 Ohio School (St. Clair) For the town. SSR Old Harmony Mission Road (earlier Osage Trail) Located March 7, 1835 and named for the Mission. LHB, 15 Old Indian Trail Pan S to 3 in a NW course entering Johnson SE of Warrensburg, thence N toward Lexington on the Mo. Diver, the trail ran S to the Osage near where Warsaw new stander. First used by Indians. CHJ, 73

170

Old Ionia (Benton) See Ionia.

Old Montevallo (Vernon) (later Montevallo)

1½ m. NW of present town of Montevallo, founded by William Withers in 1850 and named by Mr. German, a scholar, from two Spanish words, monte and vallo, meaning a combination of hill and valley. HVH, 857

Old Papinsville Road (earlier Osage Warpath) Given for the town.

Old Road (Benton) (also Old Military Road)

Cut out by U. S. Government by act of March 7, 1835 for military purposes through Boonville, Springfield, and Fayetteville, Arkansas to Fort Smith. A principle line of communication from the Missouri River to Arkansas, Louisiana and Texas, it ran through Benton County, crossing the Osage at Warsaw. LHB, 15

Old Shawnee Town (Benton)

Extinct village on Shawnee Bend, just west of where the Grand empties into the Osage, on the right bank of the Osage River. Named for the Big Shawnee Indian village once on this spot. HMM

Old Tiffin (St. Clair) (New Tiffin, also Pape)

First name of a town in Speedwell T., 2 m. NW of New Tiffin surveyed and platted in April 1878 by Ralph C. Bowles; the name was given to the activement during the Civil war by the settlers free were for Tiffin, which Later the P.O. was moved to Whirley. Still later a P.O. called Hape war errors lished here. MHSC, 1070

Old Town (Benton) Fristoe Town. Old Town Branch (Vernon) Tributary of the Marmaton River, rises in E Washington T., flows into Osage T., where it gets its name dread the old town of the Osage Indians, at one time located at the mouth of this stream. HV, II, 676; HVH, 484 Old Walnut School (Bates) For the town. SSR Old Zora See Zola. Olive Branch Baptist Church (Vernon) Organized soon after the war in Henry T. Named either for the olive leaf carried back to Noah's Ark (Gen. 8:10) or for the emblem of peace used in the Bible. BIB, Neh. 8:15; Zech. 3:8; 4:12; Jer. 11:16 Olive Branch School (Bates) In Charlotte T., named for the emblem of peace. Above Olive Branch School (Benton) In SE Union T. Above Olive Point School (Hickory) Baptist Church in E Stark T. EIM Olive School (Bates) Emblematic name. SSR

Olympia (Cedar) (earlier Hayattsville) Hyatt, the store keeper submitted names to the post office in 1895 and of the list the Department selected Olympia, probably for one of the other four U. S. towns named Olympia. JLOmer (Cedar) (earlier Whitehare) About 1880 the name was changed by the Post Office to shorter name. Probably the Christian name of someone in the neighborhood. Opossum Branch (Bates) (spelled Possum also) Tributary of Miami T. in N Lone Oak T., named for the animal. Orchard Grove School (Bates) For the flora. SSR Orion Post Office (St. Clair) In Monegaw T., started in May 1871, extinct when Ohio P.O. set up in 1878. HHSC Orr School (Benton) School in Central Lindsey T., named for a landowner in the district. JRE Osage (Benton) See Bledsoe's Landing. Osage River (Benton, St. Clair, Vernon) One of the earliest places named in Missouri, called "Riviero Ouschage" by Du Tisne in 1719. Named by the French for the Indian tribe. But earlier, the Spaniard, Coronado spoke of the "Haxa" or "Hayas"

at this place. According to Long, the name came from the Indian name Wa ca se or Waw sash e or Wass ash sha. Marquette spelled it "Ouchage" and "Autre scha." On Franquelin's map it was spelled "Zages," and spelled "Huzzas," "Ous" and "Wawhas" by Andrei Penicaut. Perhaps it meant strong, referring to the impressive size of the Indians. Bradbury said few of them were under six feet tall. Houck claimed the meaning of the original Wacase was merely "men" or "people," and Matthews supports this. At the time of Pere Marquette's journey (1673), these Indians were close to the mouth of the Missouri. The French got their word for "people" or "man" confused with the more particular name for the tribe which meant to them, "Children of the Middle Waters." Hodge says the name Osage was a corruption of the native Wazhazhe. "The waters of the Osage sometimes in the year are almost blue and the river by some people is called the Rhine of Missouri."

PM; TL, 273; ISH; O; HVH, 94; CZP, II, 370; AHB, 47; HHM, I, 177-9; SCD, 1/30/13

Osage School (Bates) (St. Clair)

For the river. SSR

Osage Township (Bates)

S Bates, named for the river. Organized in May 1870 out of Lone Oak T. ABF, 285

Osage Township (Heery)

SE Herry, organized in 1873 out of Springfield T. was created in 1873. In 1858 Osage T. was created and included in Failview T. For the river. HESC, 462

In W St. Clair, organized about 1890 out of Monegaw and Tabor T.

Osage Township (Vernon)

Organized in 1855 and named for the tribe of Indeas who had their villages in this township at one time. HV, II, 647; HVH, 381

Osage Trace

Trail extending from the Osage Village through Vernon, St. Clair, Cedar, Polk, Greene, Stone, and Taney Counties, Missouri, named for the Osage Indians. HHM, I, 226

Osage Trail (later Old Harmony Mission Road) From Osage Village through St. Clair, Benton, Pettis, Saline to the Missouri River used by the Indians. HHM, I, 226

Osage Valley Highway (Henry and St. Clair)

The first state highway constructed from K.C. to Springfield, it crossed the Osage at the Crow Island Bridge near Osceola, and was built across the several counties mostly by subscriptions and donations of work by citizens. Dedicated August 24, 1916. SCD, 1915-16

Osage Valley and Southern Kansas R.R. (Benton) (also Osage Valley, SW and Kansas R.R.) Incorporated Nov. 21, 1857, it was to run from Jefferson City toward Emporia, Kansas running through Benton, Henry and Bates. Work began in 1870 along the line toward Warsaw, but the enterprise collapsed. GHB, 520 Osage Warpath

Now the Old Papinsville Road. Name for the old Harmony Mission road as it ran south toward Arkansas. HHM, I, 226

Osateka Spring (Vernon) (Radio Springs)

Near Nevada, named by Mr. West who said he was guided by an Indian spirit to this location.

Osceola (St. Clair) (earlier "Crossing of the Osage at Crow and Crutchfield")

Given in honor of the celebrated Indian chief of that name, shortly after 1836. Laid out 1839. "In full view of the river, bluffs, hills, valleys and forests having a natural drainage which many great cities might well covet." "The Queen City of the Osage," before the Civil War.

CZP, II, 382n; HHSC, 982; SCD, 5/6/11

Osceola School (St. Clair)

For the town.

Osceola Township (St. Clair)

E St. Clair, organized in 1841 and named for the town. HHSC, 976

Osiris (Cedar)

Established in 1900 by J. M. Biddy who submitted names and got a post office in 1902. He picked the name from Egyptian mythology, the god of light, health and agriculture. AMW

Otter Creek (Henry)

Tributary of Osage River in Osage T., named for the large number of otters in this section.

Ovid (Bates) A coal chute located in SW Lone Oak T., named for Ovid Miller, owner of the land. HA Ovid School (Bates) For the town. SSR Owen's Mill (Cedar) (earlier Akard) Built about 1870, the importance of the mill caused people to cease using the name Akard and call it Owen's Mill for the name of the man who built and operated it. JAG; GH Owsley School (Hickory) W of Mulberry School, named for an early landowner. EIM Oyer (St. Clair) Central Roscoe T., named for William Oyer, owner of a store there and postmaster. PG Ozark Mountains Combination of two French words "aux arcs," arcs was short for Arkansas, the tribe of Indians originally occupying the region, so the name means "the mountains in the Arkansas country." Some locals claim the name is a combination of the names of two Indian tribes, the Osage and the Arkansas, but this is unlikely. Ouchita as in Ozark-Ouchita bears some resemblance to one spelling of the Osage, Ouchage, by Marquette and there may be some parallel evolution here. Another interpretation that takes the name from "Aux Arcs" claims that it means "at the

(country or place) of the Arkansas." The Quapaw Indians after moving West were known as Les Arcs in the typical French style of abbreviation. Aux arcs, was then a reference to their place and was mistaken by the English for one word and spelled Ozark. Father Gravier in the Jesuit Relations writes: "It is called by the Illinois and the Oumiamis the river of the Arkansas because the Arkansas formerly dwelt on it." The name of the mountains would then have come from the river which was called "Arkansas" for the Indians dwelling there.

E, IV, 338

Pacetown (Cedar) (nicknamed Pepperville, Sandridge, and Smackout) Named for Ike Pace who established a store there in

1904.

AMW; GWB

Packard (Hickory)

P.O. 1892, 1901, 1902, unidentified. PG

Palm Grove (Henry) Old log cabin belonging to Mr. Palm in winter of 1838-9 in Bethlehem T. HHSC, 486

Palm School (Henry)

For a local figure.

Palopinto (Benton)

P.O. 1876-1904 in S White T., a trading post of some inductance in 1889. Spanish name meaning stained timber, probably borrowed from the E Texas river and county of the same name. The name probably was brought back from the SW by men of Capt. John

Holloway's Benton County militia company that marched across the plains in the summer of 1846 under General Sterling Price to New Mexico. In 1889 there were still five members of this expedition living in the county. Other Missouri place names owing their origins to this period and experience with Latin contact include: Mexico, Taos, Brazito, El Dorado, Oronogo, Lima, Callao, Valparaiso, Bolivar, Nevada. Before 1896 the name was written with two words, but this was contracted and combined to Palopinto. GHB, 492; 512

Panama (Vernon) (earlier Beford; then Handley) Given by the Central Coal and Coke Company about 1882 for the interest in the Panama Canal at that time. HV, II, 658

Panama School (Vernon) For the town.

Panther School (Bates) (also Painter)

Tributary of the Osage River in SE Hudson T., named for panthers in the vicinity or for a panther killed near the stream. Painter may be in accordance with the customary pronounciation of the name of the animal in pioneer days. ANB, 282; CZP, II, 385 n

Pape (St. Clair) (also Old miffin)
P.O. on the site of Old Tiffin, named for Gideon
Pape (see Pape's Mill) in July 1876.
HESC, 1070

Pape's Mill (St. Clair)

NE Speedwell T., named for Gideon Pape who owned the land and built the mill about 1876. FHEC, 1970 Papinsville (Bates) (also spelled Papinville) Town 3 m from Harmony Mission on the Marais des Cygnes River, laid out April 1847, named for Melincourt Papin, a Frenchman and Indian trader. Became county seat in 1848. HHSC, 930; CZP, II, 385n. Papinsville School (Bates) For the town. SSR Parker School (Cedar) Local family name. SSR Parkerville (Bates) Town laid out June 29, 1857 on land granted by Wiley Parker for whom it was named in East Boot T., now extinct. HCE, 805 Park Grove School (St. Clair) From the town. SSR Parks School (St. Clair) For Mr. Solemon Parks, a local figure. SSR Parks Grove P.G. (St. Clair) Town and office in Butler T., laid out in 1870 on land granted by Jim Parks, for whom it was named. PGParks Settlument (Benry) In Leesville T., started in 1833 and named for the Parks family that came from Lincoln County, Kentucky in Alcout 1830. EH3C, 92

11

Pashaw (Vernon) Town in Virgil T., named for its location on Peshaw Creek. Probably a variant spelling of the Indian name. VH, II, 672 Passaic (Bates) Town on the Mo. Pac. R.R. laid out by Charles S. Conklin July 14, 1891 and named for the town of the same name in New Jersey. AHB, 268; BCD, 5/18/16 Passaic School (Bates) For the town. SSR Passo (Bent, n) P.O. 1899-1908 in N Lindsey T. The town is much older, going back to the period shortly after the Mexican War and is probably, like Mora and Palopinto, a name brought back with Holloway's Company. It signifies the pass or gap or passage and the extra "s" was added to the Spanish "paso" to preserve the Spanish hissing "s" sound. CCD Patrick (Henry) NC Henry, doubtless a personal name or the Christian name of Patrick Henry for whom the county was named. HESC Patty School (Bates) For Mr. J. M. Patty, a local figure. SSR Payntersville (Garlier Bear Creek) In bonor of a popular merchant, Charles W. Paynter.

181

1

Pea Branch (Vernon)

Tributary of McCarty Creek in NW Montevallo T., named for wild peas that grew along its banks. HVH, 851

Peal Bend (Benton) For settler.

3

-

Peal Bend School (Benton)
 School in S Tom T., named for its location on a bend
 of the Osage and for the Peal family.
 SSR

Pecan Branch (Bates)

Tributary of the Marais des Cygnes located in SW Mt. Pleasant T., named for pecan trees growing along its banks. WRM

Peelor Springs (Henry)

Iron spring in Bethlehem T., located on M.S. Peelor's farm. Mr. Peelor settled here about 1840 from North Calolina and died in 1884. HH, 173

Peel Tree (Benton) See Ionia.

People's Ferry (Benton)

Crosses the Osage at Warsaw, established in 1887 by a corporation and was so called to distinguish it from other ferries that had been owned by individuals. GHB, 505

Peoria Post Office (Bates)

Begun 1867, discontinued after 1870. The name must be connected in some way with the famous Peoria Tribe of Indians for whom towns in Illinois are named. PG

```
Pepperville (See Pacetown)
Persimmon Creek (Benton)
     A fork of Flat Creek rising in Benton and flowing NE
     into Pettis, perhaps Lake Creek on more recent maps,
     named for the familiar tree.
     GHB, 456
Peru (Bates)
     Settlement in Lone Oak T., named by C. C. Blankenbaker
     for an office planned but never established on the
     site before the war. The name may be from the South
     American country (see Lima School).
     AHB, 280
Peru School (Bates)
     For the town.
     SSR
Peshaw (Vernon) (also Beshaw; later Clear Creek)
     First name of a creek rising in Barton and running
     through NE Vernon, past NW corner of Cedar and
     through St. Clair, emptying into Grand River. An
     Indian name with uncertain meaning; called Beshaw
     by Coues.
     HVH, 842; CZP, II 385n.
Peter Creek (Bates)
     Tributary of the Grand River in central Mingo T.,
     named for Peter Ewing, early settler in this section.
     HCB, 849
Petersburgh (Henry) (earlier Carrsville)
     Given in 1886 for Peter Lane who had a store there.
     Lane came from Ohio in 1842.
     HHSC, 705
```

183

1

1

ľ.

6

Phillips School (Vernon) For Jack Phillips, a local figure. SSR Phillips School (Vernon) See Greasy Nation. SSR Picnic Hollow (Benton) NE Union T., leading NW into Big Deer Creek near Hastain, named for its being a favorite retreat for Fourth of July picnics. JRB Pierce School (Benton) Central White T., a family name. JRB Pine (none in the region) There are dozens of Missouri place names with pine as root--Pine Bluff, Pine City, Pine Creek, Pinedale, Pine Flat, Pine Grove, Pine Hill, Pine Hollow, Pine Knott, Pine Lawn, Ridge, Log, Mountain, Run, etc .-but there are no Pine names in the upper Osage valley. Piper (Henry) (earlie: Como; then Grange Hall) Adopted in 1891 for Bob Piper, owner of the land where the office was built. PG Piper School (Henry) See Grange Hall. SSR Pittsburch (Hickory) P.O. since 1867 in 3 Green "., named for the Pitts family, early settlers. Suffix added in honor of the Pennsylvania city. The Pitts family came from

near Vicksburg, Miss. in 1845 and shortly relocated in Hermitage; for some time the place was called "deserted village." MHR, 11:173; HHi, 62-3; GHH, 252

Pittsburgh School (Hickory)

Central Pittsburgh, named for the village. SSR

Plain View School (Bates) Name of approbation. SSR

4

Plain View School (Benton) School in W Williams T., descriptive of location. SSR

Plainville, U. S. A. (Hickory) (see Wheatland)

Phoney name for Wheatland given by James West (phoney name for Carl Withers) to disguise the identity of the town which was the setting for his anthropological study of "a small contemporary American rural community." The identity is only thinly disguised: "... southern midwest ... not over 1,000 inhabitants ... still lively trading and social center ... a community which had the fewest possible economic and social factors which might complicate the problem under scrutiny ... Protestant ... as 'level' as possible socially and economically ... on a flinty detour through Woodland County ... the county seat six miles away ... a book-length History of Woodland County, published in 1907 .... Plainville ... rests hear the edge of a little prairie ... the deographical center of Woodland County, which covers an area of slightly over 400 square miles ... 6,500 people of Woodland County ... population of Plainville is 275,

that of the county seat, Discovery, five miles east, is 250 ... Discovery is ... on the Apple River ... Stanton, eleven miles west, has 450 inhabitants ... "X," a county seat of 1,000 inhabitants, situated thirty miles north of Plainville ... "Y," another county seat, about the same distance south ... Larger town, a regional metropolis of 60,000 people, in the hills seventy miles south ... Metropolis is northward 135 miles ... the settlers themselves came mostly from the hills of Kentucky and Tennessee. JW

Pleasant Gap (Bates)

Town in Pleasant Gap T., settled about 1840, laid out by Joseph Smith who named it for its pleasant situation in a gap between hills covered with timber. One of the two towns shown on maps in Bates County in the 1840's.

AHB, 281; M, 1849

Pleasant Gap School (Bates) For the town.


SSR

Pleasant Gap Township (Bates)

SE Bates, named for the town, organized prior to 1861. AHB, 280

Pleasant Green School (Benton) WC Union T., named descriptively. JRB

Pleasant Grove Baptist Church (Henry) (later First Baptist Church of Windsor) Organized 1353, in 1867 removed to Windsor and named as above. Originally named for its location in a





.

MICROCOPY RESOLUTION TEST CHART NATIONAL BUREAU OF STANDARDS-1963-A

grove of oaks. HHSC, 389 Pleasant Grove Baptist Church (St. Clair) W Roscoe T., for its location. HHSC, 1062 Pleasant Grove School (Benton) (St. Clair) For situation. SSR Pleasant Hill (Hickory) N edge of Wheatland, named for its location. EIM Pleasant Hill Church (St. Clair) In Doyal T., organized in 1852 and named by the members for its location. HHSC Pleasant Hill School (Benton) (St. Clair-2) For situation. SSR Pleasant Plain School (Vernon) For situation. SSR Pleasant Ridge School (Bates, Cedar, Henry, Hickory, Vernon) For situation. SSR Pleasant Run Branch (Vernon) 1 m. N of Sheldon, flows NW into Little Drywood, named because along its course the sandstone forms cosy grottos, and with trees and bushes, presents delightful retreats and pleasant seats. HVH, 812

187

6

L

Pleasant Run Post Office (Vernon) Established in 1867 close to the stream for which it was named. Discontinued, 1870. VH, II, 510 Pleasant Site Post Office (St. Clair) Descriptive name. Settlement in 1850's. NMM, 1860; GG Pleasant Springs (St. Clair) For the church. Pleasant Springs Baptist Church (St. Clair) Organized in 1847 3 m. W of Roscoe, named for its location near a small spring. HHSC, 1065 Pleasant Valley (Vernon) (later Metz) Town on Reed's Branch N of the Osage, descriptive. Renamed because another town in the state had the name. VH, II, 606 Pleasant Valley School (Henry, Bates, Hickory, St. Clair, Vernon) Approbation. SSR Pleasant View (Cedar) (earlier Zinn's Mill) First named Zinn's Mill, this trading point and post office was changed and named for its situation. WC, 422 Pleasant View School (Henry) (St. Clair) (Vernon) Approbation. SSR Plum Branch (Bates Tributary of the Miami River in the NE West Point T.,

named by early settlers for the wild plum trees growing along its banks. WRM

Plum Grove School (Henry) For the flora. SSR

ę

ľ

Polecat Creek (Cedar) Named by pioneers for the abundance of cats in early days (skunk?). JL; GWB

Pole Hollow (Benton) SE Williams T., leading into Buffalo Creek, named for the abundance of fence pole, fishing pole trees, and for the willows growing here.

Polk Township (St. Clair)

E St. Clair, organized in 1841 and named for James K. Polk, Congressman, and later president. HHSC, 1044

Pomme de Terre River (Hickory and Benton)

Rises in Greene County, flows N through Polk, Hickory and Benton and empties into the Osage in S Fristoe T., Benton. Coues says it was pronounced "Pumly Tar" by natives and Pike charted it as "Potatoe River" attempting to Anglicize it. This stream formed the division line between the Indians and the whites until 1835, officially, but lots of settlers and trappers went west of the Pomme. It was named by French fur traders, meaning "Potato River" for the cowberry, ground nut, or wild bean, probably for the Chufa (groundnut), a plant with edible tuberous roots, pinnate leaves and clusters of brownish purple fragrant flowers also called dwarf ginseng or harbinger-of-spring, or for the apios tuberosa, French word for the groundnut, given apios for the pear-shaped root, used in Indian diet and sometimes called "sagaban." This river is sometimes called the Big Pomme de Terre to distinguish it from the Little Pomme de Terre. More likely named for a plant with "ground apple" characteristics, like the groundnut, than for any plant bearing close resemblance to what we know as a potato, which was probably unknown to these French backwoodsmen for its Irishness. "... a large tributary of the Osage, runs through the county of Benton, and along its banks some of the richest lands in Missouri are found, covered with the finest timber for building fencing (with the exception of pine) that any county produces. Pomme de Terre runs a northwest course, and its waters are discharged into the Osage five miles above Bledsoe's. About twenty miles above Bledsoe's ferry, and probably in the county of Benton, there is a mill site on the Osage River ...."

JFM; CZP, II, 380; LHB, 7; GHB, 508

Poplar (Benton)

P.O. 1897-1904 in NE Linsey T., named for the poplar trees in the vicinity.

RM

Poplar Bluff Church (Benton) See Mt. Pleasant Church.

Poplar Bluff School (Benton) See Poplar School. SSR Poplar School (Benton) In E Lindsey T., formerly called Poplar Bluff School for its location among poplar trees on a bluff. GHB, 517 Portia (Vernon) Town in NE Clear Creek T., started in 1894 by Will Weaver who had a store there. A literary name from The Merchant of Venice, chosen either by the postal authorities or the people of the town. DLF Possum Trot School (Bates) See Goodin. SSR Potato River (Hickory and Benton) See Pomme de Terre River. Potter School (Cedar) Local family name. SSR Potts School (St. Clair) For a local figure. SSR Powell School (Henry) For a local figure. SSR Powers Ferry (Benton) At Warsaw, founded by Markham Fristoe and named for Ed Powers who ran the ferry. LW, 20 Powers Mill (Bates) Steam saw and grist mill erected in S Butler in 1867 and named for M. S. Powers. HCB, 860

Prairie Center School (Vernon) For situation. SSR Prairie City (Bates) Town in Prairie T., laid out by Joshua N. Durand May 2, 1858, named for its situation. BCD, 5/18/16 Prairie City School (Bates) For the town. SSR Prairie Creek (Benton) In W Fristoe T., running NW into Pomme de Terre R., named from its location of a vast prairie. Prairie Dell School (Vernon) See Willhite. SSR Prairie Flower School (Benton) NW Williams T., emblematic name. JRB Prairie Grove Baptist Church (St. Clair) In SE Jackson T., organized in April 1869, named for its location on the prairie in a little grove of timber. HHSC, 1040 Prairie Grove School (Henry) Named for the situation. SSR Prairie Grove School (Hickory) For situation. SSR

```
Prairie Hill School (St. Clair)
     For situation.
     SSR
Prairie Home School (St. Clair)
     For the situation or landscape.
     SSR
Prairie Lake (Bates)
     In Osage T., named for its location on a prairie.
Prairie Mound School (Cedar)
     Descriptive.
     SSR
Prairie Rose School (Bates)
     For the flora.
     SSR
Prairie School (St. Clair)
     For situation.
     SSR
Prairie Township (Bates)
     Located in S Bates, organized in 1870 out of Pleasant
     Gap T., and named for Prairie City.
     AHB
Prairie Union School (Vernon)
     For the situation.
     SSR
Prairie Valley School (Cedar)
     Descriptive.
     SSR
Prairie Valley School (Hickory)
     S Tyler T., in a valley in a prairie region.
     SSR; EIM
```

```
Prairie Valley School (Vernon)
     For situation.
     SSR
Prairie View School (Benton)
     NW White T. (above)
     SSR
Prairie View School (Cedar)
     For situation.
     SSR
Prairie Zion Church (Henry)
     In Bear Creek T., established by the Methodists and
     named for its location and the Biblical name.
                                                     Re-
     moved to Piper about 1891.
     BIB, I Kings 8:1; II Kings 19:31
Pres Blevins Township (Henry)
     4½ sections of land not included in either Davis or
     Honey Creek Township, given in honor of R. P. Blevins,
              ) the oldest male child born in the county.
     (1831-
     HHSC, 460
Preston (Hickory) (earlier Black Oak)
     P.O. since 1886 in W Stark T., platted by S. C.
     Howard and R. I. Robinson, December 8, 1857, named
     for the town of the same name in Wayne County, Pa.
     At the outset of the Civil War most of the citizens
     being Southern sympathizers fled south, and the
     town was for a time almost deserted. Formerly called
     Black Oak for the tree.
     MHR, 11:173
Pretty Bob Creek (Henry)
     Tributary of the Grand River, named for Bob Lawler.
     WGY
```

194

٢.

Pretty Bob Creek School (Henry) See Good Hope. SSR Prewitt (Vernon) (later Ellis) Earliest name of a town in Deerfield T., laid out July 5, 1876 by W. A. Still and later renamed Ellis. In honor of Major W. W. Prewitt, who came from Missouri River country and settled in 1857, 1 m. NW of the village of Prewitt. CPr: HVH. 523 Pryor Creek (Vernon) Tributary of the Little Osage from the N, named for William Pryor who came from Warren County to Vernon in 1834 and settled 3/4 mile from the mouth of the creek. HVH, 884 Public Swindle School (Vernon) In E Moundville Township, so named because of accusations about the building of the school. Later renamed Fairview School for the church. SSR Quarles Post Office (Henry) SE Shawnee T., named for Benjamin L. Quarles, who owned the land. Quarles was a native of Kentucky who came to Henry in 1854. HH, 204 Queen City of the Osage (St. Clair) (see Osceola) SCD, 10/5/11 Quincy (Hickory) (earlier Judy's Gap) P.O. since 1867-8 in central Montgomery T., settled near 1833 and platted by Isaac M. Cruce in 1848. Probably for President John Quincy Adams. Eighteen

other towns in the U.S. have his name. Earlier called Judy's Gap for Samuel Judy who had a blacksmith shop there and for the gap or opening near this place between two prairies, 25 Mile Prairie and Hogle Creek Prairie. MHR, 11:173 Quincy School (Hickory) Central Montgomery T., named from a town located here. SSR Racket (Benton) P.O. since 1899 in W Lindsey T. PM, 226 Racket School (Benton) W Tom T., named from the P. O. JRE Radio Springs Park (Vernon) (earlier Lake Springs Park) Given Sept. 25, 1910 when the park was purchased by Mr. West from Bloomington, Ill. Mr. West was a spiritualist and said he was guided by an Indian spirit to name it Radio. Supposedly he was influenced by radium qualities of the water. VH, I, 456 Rain River (Benton) See Hogle's Creek. Rainey Post Office (St. Clair) SW Doyal T., named for H. G. Rainey who owned land where the store and office were established. Mr. Rainey, a native of Kentucky, came to St. Clair from Indiana in 1879. RPJ

Rainey School (St. Clair) For the town. SSR Rapids de Kaw (Vernon) (later Collen's Ford) Given by the French because the Kaw Indians were in the habit of crossing the Osage at this point in the present Blue Mound T. on their hunting expeditions. HVH, 451: CZP Raymond (Benton) P.O. 1902-4 on the Sedalia, Warsaw and Southern R. 6 m. SW of Cole Camp, the Christian name of the .rst proprietor of the store. PG Red Hill (Cedar) (also Dixon's Store) Named for the badly washed red hill between the store and the river nearby. A nickname for Dixon's Store. JAJ; GH Red Hill School (Cedar) Descriptive. SSR Redmond School (Bates) For J. W. Redmond, a local leader. SSR Red, White and Blue School (Bates) See Fan. SSR Reed's Branch (Vernon) (earlier Hoyle's Branch) Given when Solomon and Samuel Reed and their father located on the stream in 1842. VH, II, 604

```
Reid's Creek (St. Clair)
     In Monegaw T
     HHSC, 1021
Reif Spur (Bates)
     A coal switch located on the Mo. Pac. R.R. in Osage
     T., named for Mr. Reif who owned a mine.
     AK
Reo (Vernon)
     A shipping station in S Coal T. on the K.C. & S. R.R.
     built in 1910 on the land of C. M. Howard of Ft.
     Scott, Kansas and named by him for the Reo Automobile.
     CMH
Reynard (Bates)
     Proposed station in central Hudson T., on the R.R.
     supposed to be built from Rich Hill to Appleton City.
     Named by Mrs. McWilliams for Mr. Fox, head of the
     R.R. company.
     MSH
Reynard School (Bates)
     For the town.
     SSR
Richards (Vernon)
     Town laid out in 1890 by W. K. Royce, president of
     Enterprise Investment and Improvement Company, and
     named for Col. Richards, who was one of the members
     of the town company and also a lawyer in Ft. Scott,
     Kansas.
     VH, II, 661
Richards School (Vernon)
     For the town.
     SSR
```

198

Ĺ

 $\boldsymbol{C}$ 

Rich Hill (Bates) Town in SC Osage T., surveyed in 1880 for the Rich Hill Town Company and named for the P.O. two miles NW of the city. AHB, 253 Rich Hill Post Office (Bates) Two m. from present city of Rich Hill, established in 1868 and named by E. W. Ratekin for its situation on a hill underlaid with coal and thought to be one of the richest hills in the county. AHB, 253 Rich Hill School (Bates) For the town. SSR Richland School (Henry) Descriptive. SSR Richland Township (Vernon) Organized after 1855 and named for its rich farm lands or for Richland County, Ohio. HVH, 748 Rich Valley School (Bates) Name of situation or landscape. SSR Rich Valley School (Bates) (St. Clair) For landscape. SSR Rickey Creek (St. Clair) Tributary of Monegaw, named for a family who settled on the banks of the stream in an early day. EW

1

"

Ľ

Rinehart Post Office (Vernon) Five m. SE of Metz, named for Johiel H. Rinehart, who came in 1866 from Illinois and settled between Metz and Rinehart. He later moved to Denver. HVH, 887 Rinehart School (Vernon) For Mr. W. H. Rinehart, a local figure. SSR Ritchie Mill (St. Clair) (later Howard Mill; then Cobb P.O.) First name of a mill on Sac River about 10 m. SW of Osceola erected in 1841 by William F. Ritchie, Ky., for whom it was named. Later renamed Howard's Mill. HHSC, 956 Ritter Branch (Benton) In E Union T., running W into Knobby Creek, probably a family name. Rively (Bates) Mining town located in New Home T., now extinct, named in 1888 for J. T. Rively, mining superintendent of the Rich Hill Coal Mining Company. AHB, 279 River View School (St. Clair) See Cole. SSR Rives County (later Henry County) First name given to a county organized in 1835 in honor of Hon. William Cabel Rives (1795-1864), U. S. Senator from Virginia. He served in the Virginia militia of 1814 and in the second war with Great Britain. In 1835 he was elected to the Senate as a Democrat, but in 1841 he became a Whig and the strongly Democratic Rives Countians petitioned the

legislature for a change which the Democratic Missouri Legislature was glad to grant. The county was renamed in honor of Patrick Henry. LAM, 1840-1, 40-1 Roberts School (Vernon) For a local figure. SSR Robinson Creek (Vernon) Tributary of West Fork of Clear Creek and named for an early settler. HVH, 453 Robinson School (Vernon) For Mr. E. Robinson, a local leader. SSR Rock House (St. Clair) Cave in the bluffs which overlooks the Osage River at what is called Whitley's Bend; named for the large house-like rooms. HHSC, 1069 Rock Island Railroad system (Benton) Through the NW corner of Benton, full name is Chicago, Rock Island and Pacific R.R. Rock Post Office (Vernon) Henry T. 6 m. SE of Hume, named by Jerry Kearns for its location on a limestone ledge. PG Rock School (Cedar) For location. SSR Rock Springs School (Benton) WC Union T., named for its location near springs

łe

6

that seep through a ledge of rock. JRB Rockville School (Bates) For the town. SSR Rocky Dale School (Benton) Central White T., named for its location. JRB Rocky Point School (St. Clair) For minerals and soil. SSR Rocky Ridge School (Benton) (2) For situation and location on the Rocky Ridge Road. SSR Rockville (Bates) Village in SE Bates on the M.K. & T. R.R. founded in 1868 and named for a great sandstone guarry which was worked in an early day not far from the town. AHB, 283; CZP, 385 n. Rockville Township (Bates) SE corner of Bates, organized in 1872 out of Prairie City T., named for the town. AHB, 283 Roland School (Cedar) For the town. SSR Roney (Hickory) See Childers. PG Rookins Post Office (St. Clair) Now extinct. In S Washington T., named for Richard

Rookins Moore (1825-1920), early judge of the county court who ran a store there and was the first postmaster. Mr. Moore came to St. Clair from Kentucky in 1845. Root Branch (Bates) Tributary of Miami River in E. part of Mt. Pleasant T., named for the overhanging grass roots left exposed by the water that washed the soil away. BMW Roscoe (St. Clair) (earlier "Want-a-More") Given after the war when the town was carried to the bluff and P.O. established by Squire Ray. Incorporated 1868. HHSC, 1063 Roscoe Congregation of Disciples of Christ (St. Clair) Near Roscoe, organized in 1871 and named for the town. HHSC, 1062 Roscoe School (St. Clair) For the town. SSR Roscoe Township (St. Clair) S St. Clair, organized in 1870 and named for the town. HHSC, 1060 Rose Hill School (Cedar) Descriptive. SSR Roseland Post Office (Henry) E Springfield T., started by Mr. Majors, named for the school. Roseland School (Henry) See Rose Valley. SSR

(

Rose Post Office (St. Clair) Town and office in Doyal T., laid out Aug. 11, 1885 on land granted by William F. Thompson and named for the wild roses growing on the town site. PB-St. C, 51 Rose Valley School (Henry) In SW Springfield T., named for its location in a valley and for a patch of wild roses that grew near the school; later, when the school was removed to a ridge, it was renamed Roseland School. SSR Rosier (Bates) Town founded in 1881 in West Boone T., named for A. C. Rosier (1864-) who came from Iowa in 1882. Now extinct. AHB, 265 Ross Creek (Benton) N Cole T., an E branch of Cole Camp Creek, named for two young men named Ross who built a cabin near the mouth in 1830 or 1831. LHB, 16 Ross Creek School (Benton) School in N Cole T., named from Ross Creek. SSR Round Mound (Bates) Shawnee T., named for its shape. HCB, 938 Round Prairie (Vernon) NW Montevallo T., circled by woods. Round Prairie Post Office (Vernon) NW Montevallo T., named because it was built on the

 $\cap$ 

ю

edge of a prairie which lies in a circle of woods. Discontinued in 1870. RVH Round Prairie School (Vernon) Descriptive. SSR Round Top School (Vernon) Descriptive. SSR Roundtree Branch (Vernon) Tributary of Little Drywood Branch in N Moundville T., named for John T. Roundtree. PB-V Rowland (Cedar) Trading point in southern Cedar named for R. P. Rowland who got the P.O. about 1908 and owned the store for quite some time. Royal School (Hickory) E Tyler T., a family name. EIM Ruark School (St. Clair) For a local figure. SSR Rucker (Bates) Coal switch in NE Walnut T., on the Mo. Pac. R.R. named for Mr. Rucker. BMW Russell School (Henry) For Mr. Richard Russell, a local leader. SSR

205

đ

Ryther (Vernon)

Town in NC Dover T.

St. Clair County

SW Missouri county organized Feb. 15, 1841 and named in honor of Gen. Arthur St. Clair (1734-1818) of Revolutionary War fame. He served under Wolfe at Quebec and was the first governor of the NW territory. In 1845 the boundary line of St. Clair County was changed to the present boundary. The territory now in St. Clair was attached to Rives County for civil and military purposes on Feb. 11, 1835. On May 5, 1835 the whole of St. Clair was made a township of Rives under the name St. Clair T. On Nov. 4, 1835, St. Clair was given two T., Weaubleau and Monegaw. In 1840 St. Clair petitioned for independent status. LAM, 1840-1, 35, 48-9; C, V, 424; HHSC, 836, 853, 855, 856

St. Francis Orphans' Home (Vernon)

Established in Nevada in 1893 by the Sisters of St. Francis of Perpetual Adoration who had been sent out by the Grimmerstein Convent, Walzenhouser, Appenzell Canton, Switzerland, with a mission to care for homeless children.

VH, I, 476

St. Hellen (Cedar)
Extinct town on Cedar Creek NW of Caplinger Mills.
HMM, 1853

St. Louis - San Francisco R.R. (Hickory, St. Clair) (see Frisco R.R.) Originally the SW branch of the Pacific R.R., it became the St. Louis-San Francisco R.R. Company in 1876. Runs from St. Clair through SW corner of Hickory and

into Polk. Had ambitious plans to build parallel line all the way to San Francisco. RM

- St. Ludger Church (Henry)
  German Catholic Church at Germantown established
  shortly after 1857 and named for St. Ludger or Ludger,
  first bishop of Munster, who died in 809.
- Sac River (Cedar, Hickory, St. Clair)
  Tributary of the Osage. Traditionally thought that
  during the 1820's the Sac Indians held pow-wows at
  the big spring where Stockton now stands, and that
  the earliest pioneer named the stream for them. Sac
  Indians lived in western Hickory County, 15 miles
  from Stockton. An old pioneer, "Jack" Beard, said
  it was named for a party of Sacs of the Missouri
  River band that camped on it about 1820.
  CZP, 384 n.

```
Sacosage (St. Clair)
```

See St. Clair <u>Democrat</u>, late 1928. Dam built, 1928, created a lake stretching eight miles upstream from Osceola called Lake Sacosage.

Sacville (Cedar) (later Caplinger Mills) Trading point on Sac River, laid out in 1870 by Shadrach Chandler who named it for the Sac River.

Saint -- This is a very common prefix with hundreds of places St. this and that. But most of these places are found along the Missouri and Mississippi Rivers. Very few in a white, Anglo Saxon-settled area like the upper Osage.

Saline County (Henry) When Missouri was first divided into counties, most of Henry County was included in Saline County which

stretched from the Osage R. to the Missouri River, a long narrow county between Lilliard and Cooper counties. M, 1824 Salem School (Hickory) W Wheatland T. EIM Salt Creek (St. Clair) Tributary of the Osage in N St. Clair, named for the salt put along its banks for salting the cattle that came here to drink. HHSC, 889 Salt Creek Spring (St. Clair) (earlier Looney Springs, later Magnolia Springs) Given for the creek. HHSC, 1024 Sample Post Office (St. Clair) (also Black Jack) Central Washington T., named for Ben Sample who owned a store there. Sand Creek (Henry) (earlier Little Tebo) Given about 1927 by the Highway Commissioners because there were too many Tebo streams in that section. Named for a large sand dune near the source of the creek. HS Sand Hill School (Cedar) Descriptive. SSR Sandridge (Cedar) (later Pacetown) For sandy ridge on which it stood. Sandridge School (Cedar) For the town. SSR

208

ł

Sandstone Post Office (Vernon) E Badger T., established in 1867 and named for the rocky country which surrounds it. JH Sandstone School (Vernon) For the minerals and soil. SSR Santiago (Benton) P.O. 1900-4 in central White T., named by the man who laid out the city and who had fought in the Battle of Santiago (1898) during the Spanish American War. RM, 226 Santiago School (Benton) Central White T., named for the village. SSR Sardis Baptist Church (Henry) Organized May 4, 1839 in an old log school house on Tebo Creek in Tebo T., a Biblical name. Capital of Lydia in Asia Minor. HHSC, 424 Sardis Bethlehem Old School Baptist Church (Henry) Organized May 19, 1866 in Tebo T., and named for early church that joined in this organization. HHSC, 424 Sartorius School (Vernon) For Mr. Anthony Sartorius, a local figure. SSR Sarvis Branch (Benton) Tributary of Big Deer Creek in central Union T., possibly named like Sarvis Point in Webster County for the serviceberry bushes that were found along its banks. "Sarvis" is a dialect pronounciation.

```
Schell City (Vernon)
     Town in NW Bacon T., laid out in spring of 1871 by
     the Schell City Town Company and named for Honorable
     Augustus Schell of N.Y., a member of the company.
     HVH, 715
Schell City School (Vernon)
     For the town.
     SSR
Schoonover School (Henry)
     In N Big Creek T., named for a family who gave the
     land. In 1890 when a new building was built, the
     name was changed to Compromise School, a name sug-
     gested by T. M. Swindle since the new location had
     been a compromise between the E and W parts of the
     district.
     SSR
Schuyler (Benton)
     P.O. 1897-1904 in NE Lindsey T., a family name.
     JRB
Science Hill School (Vernon)
     For location.
     SSR
Scifers School (Bates)
     For I. T. Scifers, a local figure.
     SSR
Scott Hollow (Benton)
     NW Fristoe T., running W into the Osage River, named
     for an early landowner.
Scrappie School (Vernon)
     See Scroghem.
     SSR
```

Scroghem School (Vernon) W Center T., named for E. M. Scroghem who gave the land, later renamed Scrappie School for the many fights that took place there. Still later the name was changed to Sylvan Dale School for its situation. SSR Sedalia, Warsaw and Southern R.R. (Benton) Built in 1869, it runs south from Sedalia but makes an eastern swerve to pass through Cole Camp. GHB, 520 Selden (Bates) (also Seldom) Town 2 m. E of Papinsville laid out in 1842 for the county seat, later nicknamed Seldom, finally extinct when the county seat was placed in Papinsville. AHB, 313 Seldom (Bates) (also Selden) Taken from a speech by John McHenry, leader of the opposition party in the county seat removal fight and leader of the Democratic party in Bates. McHenry called it the "Town of Seldom" because it was very seldom that anyone went to the place. AHB, 313 Sellinger School (Bates) For Mr. Adam Sellinger, a local figure. SSR Settle Ford Mill (Bates) Built about 1850 by Nicholas Poage and named for Morgan Settle, an early settler. AHB, 265 Sexson (Cedar) (later Hamlet) Trading point in eastern Cedar named for Mort Sexson. GH; JAG

Shady Dell School (Bates) For the situation. SSR Shady Grove School (Henry) (Hickory) (St. Clair) For the situation. SSR Shady Hill School (Cedar) For the situation. SSR Shady Nook School (St. Clair) For the situation. SSR Shanghai (Vernon) Town in SW Drywood T., about 12 m. S of Avola, a pre-Civil War town named either for its reputation for brawling and drinking or for a word in Missouri dialect used to mean a sort of primitive shanty with boards nailed up and down. VH, II, 572; HVH, 814 Shaw Branch (Bates) Tributary of the Osage in S.E. Pleasant Gap T., named for William Shaw who came to Bates before the Civil War. AHB, 283 Shawnee Bend (Benton) S Lindsey T., a bend of the Osage R., opposite the mouth of the Grand T. The Shawnees, originally from South Carolina, took lands by invitation of the Spaniards in SE Missouri in 1793 and on the Osage in 1795. They were separate from the Ohio Shawnees who rose with Tecumseh in 1798. They sold their

1

C

lands in 1825 and went to Texas. LHB, 10 Shawnee Indian Trail (Henry) From Shawnee Mound in Henry to Johnson County. NW through Rose Hill T., to Center Knob near Kingsville, named for the Indians. CHJ, 79 Shawnee Mound Post Office (Henry) (earlier Shawnee Post Office) Given when the P.O. was moved to its new location on a mound shortly after the war. HHSC, 431 Shawnee Mound School (Henry) For a town. SSR Shawnee Post Office (Henry) (later Shawnee Mound P.O.) Established in 1860 and given for the T. Shawnee Town (see Old Shawnee Town) Shawnee Township (Bates) NE Bates, named for the Indians. AHB, 269 Shawnee Township (Henry) NC Henry, originally under Lafayette County, and first known as Tebo and Davis T. in 1830. In 1832 it was Tebo T., Lafayette County, in 1834 it was Springfield T., in 1835 it was divided between Big Creek T. and part of Tebo. Organized as now in 1873 named for the Indians. HHSC, 431 Sheep Skin School (Bates) See Happy Hill. SSR

213

E

6

H

Sheldon (Vernon) Laid out by Hon. Sheldon A. Wight of Nevada in 1881 who gave the place his Christian name. He came from N.Y. in 1865, owned lots of land, and founded the town on completion of the Mo. Pac. R.R. But another source said Sheldon was one of the four towns named for the sons of Mr. Talmadge, general passenter agent for the entire R.R. BCR, 12/7/23 Sheldon School (Vernon) For a town. SSR Shiloh Branch (Vernon) (also Charlow) Biblical passage. BIB, Gen. 49:10 Shiloh Church (Benton) M.E. church, S of Fairfield built in 1868, Biblical for tranquility. BIB, Judges 21:19 Shiloh School (Benton, Henry, Vernon) Biblical. Above Shiptonsburg (Benton) Former village, exact location unknown, organized in 1941 and named for John Shipton who owned a mill there. GHB, 551 Shobe (Bates) Mining town located in New Home T., named for Haley Shobe who settled there about 1881 or 1882 when mines were opened. He went to Rively soon after, and then west. Now extinct. AHB, 279

51

```
Shoe School (St. Clair)
     For Mr. Christopher Shoe, a local figure.
     SSR
Short School (St. Clair)
     For Mr. Hiram Short, a local figure.
     SSR
Short School Hollow (Benton)
     N Union T., leading SW into Big Deer Creek.
Shryer School (St. Clair)
     Washington T., named for the man who owned the land
     where the school was built. About 30 years ago the
     name was changed to Greenwood School for its location.
     SSR
Silver Creek (Cedar)
     Silver Creek flows near some mines which were supposed
     to contain silver.
     CGM, 128
Silver Dale School (Bates)
     For landscape.
     SSR
Sims' Creek (St. Clair)
     Tributary of the Osage R. in W St. Clair, named for
     an early settler.
     HHSC, 889
Six Mile Prairie (Henry)
     Prairie just north of Grand R. in Springfield T.
     running E into Benton County and named for its length.
     Name for the high prairie in the divide between Tebo
     Creek and Grand River watersheds before the Civil
           Prairies tend to be named by length -- Twenty-
     War.
     Five Mile Prairie, Twelve Mile Prairie and Six Mile
```

(

Prairie. So named probably because the prairies were viewed as obstacles, as things to be crossed. If you know the name, you know the distance. Probably came to be called "6 Mile Prairie" from usage. CGM; M, 1860 Smackout (Cedar) (Pacetown) Nickname given to Pacetown before the name was official. A colloquialism common among SW Missouri pioneer folk for "entirely out," it was probably applied to the very small store kept here. RIM; AMW Small Post Office (St. Clair) Butler T., named for Billy Small whose home it was in. JP; PG Smith Bend (St. Clair) NE St. Clair on Osage River. Named for the several families of Smiths living there. PB, St. C. Smith Mill (Benton) Central Cole T., on Cole Camp Creek, named for an early settler who ran the mill. CGM, 23 Smith School (St. Clair) From the bend. SSR Smith School (Vernon) Central Badger T., named for Joseph W. Smith who gave the land for the school in 1892, later named Highway School for its location on the old highway between Nevada and Montevallo. SSR

C

```
Smoky Row School (Bates)
     For a township, settlement or mission.
     SSR
Smoky Row Settlement (Bates)
     Mingo T., named by the people for the smoke which
     settled over the houses of the settlement located in
     a draw in early mornings.
     BH
Snag Creek (Cedar)
     Named for snags so common in the creek.
     FK; GWB
Snyder Mill (St. Clair)
     On Muddy Creek in Butler T., established before the
     Civil War by Pierson Snyder for whom it was named.
     Snyder settled here from Ohio before the Civil War
     and was killed in the war. The mill then became
     extinct.
     HHSC, 871
Snyder School (St. Clair)
     For Ben Snyder, a local figure.
     SSR
Son's Ferry (Vernon) (later Belvoir)
     First name of a town in NE Bluemound T., laid out on
     land entered by John F. Son who established a ferry
     here in 1839.
     HVH, 547
Sonta Post Office (St. Clair)
     PG
Sorghum College (Henry)
     See American School.
```

(

South Dell School (Benton) S Fristoe T., named for its location S of Dell. JRB South Double Branch (Bates) Tributary of Double Branch in central Pleasant Gap T., named for its being a S branch of the Double Branch. BMW South Drexel (Bates) (later Drexel) Earliest name for the S part of the town of Drexel, laid out in 1909 on land granted by J. B. Stuart, later the S was dropped. BP-Ba, 13 South Grand River (Benton) See Grand River. South Pleasant Hill School (Benton) Central Alexander T., changed to South signifying it was in the S part of Benton. Formerly called Pleasant Hill School for its situation. **JRB** South Worland (Bates) (later Tiger) Earliest name for a station erected when K.C. & S. R.R. was built, named for the adjoining town of Worland, later renamed Tiger for a shorter name. RJ Sparrowfoot Creek (Henry) Tributary of Grand River in Bethlehem T., named for its shape. HHSC Sparrow Post Office (Henry) W Bethlehem T. named for its location near the creek,

0

6 m. SE of Clinton. HH, 204; WW, 339

Speedwell (St. Clair)

J

3/4 m. N of Roscoe. Named, like the township, for the land surveyor. Extinct town on the Osage River once a landing point for boat traffic on the river bound for Roscoe, present day Osage Heights. HMM, 1844

Speedwell Township (St. Clair)

SW St. Clair, organized in 1841 and named for one of the surveyors who helped to survey the T. HHSC

Spout Springs Baptist Church (Hickory)

7 m. E of Cross Timbers, named from its location near some forceful springs. GHH, 255

Sprague (Bates)

Town in NE Howard T., laid out in 1880 by A. Blaker of Pleasanton, Kansas, named for Charles Sprague, a merchant. But by another version, it was named for H. C. Sprague of St. Louis, general superintendent of the K. C., Ft. Scott & Gulf R.R. JEC

Sprague College (Bates)

About 1884, Mr. Bryant built a college building. AHB, 218

Sprague's Branch (Vernon)

Tributary of Drywood Creek in NE Coal T., named for Dr. H. H. Sprague who came from Ohio in 1872. VH, II, 553

Spraque School (Bates) From a town. SSR Spring Branch (Benton) See Spring Creek. Spring City (St. Clair) (later Dito) First name of an office established by Chillian Loveless about 1870 and named for its location near a spring. Later renamed when the office was established at the home of Abner Parks. WIB Spring Creek (Bates) Tributary of Mormon Fork, located in NW West Boon T., named for the springs in the creek. Spring Creek (Benton) NW Union T., running N into Turkey Creek near its mouth, called Spring Branch on some maps, it is partially spring fed. Spring Creek (Cedar) Empties into Bear Creek. Springfield Township (Henry) In E Henry, organized in its present form in 1873, originally one of first four T. in 1834. In 1836 the boundary with Grand River T. was altered. In 1842 more territory was added. In 1860, Osage T. was cut out of Springfield T. Named by the settlers for Springfield, Ohio. HHSC, 478-9 Spring Grove (Henry) (earlier Belmont; later Windsor) Shortly after 1855 the postal authorities objected to the name Belmont because there was another town

in the state with that name, and a contest arose between advocates of Belmont, Spring Grove, and Windsor. Spring Grove prevailed but then it was discovered that there was another town of that name in Missouri, and at last Windsor was accepted. HHSC, 384 Spring Grove Church (Benton) Baptist church on Tebo Creek named for its location. JRB Spring Grove School (St. Clair) For the flora. SSR Spring Valley School (Cedar) Descriptive. SSR Spruce (Bates) Town in central Deepwater T., founded by J. C. M. Young and Captain John Newberry in 1881 and named for the old post office in Spruce T. Spruce P.O. (Bates) Office in S Spruce T., discontinued before the Civil War. PG Spruce Township (Bates) NE Bates; whether it was named for the P.O. or vice versa is unknown. Spry Hollow (Benton) N Union T. leading E into Big Deer Creek. Spy Branch (Bates) Tributary of the Marais des Cygnes in the NW Homer T., named for Spy Mound near its head.

```
Spy Mound (Bates)
     Located in NW Homer T., and named because it served
     as a watch tower for John Brown and his company
     during their stay in the neighborhood.
     HCB, 844
Square Prairie (St. Clair)
     Polk T., named for its shape.
     HPJ
Square Prairie School (St. Clair)
     Descriptive.
     SSR
Stafford (Hickory)
     P.O., a stock name borne by 13 other towns and a
     county in Virginia, originally from the county in
     England.
     PG
Stanton School (Vernon)
     For Mr. John A. Stanton, a local figure.
     SSR
Starett Creek (Benton)
     Lindsey T., about 2 m. N of Warsaw running W into
     Osage R., probably a family name.
Star Hill School (Hickory)
     SW of Pittsburg, an emblematic name.
     SSR
Stark's Creek (Hickory)
     NW Stark T., flows NE, then turns SE and empties
     into the little Niangua River, named for John Stark,
     an early settler on its banks.
     GHH, 205, 218
```

Stark Township (Hickory) E Hickory, one of the five original T. created in March, 1845. Until 1873 it included also the present Cross Timbers. Named from Stark's Creek. GHH. 230 Star School (Bates) (Henry, see Blalock) (St. Clair) (Vernon) Emblematic. SSR Stevenson Hollow (Benton) W Lindsey T., leading S into Tebo Creek, probably for a family. Stewart's Creek (Bates) Tributary of Deepwater Creek in Spruce T., named for James Stewart who came from Lafayette County in 1832. AHB, 270 Stiles School (St. Clair) Doyal T., named for Riley Stiles who came from Kentucky and gave the land. Later renamed Long Ridge School for its location. SSR Stinking Waters (St. Clair) (later Monegaw Springs) First name for the springs in SW Chalk Level T., given by the French trappers who passed through the county. Later renamed Monegaw. It was first named descriptively for the sulphurous odor. HHSC, 1029 Stockton (Cedar) (earlier Lancaster, then Fremont) When Gen. John C. Fremont became unpopular with the people of the town, they petitioned the legislature to change the name to Stockton in honor of Richard

Stockton, credited with having done much to save

California for the U. S. during the Mexican War. The Legislature approved the change, January 2, 1847. Commander Stockton, U.S.N., arrested Fremont during the Mexican War. In 1846 David Hunter platted the town. Shelby burned the court house in 1863. In 1865 the records were found in a cave in Arkansas. In 1867 a new brick courthouse was built with \$10,000 from the school fund.

LAM, 1858-9; C, VI, 88-9

Stone Chapel (Henry) (later Camp Branch; then Montrose Cumberland Presbyterian Church) First name for a church organized by the Cumberland Presbyterian Church in 1866 at Germantown; later renamed Camp Branch. The first name was for John C. Stone (1814-69) who gave the land for the church. Stone came from N. Carolina in 1838. HHSC, 408

Stone Coal Branch (Vernon)

Rises in Clear Creek T. and empties into Clear Creek. The name is descriptive, distinguishes mineral coal from charcoal, any variety of hard coal. HVH, 453

Stone Front School (Vernon) For the minerals and soil. SSR

Stonegate School (Vernon) For minerals and soil. SSR

Stone School (Vernon) For minerals and soil. SSR Stone's Slough (Bates) Tributary of Hog Branch located in SW Homer T., named for an early settler. Stony Point School (Cedar) (St. Clair) (Vernon) Descriptive. SSR Story Post Office (St. Clair) S Roscoe T., named for Edward Story (1857-1932), postmaster at the time the P.O. was established. LCStotesbury (Vernon) (earlier Hoover) After building of K.C. & S. R.R. about 2 m. away from Hoover, the townsite was abandoned, and the town was absorbed by Stotesbury which was laid out June 27, 1893, and named for E. T. Stotesbury, who helped finance the R.R. HVH, 414 Stotesbury School (Vernon) For the town. SSR Straight Branch (Bates) Tributary of Deepwater Creek named for its flow straight north for 4 m. BMW Stringtown School (Vernon) N Osage T. named for the settlement; later when the schools were redistricted the name was changed to Diamond Point School, taken from the name of an old mine. SSR

225

Í

Stringtown Settlement (Vernon)

Near Panama, named for the houses strung out along a line.

Stuart City (Bates) (later Drexel)

First name of a town on the K.C. & S. R.R. line between Bates and Cass counties laid out by the Missouri Coal and Construction Company in October 1890 on land owned by Jesse P. Stuart for whom it was named. HPT

Stumpton (Bates) (earlier Lone Oak Post Office)
Adopted in 1854 and named for the stumps left standing in the area cleared for the site of the office.
AHB, 281

Sturgis Branch (Vernon)

Tributary of West Fork of Clear Creek and named for an early settler.

VH, II, 536

Stutt's Lake (Vernon) (earlier Tucker's Lake)
Renamed when Mr. William Stutts purchased the land
from Tucker.
VH, II, 536

Sugar Camp Hollow (Benton)

W Linsey T., leading S into Tebo Creek, named from the large number of maple trees in its vicinity, from which quantities of syrup were made in early days.

Sugar Creek (Bates)

Tributary of the Marais des Cygnes, named for the sugar maple trees along its banks. WRM

Sulphur Springs (Vernon) In Montevalo T., named for its sulphur. TLP Sulphur Springs Baptist Church (Vernon) Montevallo T., organized in July 1876 and named for its location near Sulphur Springs. HVH, 881 Summers' Branch (Vernon) Tributary of Little Osage T., which flows north through Metz T., named for the Summers brothers, Moses, Jesse and Allen, the first American settlers in Vernon. They came from Arkansas in 1829. HVH, 884 Summers Township (Vernon) (later Henry T.) NW Vernon, the original name given in honor of the Summers Brothers in 1855 when the T. was organized. VH, I, 210 Summit School (Bates) For a town or mission. SSR Summit Township (Bates) EC Bates, named for its location on a gradual rising prairie. AHB, 272 Sunny Side Church (Benton) Presbyterian Church W of Lincoln, built about 1878. GHB, 518 Sunny Side School (Benton) N Lindsey T., named for Sunny Side Church. SSR

1

Sunny Slope School (Hickory) S Weaubleau T., named for its location. EIM; SSR Sunny Slope School (Vernon) For situation. SSR Surprise Cumberland Presbyterian Church (Henry) Organized in 1854 in Bethlehem T. by H. B. Witherspoon and John Parks. Named by Witherspoon because it was such a surprise that such a poor community could ever build a church. HHSC, 488 Surprise School (Henry) For the church. SSR Swamp River (Vernon) Tributary of the Marmaton R. in S Richland T.; named for the surrounding swamp land.  $\mathbf{DF}$ Swan Branch (Bates) Rises in Pleasant Gap T., flows across SW corner of Hudson T. into Rockville T. where it enters the Marais des Cygnes R. Named for the swans that once lighted on a low place in the stream. BMW Swartz (Vernon) (also spelled Swarts and Swart) Town laid out May 1, 1893 on land given by the Mo. Coal and Construction Company and D. S. Swartz for whom it was named.

PB, V, 4

```
Sweet School (St. Clair)
     Speedwell T., named for Squire Sweet, pioneer who
     lived nearby. About 1930 it was renamed Glendale
     School for its location.
     SSR
Sweet Water School (Benton)
     NE Union T., named for the delightful water in the
     vicinity.
     JRB
Sycamore Branch (Bates)
     SE Bates, a tributary of the Marais des Cygnes in
     Prairie T., named for the trees growing along the
     stream.
     AHB, 317
Sylvan Dale School (Vernon)
     See Scroghem.
     SSR
Taber's Ferry (St. Clair) (later Heath's Ferry)
     Operated by Dr. Taber about 1858 near present Taber-
     ville.
     HHSC, 1073
Taber Township (St. Clair)
     W St. Clair, organized in 1870 and named for the town.
     HHSC, 1072
Taberville (St. Clair) (earlier Manoa)
     Given for Dr. Taber who gave the land.
     HHSC, 1073
Taberville Mill (St. Clair)
     Built in Taberville but removed to Appleton City.
     HHSC, 957
```

1

k

1

```
Taberville School (St. Clair)
     For the town.
     SSR
Tackner (Benton)
     P.O. 1891-1910 in SE Tom T. near the Osage River, named
     for a large landowner in the section.
     JRB
Tahoma (Benton)
     Town in W Williams T. on Cole Camp Creek, an Indian
     name. Like the nearby Palopinto, Passo and Mora,
     this name may have been brought back from the SW with
     veterans of the Mexican War. Tahoma may be a variant
     spelling of Tehama, name of a California county, said
     to mean "highwater" for the Sacramento River that
     overflows its banks here. Perhaps brought back from
     the '49 gold rush.
```

```
FMB
```

6

## Tally's Bend (St. Clair)

On Osage River in Jackson T., named for James and John Tally who settled in the bend in 1837. HHSC, 957; 1040

Tally's Mill (St. Clair)

Built in 1869 in Jackson T., named for a family who settled here before the Civil War. HHSC, 957

Taylor's Store (Cedar) (earlier Williamsburg) Small trading point taking its name from a Mr. Taylor, storeowner. AMW; JAJ

Teabo Creek (Benton) See Tebo Creek. Teays Chapel (Henry)

Southern Methodist Church in Bear Creek T. built by James E. and Edward Teays in 1881, named for James T. Teays (1807-75), a native of West Virginia who came to Missouri in 1840. HH, 384

Tebo (Henry) (later Leesville) First name of a town in NW Leesville T., laid out by A. J. Lee and John French in 1854. HHSC, 475

Tebo Baptist Church (Henry)

Organized by Daniel Briggs before 1855, named for its location on Tebo Creek. HHSC, 474

Tebo Creek

6

Tributary of Grand River in Benton County, rises in S Johnson County, not the Tebo River. Also spelled Tabo, Teabo and Tebeau. Name probably corruption of one of the early day Frenchmen in the area, either Hebert dit Berry Tatuea or Francois Thibeault dit Liberge, both forest traders with customery Indian sobriquets.

HHM, I, 245; RLR, 32-6; M, 1838

Tebo Township (Henry)

NE Henry, originally composed of all of Johnson and Henry counties and half of St. Clair. In May 1834 it became Springfield T., in 1835 it was changed back to Tebo. Boundary lines changed in 1860 and 1868. In 1873, boundary lines were fixed as they are today. Named for the stream. HHSC, 420

Teel's Branch (Vernon) (later Journey's Branch) Tributary of Little Drywood Creek in S Center T., named for David Teel, who came to Vernon in 1842. VH, 545 Temple Post Office (Vernon) SE Lake T., named for the man who was first postmaster. PG Ten Mile Prairie (Henry) Starts in Fairview T., named for its length. HHSC, 467 Terry Post Office (St. Clair) NE Dallas T., named for Thomas Terry, first postmaster. PG Thatcher Hollow (Benton) NE Union T., leading N into Big Deer Creek near its mouth, probably a family name. Thibault River (Benton) See Tebo Creek. Thomas School (St. Clair) Roscoe Township, built before the Civil War, named for a man who lived nearby. Later, redistricted as Shady Grove School for the location. SSR Thornton's Ferry (Henry) Across Grand River, operated by John T. Thornton who came from Virginia to Henry in 1839. HHSC, 463 Thrush (Henry) W portion of Springfield T., named for Jake Thrush in whose store the P.O. was kept. PG

Tiembre Hill (Vernon) (earlier Brush Mound, then Letiembre Hill, later Timbered Hill) Shortened form of Letiembre Hill which came into use after Letiembre's departure in 1843. HVH, 382; VH, II, 648

```
Tiffen (St. Clair)
```

4

.i

.

1

Tiger (Bates) (earlier South Worland) Adopted in 1930 for the Tiger Coal mined there. RJ

Tightwad (Henry) (earlier Edgewood) Given for an argument between a carpenter and the "close" storekeeper over payment for work done on the store. WS; TP

Tillery School (St. Clair)

Collins T., named for William Tillery who gave the land. When the school was moved it was named Oak Ridge School for its location. SSR

Timbered Hill (Vernon) (earlier Brushy Mound; then Letiembre Hill; then Tiembre Hill) Corruption of Tiembre Hill which gained currency after 1843.

HVH, 384; VH, II, 648; CZP, 385 n.

Timber School (Vernon) For a hill.

Tingley (Cedar)

Mr. Van Wormer established a trading point in 1897 and named it Tingley in honor of an old citizen Henry Tingley, a Dunkard preacher. AMW

```
Tisco School (Hickory)
     NE Stark T.
     EIM
Toledo P.O. (Henry)
     Springfield T., laid out April 24, 1860 on land
     granted by Robert Robinson and Leonard Greeson,
     probably named either directly or indirectly for the
     town in Spain. There are eleven other Toledo's in
     the U.S.
Tolley's Branch (Vernon)
     Tributary of Duncan's Creek in central Henry T., name
     for an early settler.
     PB-V
Tom Township (Benton)
     W Benton, probably named after Tom Bishop, court
     clerk when the T. was organized and proprietor of
     Bishop's Store.
     LW, 27-28
Tope Post Office (Henry)
     Osage T., named for G. M. Tope, store owner where
     the P.O. was established. Mr. Tope came from
     Indiana after the war.
     PG
Totten School (Vernon)
     For a local figure.
     SSR
Tower Grove School (St. Clair)
     For the flora.
     SSR
Town Branch (Bates)
     Tributary of Mound Branch, rises in NE Butler and
     named for that town.
```

 $\mathbf{c}$ 

6

lo

Town Creek (Henry) Tributary of Field's Creek rising in NE Fields Creek T., its three branches unite and run S of Clinton. Named by the people who always spoke of going to Clinton as going to town. HHSC, 435 Towne School (Vernon) Named for Mr. Eugene Towne, local figure. SSR Townsend's Branch (Vernon) Tributary of Little Osage River in Metz T., named for Mr. Townsend who came to Vernon in 1883 from Iowa. HVH, 699 Tracy Junction (St. Clair) Central Doyal T., named for E. W. Tracy, station agent at Vista. RPJ Tranquillity School (Henry) Ideal name. SSR Trap Branch (Henry) Tributary of Marshall Creek in Bear Creek T., named for the trapping that early settlers did along its banks. HHSC, 468 Trinity Branch (Hickory and Benton) Rises in N Wheatland T., flows NW into Benton, named either for the Holy Trinity or for the triangular shaped piece of land formed by its course. Tripp School (Bates) For Charles A. Tripp, a local figure. SSR

Tucker's Branch (Vernon) Tributary of Drywood Creek in SW Deerfield T., named for John Tucker, settled near this stream. HVH, 516 Tucker's Lake (Vernon) (later Stutt's Lake) N side of the Marmaton in S Lake T., for Greenup Tucker, land owner. VH, II, 602; HVH, 892 Turkey Creek (Benton) Rises in N Hickory, flows into Osage. Along its banks the earliest settlements in the area were founded. It is called the Big Turkey Creek to distinguish it from the Little Turkey Creek. Named for the abundance of wild turkeys. Pike called it the Scarlet River, perhaps mistaking it for the Vermilion. CZP, II, 378 Turkey Creek (Benton) P.O. in 1853, named for its location on the creek. Turkey Creek (Hickory) (St. Clair) Begins in Weaubleau T., flows NW into St. Clair, where it empties into the Osage, named for the abundance of wild turkeys. GHH, 205 Turnback River (Cedar) A party of Tennessee settlers camped here; some turned back because of the coldness and roughness of the land; some of the others stayed. Turner School (Henry) For Capt. John Turner, a local figure. SSR

Turpin Branch (Benton)

NE Alexander T., running W into the Osage River, probably a family name.

Twelve Mile Prairie

Twenty-five Mile Prairie (Hickory)

W Hickory County, named for its length. Sometimes called the Wheatland Prairie. Probably so called by travelers for its length. Going south from Warsaw to Bolivar, one crosses the Pomme de Terre at Fairfield; south of that town, go up on the prairie and ride 25 miles.

Twin Mounds (Vernon) (also Blue Mounds)
Two mounds connected by a huge earthen ligament as
large as a section of the Chinese wall.
VH, I, 526

Two Mile Branch (Vernon) Tributary of the Marmaton River, named for its length. LLA

Tygard School (Bates) For Mr. W. F. Tygard, a local figure. SSP

Tyler Township (Hickory)

S Hickory, one of the original townships created in March 1845. Until 1881 it included also the present Weaubleau T. It was named for President John Tyler (1790-1862) whose administration was just ending (1841-5) when the township was formed. The tenth President's name was given to six towns and two counties in the U. S. GHH, 230 Umber (Cedar) Store near Cane Hill established about 1905 by Mr. Umber and named for him. JR Umber Point (Cedar) Presently known as Stockton State Park. SNL, 11/2/69 Underwood Branch (Vernon) Tributary of Little Clear Creek in SE Drywood T., named for Mr. J. Underwood who came to Vernon from Cass in 1868. HVH, 814 Underwood Chapel M.E. Church South (Vernon) Henry T., organized in 1870 and named for J. W. Underwood, above. VH, II, 599 Uneeda (Henry) Hamlet in central Bear Creek T., started by Mr. Newton J. Hurst about 1895, named by Mrs. Hurst for Uneeda Biscuits. JDT Union Church (Bates) (later Willow Branch Church) Built before the war by the Old Presbyterians and M.E. Church, the church was named for this alliance and was destroyed in the war. HCB, 848 Union Church (St. Clair) Doyal T., built before the Civil War and named because all denominations met there. Now extinct. JPP

4

```
Union Hall School (Cedar)
     Ideal name.
     SSR
Union Point School (St. Clair)
     Ideal name.
     SSR
Union School (Benton-Hickory, Henry, St. Clair, Vernon)
     Ideal name.
     SSR
Union Town (Bates) (later Crescent Hill)
     Town in Central Deer Creek T., surveyed in February
     1858 and named for Uniontown, Pennsylvania by the
     Pa. settlers. March 14, 1859, the Missouri Legisla-
     ture changed the name of Uniontown to "Crescent Hill."
     No reason was given.
     HCB, 821; LAM, 1858-9, 302
Union Township (Benton)
     S Benton, organized June 2, 1840 out of the south end
     of Cole T., it originally included the NE corner of
     Hickory. So named because it united parts of three
     previous townships.
     LW, 28
Union Valley School (Vernon)
     Ideal name.
     SSR
Upper Ferry (Benton)
     Crosses Osage River at Warsaw, established by William
     Wright and named for its location above the lower
     ferry.
     GHB, 505
```

239

s,

Upper Monegaw School (St. Clair) For the stream. SSR Urbana (Hickory) Settlement in SE corner of county on the Hermitage to Buffalo Road. CM, 1866 Urich (Henry) SE Bogard T., founded in April 1871 by H. C. McDonnell and named for the French general "Uhrich," (1802-1886) who heroically defended Strasburg from the Prussians in 1870. Before the R.R. came, the town was an inland village on the prairie eminence, two miles N of the new town that was built on the river -- a R.R. depot. The people picked up and moved, almost all at once to the new location. HH. 160 Urich Baptist Church (Henry) (earlier Mount Pleasant Church) Given in 1875 when the church was removed to Urich. HHSC, 442Urich School (Henry) For the town. SSR Valhalla Post Office (St. Clair) NW Jackson T., on land given by Dr. John Wright. Name selected from old Norse "val hall," i.e. "hall of the slain," the name given by the barbarians of Scandanavia for the abode where the god Odin received the souls of those who had fallen in battle. They are represented as spending their time in constant fighting and feasting in his service. Uncertain why the name is attached to this place.  $\mathbf{PG}$ 

Valley Center School (St. Clair) See German Center. SSR

Valley School (Bates) For situation. SSR

Vance Branch (Benton)
NE Alexander T. running W into the Osage River,
probably a family name.

Vandenburg School (Cedar) Local family name. SSR

Vermilion Creek (Benton)

See Cole Camp Creek. Name for Cole Camp Creek on some early maps. Northern tributary of Osage River. MI

Vernon County

In SW Missouri, organized in 1855 and named for Col. Miles Vernon, (1786-1866) who came from Laclede County to Vernon about 1840. A soldier in Andrew Jackson's army in the War of 1812, he was elected to the Missouri State Senate three times and accompanied Gen. Price's army into the south during the war. In 1825 this area was included in Jackson and Wayne counties; came under Crawford County in 1829 and was attached to Green in 1833. In 1841 when Bates was organized, it included all of Vernon and did so until 1855. In 1851 there was an abortive effort to form two counties. Old Vernon 1s the official name given to the old area of Vernon County after it was reorganized in 1855, the first organization having

been declared unconstitutional in that year. "01d Vernon" existed between 1851-1855. VH, I, 206; HVH, 196; MAL, 1856-7, 681 Vernon School For Colored at Ferguson, established in 1928. SSR Veve Branch Reorganized Latter Day Saints (Vernon) Clear Creek T., organized January 17, 1892, named for Veve P.O. VH, II, 553 Veve Post Office (Vernon) Clear Creek T., named for George Mobley's daughter. Mobley owned a store at the original P.O. site. Discontinued in 1904. PG Victory School (Bates) Mound T., named by the faction that won in a fight over where to build the school. SSR Victory School (Henry) For a local figure. SSR Vine Hill School (St. Clair) For the flora. SSR Vinton (Bates) E West Point T., founded by Mr. Swink in 1867 and named for a family who owned land in that section. AHB, 267 Virgil City (Cedar Very old trading point on the north line of the

242

3

6

```
county, laid out in 1866 by B. R. Conyers and Virgil
     W. Kimball and named for Kimball.
     AMW
Virgil City (Vernon)
     Town in SE Virgil T., part of the village being in
     Cedar (see above).
     VH, II, 672
Virgil City School (Vernon)
     For the town.
     SSR
Virgil Township (Vernon)
     SE Vernon, named for the town.
     VH, II, 667; HVH, 875
Virginia (Bates)
     W Charlotte T., laid out in 1871 and named by the
     early settlers for their native state.
     AHB, 274
Virginia School (Bates)
     From the town.
     SSR
Virginia School (St. Clair)
     For the state.
     SSR
Vista Post Office (St. Clair) (later Dechard)
     N Doyal T., laid out in 1885 on land granted by John
     Dawson and George Nettleton and named for Mr. Dawson's
     daughter. Dawson came from Kentucky.
     PB-St. C, 54
Vista School (St. Clair)
     For the P.O.
     SSR
```

[

Н

243

#### •

```
PG
Wade Mill (Henry)
     Built in Tebo T., 1835 by Richard Wade.
     HHSC, 101
Wagner's Mill (St. Clair)
     Built in 1867 and named for an early settler who built
     the mill.
     HHSC, 957
Wagner School (Henry)
     Named for Jake Wagner, a local figure.
     SSR
Wagoner (Cedar)
     John Potts and John Gwinn built a store and P.O.
     about 1882 and named the place for C. M. Wagoner, a
     friend and local landowner.
     JL; AMW
Wagoner School (Cedar)
     Family name.
     SSR
Wales (Vernon)
     Shipping point on the Pleasant Hill, Nevada and Jop-
     lin Branch of the Mo. Pac. R.R. built for the farmers'
     convenience in 1888. Probably for the country Wales
     by way of one of the eight other towns in the U.S.
    of that name.
    VA, II, 678
Walker (Vernon)
     Town in central Walker T., and built when the M.K. &
    T. R.R. was built. Laid out in Dec. 1870 by the
     Walker Town Company and named for Hiram F. Walker,
```

1 -

244

Voice Post Office (Vernon)

an old and prominent citizen. VH, II, 673 Walker School (Vernon) For the town. SSR Walker Spring (Hickory) Perhaps a family name, for James Walker, primitive Baptist, a church organized in 1833 and had meetings at the home of Washington Young. GHH, 216 Walker Township (Henry) SW Henry, organized in 1873 and named for Calvin E. Walke:, early settler who came to Henry County from North Carolina. HH, 604 Walker Township (Vernon) NE Vernon, named for the town. HVH, 496 Walnut (Bates) (later Foster) Earliest name of a town founded by the Walnut Land Coal Company, July 3, 1883, later renamed Foster. Originally named for the stream and later applied to the P.O., but it had to be changed because there was already an office of that name in Missouri. AHB, 277

Walnut Branch (Vernon) Tributary of the Little Osage in Dover T., named for the trees along its banks. VH, II, 565

Walnut Creek (Henry)
Tributary of the Grand named for the trees on its
banks.
HCB, 266

Į.

đ

Walnut Creek (Bates) Tributary of the Marais des Cygnes named for the huge black wainut trees along its banks. AHB, 275 Walnut Creek Post Office (Bates) Established in 1876 and named for the stream on which it was located. Became extinct when Walnut grew up two miles away. AHB, 277 Walnut Grove School (Benton) (Cedar) S Tom T., named for a grove of trees nearby. SSR Walnut Township (Bates) SW Bates, named for the huge trees. AHB, 275 Walnut Valley School (Benton) SE Cole T., named for its location in a valley where black walnut trees grow. JRB Walton's Spur (Vernon) Connection on the Mo. Pac. R.R. to serve the fame of the Walton brothers. DF Want-a-More (St. Clair) (later Roscoe) NC Roscoe T., originally on the Osage River near the ferry (before Civil War) and named by Capt. Burgess and Mr. Manning because they wanted more people in the town. Warder (Vernon) Town on the Mo. Pac. R.R. in Coal T., named for George W. Warder, who donated the land in 1890. PB-V, 25

×.

Warsaw (Benton)

A P.O. since 1838 and county seat in WC Benton and S part of Lindsey T., on the Osage River. Organized in January 1838, the first house was built here in the fall of 1831 by Stephen A. Howser, county collector, 1835-6. Howser was responsible for getting the scat of government located here after bitter rivalry against Osage and Fristoe. He named the place for the capital city of Poland in honor of the sympathy felt by Americans at that time for Poland after its unsuccessful rising against Prussia in the 1830's. MHR, 10:209

Warsaw Island (Benton)

Large island in the Osage River opposite Warsaw. CZP, II, 379

Warsaw Male and Female Academy (Benton) Lougan and Shanklin, April 4, 1853 in McMurty Brick Building east of Warsaw; named for its coeducation. GHB, 513

Warwick Baptist Church (Vernon) Organized January 1881 and named for Warwick P.O. HVH, 849

Warwick Post Office (Vernon)

Established 1875 in SW Dover T., De Villiers as postmaster, and named by him for a shire in England. HVH, 848

Warwick School (Vernon) For the town. SSR

Washington School (Bates-2, Henry-2, St. Clair, Vernon) For George.

Washington Township (Cedar) Laid out in 1854 and named for George. WC, 390 Washington Township (St. Clair) SC St. Clair organized in 1841 and named for the "father of our country." HHSC, 1050 Washington Township (Vernon) EC Vernon and named as above. HVH, 484 Waverly (Henry) NW Henry, probably borrowed from one of the other 24 Waverly's in the U.S., descendants of the famous Waverly Abbey in Surrey, England, or for the still more famous hero of Scott's first novel. Wayland Spring (Bates) W Homer T., named for a family who owned the land where the spring was located. WNA Wayne Hollow (Benton) NE Union T., leading NE into Knobby Creek, family name for former resident of the vicinity. Weaubleau (Hickory) P.O. since 1886 located in N Weaubleau T. Platted by the Rev. Emerson Barber, minister of the Christian church, the first postmaster. He first called the village Haran for the Mesopotamian city where Abraham traveled for a generation on his migration from Ur of the Chaldees to Canaan (Gen. 11:31). Later named for the stream. GHH, 206

•

5

Weaubleau Creek (earlier Lime River; also spelled Wablo and Weablo) Tributary of the Osage in E St. Clair, rises in Hickory. The name is of Indian origin but its original meaning is not preserved. CZP, 383 n. Weaubleau Institute (Hickory) Male and female academy under the auspices of the Christian denomination built in Weaubleau in 1871. Rev. Emerson Barber was the president of the institute. Named for the town. GHH, 215, 254-5; JOT Weaubleau Township (Hickory) SW Hickory, created in 1881 out of the W side of Tyler T., named for the stream. GHH, 230 Webster School (Bates) Historical name from the Civil War days. SSR Webster School (Bates) For Daniel Webster. SSR Wego Spur (Bates) R.R. switch in Mo. Pac. R.R. in S Mt. Pleasant T., taken in 1886, now extinct. WeMott School (Bates) For Mr. T. T. WeMott, local figure. SSR Wesley Chapel (Benton) M.E. church near Lincoln named for John Wesley of England, the founder of Methodism.

249

3

L

West Boone Township (Bates) NW Bates named for Daniel Boone. AHB, 264 West Branch of Tebo Creek (Henry) Tributary of Tebo Creek in Tebo T. HHSC, 429 West Butler (Bates) Village just W of Butler in 1881 when the R.R. was built. Incorporated with Butler in 1882. BCD, 6/26/19 West Eldorado (Cedar) In the late nineteenth century a syndicate of capitalists proposed to build a city at the Nine Wonders, a cluster of springs one mile SW of ElDorado Springs, now part of ElDorado Springs. West Fairview School (Vernon) For location. SSR Westfield Presbyterian Church (St. Clair) Organized in 1873 in Monegaw T., named for its location in the W fields of the old Nesbitt farm. HHSC, 1022 West Point (Bates) (later Dana) Town 1 m. E of Kansas line in NW West Point T., laid out in 1850 and named for its being the last outfitting place after Westport Landing for settlers going S and W into the Kansas Territory and for its high point on the prairie. AHB, 266 West Point School (Bates) For the town. SSR

West Point School (Vernon) For location. SSR West Point Township (Bates) NW Bates, named for the town. AHB, 265 West Union School (Cedar) For its location. SSR West Washington School (Vernon) For location and George Washington. SSR Wheatland (Hickory) (see Plainville, U.S.A.) P.O. since 1886 in S Wheatland T., platted December 7, 1869 by M. H. Cooper and took the place of Bledsoe which was 3 m. N. Named like eight other U.S. towns of the same name for "Wheatland," near Lancaster, Pa., the home of President James Buchanan (1791-1868), since it was platted just the year after his death there on June 1, 1868. MHR, 11:173 Wheatland Township (Hickory) N Hickory, carved from Montgomery and Cross Timbers T. in 1881 and named for the town. GHH, 230 Wheatley School (Henry) For Mr. Phyllus Wheatley, a local figure. SSR Wheeling Post Office (Vernon) SW Vernon on state line in Harrison T., named for a man who had a store there.

251

1

Whig Creek (Benton) NC Alexander T., running SE into Pomme de Terre River, possibly named for the political party. Whitakerville (Benton) S Lindsey T., about 2 m. S of Warsaw, probably a family name, Whitaker. White Branch (Benton) NW Fristoe T., runs N into Little Turkey Creek, probably named for the early County Court Judge William White. JRB White Cloud (Hickory) N Wheatland T., an Indian name, Chief Mahuska (the Prophet), adviser to Black Hawk, largely responsible for Black Hawk War. Five other towns in U.S. bear this name. Inspired John G. Neihardt to write his "Song of the Messiah." (1935) White Hall School (Cedar) Family name. SSR White Hall School (St. Clair) Descriptive. SSR Whitehare (Cedar) (later Omer) In 1850's the store was owned by a Mr. Whitehare. About 1880 Clem Jordan requested the P.O. change the name to Omer. MM White Oak Creek (Henry) Tributary of Grand River in Central White Oak T., named for the trees that grew along the stream. HHSC

252

١

M

```
White Oak School (Henry)
     For the stream.
     SSR
White Oak Township (Henry)
     W Henry, organized in 1868 and named for the stream.
     HHSC, 159, 248
White Rock School (Vernon)
     For the minerals and soil.
     SSR
White School (Benton)
     E Smithton T., named for an early landowner, Judge
     William White.
     SSR
White School (Henry)
     For Jo White, a local figure.
     SSR
White's Ferry (Henry)
     Crosses Grand River at Brownington and operated by
     David White, for whom it was named. Just downstream
     from the confluence of Deepwater Creek and Grand
     River. Early day ferry ... Brownington.
     HHSC, 463; M, 1844
White's Mill (Bates)
     At Rosier in West Boone T., in 1882 and named for H.
     White.
White Spring (Benton)
     Settlement on the Osage River at White Sulphur Spring.
     On inside of the meadow on the left bank of the
     river. Named for the spring.
     CM, 1861
```

White Sulphur Spring (Benton) Medicinal spring 8 m. NW of Warsaw in Lindsey T., a noted resort until 1861. Name probably suggested by the famous White Sulphur Springs in Greenbrier County, West Virginia. GHB, 461 White Township (Benton) Organized Nov. 12, 1838 and named for Judge William White, one of the first settlers. LHB, 11 Whitley (St. Clair) (later New Tiffin) Town in E Speedwell T., laid out Nov. 1890 on land granted by B. F. Burch and named for John Whitley. Lator renamed New Tiffin. Whitley Bend (St. Clair) On Osage River in Speedwell T., named for John R. Whitley, who settled there from Virginia in 1840. HHSC, 868, 1068 Wilcox School (Bates) For Mr. M. G. Wilcox, a local figure. SSR Wild Cat Branch (Bates) Tributary of Bones Creek in SW Mound T., named for wild cats seen by early settlers. BMW Wild Cat Cave (Hickory) S of Hermitage, 100 yards in length with two branches; wild cats once inhabited the area. EIM Wild Rose School (Vernon) For the flora. SSR

254

Wilkey Creek (Vernon)

Tributary of Horse Creek in E Montevallo T., named for a settler called Wilkey who came from Ohio before 1866.

VH, II, 628

R

i i

1

1

Willhite School (Vernon)

SW Dover T., named for W. M. Willhite who gave the land. When the school was moved, it was renamed Prairie Dell School for its new location in a low place in the prairie. SSR

Williams Branch (Bates)

Tributary of Mound Creek named for Gideo Williams who settled there in an early day near this stream. BMW

Williamsburg (Cedar) (later Taylor's Store) Given for Jasper Williams who lived near the store before Taylor bought it. AMW; JAJ

Williams Creek (Benton)

Creek in central Williams T., flows SW into Cole Camp Creek, doubtless named for Ezekiel Williams. Sometimes called North Indian Creek, for its position N of Indian Creek. GHB, 455

Williams Island (Benton) Island in the Osage River just below the mouth of Deer Creek, named after Judge William White. CZP, II, 377

Williams Mill (Cedar) (later Caplinger Mills, also Sacville) Named for the pioneer owner. Built in 1842 on the Sac River and sold to Caplinger before the end of the year.

WC, 22

Williams' Switch (Vernon)

Track in Osage T., named for Frank Williams in 1900, it was put in by the Mo. Pac. R.R. to haul coal. NH

Williams Township (Benton)

NC Benton, organized in Feb. 1835, it has retained its original boundaries. Named for Ezekiel Williams, the true founder and patriarch of Benton County; he was the first Anglo-Saxon settler in the area, coming in the fall of 1830 or 1831 and settling 3 m. SW of Cole Camp. Houck's account of the man makes him one of the most interesting in early Missouri. Ezekiel Williams was a hunter employed by the Missouri Fur Company. In 1806 General Wilkinson broke up an illegal settlement established by Williams on White River. Between 1807 and 1810 he went to the headwaters of the Missouri with a large party and spent two years hunting for the Missouri Fur Company. His party of about twenty men then set out south across Colorado to the Arkansas River. Then the party split and Williams tried to take the precious furs to St. Louis. Half his group was murdeled by the Indians, and Williams took refuge with the Arapahoes for the winter. Next March, floating down the Arkansas, he was captured by the Kansas Indians who took his furs and mistreated him. Williams then reached civilization at Boonslick on Sept. 1, 1813. Williams told this story in the Missouri Gazette, Sept. 14, 1816. His story is corroborated by testimony given in a report by Major George C. Sibley to

Covernor Clark, Nov. 30, 1813. A highly romantic and largely inaccurate version of Williams' exploits was printed in David H. Coyner, The Lost Trappers: Α Collection of Interesting Scenes and Events in the Rocky Mountains (Cincinnati, 1855). A judicious article separating fact from fiction is in Mo. Historical Society Col. Vol. 4 (1912-13), pp. 194-208. The most thoroughly documented and complete version of Williams' exploits, including his settling in Benton County, is in Frederic E. Voelker, "Ezekiel Williams" in LeRoy R. Hafer, The Mountain Men and the Fur Trade of the Far West, IX, 393-409, (Glendale, Calif. 1972). Also see Thomas James - Three Years Among the Indians and Mexicans. In 1820 this old Kentuckian was living on the Missouri River, 5 miles above Franklin, and it was from his residence that William Becknell set out on his famous mission to begin the Santa Fe Trade. In 1830 he led the way to Benton County and organized it. LW, 10; HHM, I, 201; III, 93 Willow Branch (Bates) Tributary of Double Branch, named for the trees growing along the banks; tributary of the Osage. WRM; CZP, 385 n Willow Branch (Henry) Tributary of Deepwater Creek in SW Davis T., named

for the trees. HESC, 458

Willow Branch (Vernon)

Tributary of the Marmaton in NW Osage T., named for willow trees along its banks. MJ

```
Willow Branch Church (Bates) (earlier Union Church)
     Given in 1880 when a new building was built on the
     Willow Branch.
     HCB, 848
Willow Branch School (3) (Bates)
     For the stream.
     SSR
Willow Branch School (Henry)
     For the stream.
     SSR
Willow Grove School (Vernon)
     Fur the tree.
     SSR
Willow Tree School (Bates)
     For the tree.
     SSR
Willowville (Cedar)
     Trading point established about 1905 in N Cedar,
     named for the tree.
     GH, JAJ
Wilson Hollow (Benton,
     N Lindsay T., leading W into Little Tebo Creek, a
     family name.
Wilson's Branch (Vernon)
     Tributary of West Fork of Clear Creek, named for Col.
     Wilson, who returned whence he had come (to Virginia)
     during the Civil War.
     MBN
Wilson School (Hickory)
     See Frairie Grove School.
     SSP
```

.

Winchell (Henry) Switch on the K.C. & S. R.R. in the S Honey Creek T., named for one of the officials of the R.R. by the company. NBC Wind Cave (Benton) For the current of air rushing from its mouth. GHB, 457 Windsor (Henry) (earlier Belmont; then Spring Grove) Given by Robert Means, a reader of English history who suggested the name after Windsor Castle on the Thames River. Founded by R. F. Taylor in 1839 on Section 5 known in Meadow County history as the "Bottom." HHSC, 384 Windsor School (Henry) For the town. SSR Windsor Township (Henry) NE Henry, organized in 1868 and reorganized in 1873, named for the town. HHSC, 374, 377 Wisdom (Benton) P.O. since 1899 in W Alexander T., named for A. J. Wisdom, local resident. MHR, 10:210 Wisdom Post Office (St. Clair) Jackson T., near Baker, established about 1880 and named for postmaster. Now extinct. WLC

259

EA

```
Wiseman School (Benton)
     SE Union T., family name.
     JRB
Wolf Branch (Bates)
     Tributary of Cottonwood Creek in SW New Home T., named
     for two brothers who settled near this stream before
     the Civil War.
     BMW
Wolf Branch Hollow (Benton)
     N Union T., leading NE into Big Deer Creek, named for
     the many wolves found here by early settlers.
Wolf Mound (Bates)
     SW Homer T., named for a family who settled before
     the war.
Wolf School (Vernon)
     For the town.
     SSR
Wolfe Post Office (Vernon)
     Established in Henry T., 1889 and named for Moses
     Wolfe, a Baptist preacher who settled there about
     1869.
     CWW
Wolfe's Mill (St. Clair)
     S Dallas T., built in 1844 by R. Eads and Francis
     Yoast who sold it to John J. C. Wolfe for whom it
     was named.
     HHSC, 1047
Woodland School (Bates)
     For flora.
     SSR
```

٦.

f

```
Woods School (Vernon)
     For local figure.
     SSR
Worland (Bates)
     Town on the St. L. & E. R.R. laid out Sept. 4, 1383
     by Arch L. Sims and James M. Tucher and named for
     Harry Worland, a druggist who went to Kansas to evade
     prosecution for violation of the liquor laws.
     BCD, 5/18/16
Worland School (Bates) (2)
     For the town.
     SSR
Writsburg (Bates)
     Filling station on Highway 71 established about 1930
     by Fred Wright.
     RJ
Wright School (Cedar)
     Family name.
     SSR
Wright's Creek (St. Clair) (earlier Buckeye Creek)
     Given for William P. Wright who settled on the banks
     in early days.
     CZP, II, 381 n.
Wright's Creek Baptist Church (St. Clair)
     NW Jackson T., organized in Feb. 1866 by Rev. William
     P. Wright and Rev. C. V. Maddox. Named for its loca-
     tion near Wright Creek.
     HHSC, 1041
Wright's Creek School (St. Clair)
     For the stream.
     SSR
```

Į,

Wright's Island (Benton) Island in Osage River in bend just above the mouth of Grand River, probably named for Wright's Creek in St. Clair County, a few miles up stream. CZP, II, 379 Wyatt's Grove (St. Clair) E Roscoe T., named for a family who lived near the grove and settled here before the war. HHSC, 857 Yeager (Benton) P.O. 1896-99, an old settlement on the site of Bledsoe's Landing on the Osage River, 1½ m. above Warsaw; named for Yeager or Yearger, an early settler who started a store there about 1831. LHB, 16 Yeager School (Benton) S Cole T., named for the former village. JRB Yocum (Bates) Town in Walnut T., named for G. P. Yocum, an early settler. Now extinct. WRM Yolo Post Office (Henry) N Springfield T., established in the store of C. C. Masters and named for Yolo, California, where his son received his mail. JS Youngtown (Cedar) Trading point established in the early '90's and named for Bud Young who owned the land. GH; JAJ

```
Yungar River
     Name for Niangua River on early maps. See Bradbury's
     Map and Carte Geographique, Statistique et Historique
     Du Missouri (1822).
Zener's Mill (St. Clair)
     Mill near where New Tiffin now is; established in
     1887 or 1888 by David G. Zener (1836-1907) who came
     here from Indiana in 1879. Now extinct.
     B7
Zinc (Benton)
     Post Office in 1901 in S part of the county, probably
     named for the zinc deposits in the area.
     EJH
Zinn's Mill (Bates)
     Elkhart T., named for Merrit Zinn who helped build
     the mill in 1870.
    HCB, 826
Zinn's Mill (Cedar) (later Pleasant View)
     Named for the founder of the mill built on Cedar
    Creek in the 1850's.
    JAG; JAJ
Zodiac (Vernon)
     Town laid out in Sept. 1881 by Moses Isenhouse and
    named for the adjoining springs.
    HVH, 861
```

l

3

١.

#### III

### TABULATION OF PLACE NAMES IN HISTORICAL GAZETTEER

#### Rivers

| River                   | County                | Named for                      |
|-------------------------|-----------------------|--------------------------------|
| Grand River             | Henry                 | size - French                  |
| Little Osage River      | Vernon                | Little Osage Indians           |
| Little Pomme de Terre   | Hickory and<br>Benton | Big Pomme de Terre<br>and size |
| Little Niangua River    | Hickory               | French & Niangua R.            |
| Marais des Cygnes River | Bates                 | French                         |
| Marmaton River          | Vernon                | French - Indian                |
| Miami River             | Bates                 | Indians                        |
| Niangua River           |                       | Indians - French               |
| Osage River             |                       | Indians                        |
| Pomme de Terre River    |                       | flora                          |
| Sac River               |                       | Indians                        |
| Tebo Creek              |                       | French                         |
| Weaubleau Creek         | Hickory and<br>Benton | Indians                        |
|                         |                       | Tudiana                        |

Yungar River

•

Ĩ

3

ľ

.

11

•

Indians

# Streams and Creeks

| Streams/Creeks    |  |  |  |
|-------------------|--|--|--|
| Alder Creek       |  |  |  |
| Archer Creek      |  |  |  |
| Ballou's Branch   |  |  |  |
| Barker's Creek    |  |  |  |
| Bear Creek        |  |  |  |
| Dear Creek        |  |  |  |
| Beaver Creek      |  |  |  |
| Bee Branch        |  |  |  |
| Big Euffalo Creek |  |  |  |
| Big Coon Creek    |  |  |  |
| Big Deer Creek    |  |  |  |
| Big Mill Creek    |  |  |  |
| Dig Nonegaw Creek |  |  |  |
| birch Branch      |  |  |  |
| Bird Branch       |  |  |  |
| Black Oaks Creek  |  |  |  |
| Blue Branch       |  |  |  |
| Lone Fork Creek   |  |  |  |
| Boone Branch      |  |  |  |
| Brush Creek       |  |  |  |
| Brush Creek       |  |  |  |
| Brushy Branch     |  |  |  |
| Brushy Branch     |  |  |  |
| Brushy Creek      |  |  |  |
| Brushy Creek      |  |  |  |
| Buck Branch       |  |  |  |
| Buckeye Creek     |  |  |  |
| Buffalo Creek     |  |  |  |
| Burnett's Branch  |  |  |  |
| Byler Branch      |  |  |  |
| Camp Branch       |  |  |  |
| Camp Branch       |  |  |  |

Þ

N

! •

ĩ

1

I

ł

| and creeks |                 |
|------------|-----------------|
| County     | Named for       |
| Cedar      | flora and fauna |
| Benton     | family          |
| Benton     | local figure    |
| Henry      | local figure    |
| St. Clair  | Indian chief    |
| Cedar      | fauna           |
| Benton     | fauna           |
| Henry      | fauna           |
| Benton     | fauna           |
| St. Clair  | fauna           |
| Benton     | fauna           |
| Hickory    | mill            |
| St. Clair  | Indian          |
| Vernon     | flora           |
| Benton     | family          |
| llenry     | flora           |
| Benton     | water color     |
| Bates      | local figure    |
| Benton     | local figure    |
| Benton     | flora           |
| St. Clair  | flora           |
| Bates      | flora           |
| Henry      | flora           |
| Benton     | flora           |
| lienry     | flora           |
| Benton     | fauna           |
| St. Clair  | flora           |
| Benton     | fauna           |
| Bates      |                 |
| Benton     | Boyler's Mill   |
| Bates      | for camps       |
| Henry      | for camps       |
|            |                 |

| Streams/Creeks     | County               | Named for       |
|--------------------|----------------------|-----------------|
| Camp Branch        | Vernon               | for camps       |
| Cardinal River     | Benton               | fauna           |
| Cedar Creek        | Cedar                | flora           |
| Cedar Creek        | Henry                | flora           |
| Charlow Branch     | Vernon               | Biblical-Indian |
| Cherry Creek       | Cedar                | flora           |
| Childers Creek     | Cedar                | local figure    |
| Clark Creek        | Benton               | family          |
| Clear Creek        | Cedar                | water           |
| Clear Creck        | Vernon, St.<br>Clair | water           |
| Clear Creek        | Benton               | water           |
| Coal Bank Branch   | Vernon               | mineral         |
| Coal Branch        | Henry                | mineral         |
| Coal Creek         | Vernon               | mineral         |
| Cole Camp Creek    | Benton               | ?               |
| Conley Branch      | Benton               | family          |
| Coon Creek         | St. Clair            | fauna           |
| Coon Creek         | Bates                | fauna           |
| Cooney Creek       | Benton               | fauna           |
| Cooper Creek       | Henry                | local figure    |
| Cottonwood Branch  | Bates                | flora           |
| Cottonwood Branch  | Henry                | flora           |
| Cottonwood Branch  | Vernon               | flora           |
| Cove Creek         | lienry               | settler         |
| Crane Creek        | Henry                | settler         |
| Deadwood Branch    | Vernon               | flora           |
| Deep Creek         | Benton               | description     |
| Deep Slough Branch | Bates                | description     |
| Deepwater Creek    | Henry-Bates          | description     |
| Deer Creek         | Bates                | fauna           |
| Deer Creek         | Cedar                | fauna           |
| Deer Creek         | Henry                | fauna           |
|                    |                      |                 |

li

7

11

đ

11

Í

l

l

•

| Streams/Creeks              | County             | Named for       |
|-----------------------------|--------------------|-----------------|
| Deer Creek                  | Hickory            | fauna           |
| Dillon Creek                | Henry              | settler         |
| Double Branch               | Bates              | description     |
| Drywood Branch              | Vernon             | flora           |
| Duck Creek                  | Benton             | fauna           |
| Duck Creek                  | Benton             | fauna           |
| Dumpling Creek              | Henry              | flora           |
| Duncan Creek                | Vernon             | local figure    |
| Duren Creek                 | Benton             | local figure    |
| East Fork                   | Cedar              | description     |
| East Fork (Eennett's Creek) | Bates              | description     |
| Last Fork (Tebo Creek)      | Benton, Henry      | description     |
| East Otter Creek            | Henry              | for Otter Creek |
| Elk Creek                   | Benton             | fauna           |
| Elk Fork                    | Bates              | fauna           |
| Ellis Branch                | Vernon             | local figure    |
| Feaster Branch              | Benton             | local figure    |
| Field's Creek               | Henry              | local figure    |
| Fishing Branch              | Bates              | fauna           |
| Fishing Hollow Branch       | Henry              | fauna           |
| Fish Lake                   | Bates              | fauna           |
| Flat Creek                  | Benton             | description     |
| Flat Rock Creek             | Benton             | rocks           |
| Fleming Branch              | Benton             | local figure    |
| Fly Creek                   | Vernon             | fauna           |
| Foland's Branch             | Vernon             | local figure    |
| Gallinipper Creek           | St. Clair          | fauna           |
| Goddard Branch              | Bates              | local figure    |
| Grand Daddy's Branch        | Henry              | local figure    |
| Gut Creek                   | Vernon             | shape           |
| hackberry Creek             | Vernon             | flora           |
| Hallico River               | Hickory,<br>Benton |                 |

Ĺ

4

(

| Streams/Creeks   | County    | Named for     |
|------------------|-----------|---------------|
| Haw Creek        | Benton    | flora         |
| Hawkind Branch   | Vernon    | local figure  |
| Hay Creek        | Henry     | flora         |
| Helton Branch    | Benton    | local figure  |
| Hickory Branch   | Bates (2) | flora         |
| Hightower Branch | Vernon    | local figure  |
| Hog Branch       | Bates     | fauna         |
| Hogles' Creek    | Benton    | local figure  |
| Honey Creek      | Henry     | fauna         |
| Horn Branch      | Benton    |               |
| Horse Creek      | Cedar     | fauna         |
| Horse Lot Branch | Bates     | fauna         |
| Noyle's Branch   | Vernon    | local figure  |
| Huffman's Creek  | Hickory   | settler       |
| Indian Creek     | Benton    | relics        |
| Jack Branch      | Eenton    | settlers      |
| Johnson Branch   | Benton    | family        |
| Jordan Creek     | Cedar     | Biblical      |
| Journey's Branch | Vernon    | local figure  |
| Kitten Creek     | Vernon    | fauna         |
| Knabbs Creek     | Bates     | settler       |
| Knobby Creek     | Benton    | situation     |
| Lady Branch      | Vernon    | settler (Fr.) |
| Lake Creek       | Benton    | situation     |
| Lake Creek       | Henry     | settler       |
| Landon Branch    | Vernon    | family        |
| Lauder Branch    | Vernon    | family        |
| Lemon Branch     | Benton    |               |
| Light Creek      | St. Clair |               |
| Lime River       | St. Clair | description   |
| Limestone Branch | Bates     | description   |
| Lindley Creek    | Hickory   | local figure  |
| Lipe Pranch      | Vernon    | pioneer       |
|                  |           |               |

.

ł

**. . . .** 

•

•

.

| Streams/Creeks                  |
|---------------------------------|
| Little Brush Creek              |
| Little Clear Creek              |
| Little Coon Creek               |
| Little Cynthia Branch           |
| Little Deer Creek               |
| Little Deer Creek               |
| Little Drywood                  |
| Little Hogles Creek             |
| Little Mill Creek               |
| Little Monegaw                  |
| Little Niangua River            |
| Little Osage River              |
| Little Robinson Creek           |
| Little Tebo                     |
| Little Tebo Creek               |
| Little Turkey Creek             |
| Little Weaubleau                |
| Lone Oak Branch                 |
| Lost Branch                     |
| Lost Creek                      |
| McCall's Branch                 |
| McCarty Creek                   |
| McCoy's Branch                  |
| McDougal Branch                 |
| McFlish Branch                  |
| McHenzie's Branch               |
| Mcgill's Branch                 |
| Telton's Branch                 |
| Franch                          |
| rank                            |
| branch                          |
| $\mathbb{C} \in \mathcal{C}(k)$ |

County St. Clair Vernon St. Clair Vernon Bates Hickory Vernon Benton Hickory St. Clair Hickory Vernon Vernon Henry Benton Eenton Hickory Bates Vernon Vernon Benton Vernon Vernon Vernon Bates Vernon Vernon Vernon Vernon Hickory Vernon Bates Bates

Named for flora another stream fauna local figure fauna fauna flora settler Indian large Niangua Robinson Creek French Tebo (French) Turkey Creek Weaubleau Creek flora description description local figure settler settler settler settler settler settler settler

description early mill

settler

settler

minerals

Streams/Creeks Mine River Mingo Creek Minnow Branch Minor Creek Minson Creek Mission Branch Montgomery Branch Moore's Branch Mormon Fork Creek Mossy Creek Mound Branch Muddy Creek Mulberry Branch Mulberry Creek Nelson Creek Nigger Creek Norris Fork North Double Branch North Indian Creek Old Town Branch Opossum Branch Otter Creek Panther Creek Pea Branch Pecan Branch Persimmon Creek Peshaw Creek Peter Creek Pleasant Run Branch Plum Branch Polecat Creek Prairie Creek Pretty Bob Creek

»Í

Named for County minerals St. Clair Indians Bates fauna Benton local figure Henry settler Henry settlement Bates for township Hickory settler Vernon settlers Bates Benton flora description Bates St. Clair description Bates flora flora Vernon settler Henry mineral Benton settler Henry description Bates Indian Benton Osage village Vernon fauna Bates fauna Henry fauna Bates flora Vernon flora Bates Benton tree Vernon Indian settler Bates situation Vernon flora Bates fauna Cedar situation Benton local figure Henry

| Streams/Creeks            | County    |  |
|---------------------------|-----------|--|
| Pryor Creek               | Vernon    |  |
| Rain River (Hogles Creek) | Benton    |  |
| Reed's Branch             | Vernon    |  |
| Reid's Creek              | St. Clair |  |
| Rickey Creek              | St. Clair |  |
| Ritter Branch             | Benton    |  |
| Robinson Creek            | Vernon    |  |
| Root Branch               | Bates     |  |
| Ross Creek                | Benton    |  |
| Roundtree Branch          | Vernon    |  |
| Salt Creek                | St. Clair |  |
| Sand Creek                | Henry     |  |
| Sarvis Branch             | Benton    |  |
| Shaw Branch               | Bates     |  |
| Shiloh Branch             | Vernon    |  |
| Silver Creek              | Cedar     |  |
| Sims' Creek               | St. Clair |  |
| Snag Creek                | Cedar     |  |
| South Double Branch       | Bates     |  |
| Sparrowfoot Creek         | Henry     |  |
| Sprague's Branch          | Vernon    |  |
| Spring Branch             | Benton    |  |
| Spring Creek              | Bates     |  |
| Spring Creek              | Benton    |  |
| Spring Creek              | Cedar     |  |
| Spy Branch                | Bates     |  |
| Starett Creek             | Benton    |  |
| Stark's Creek             | Hickory   |  |
| Stewart's Creek           | Bates     |  |
| Stone Coal Branch         | Vernon    |  |
| Stone's Slough            | Bates     |  |
| Straight Branch           | Bates     |  |
| Sturgis Branch            | Vernon    |  |

Named for local figure description local figure local figure family family early settlers flora settlers local figure description description flora local figure Biblical mineral settler descriptive descriptive shape local figure description description description description mound family local figure local figure mineral settler descriptive settler

| Streams/Creeks               | County    | Named for    |  |
|------------------------------|-----------|--------------|--|
| Sugar Creek                  | Bates     | flora        |  |
| Summers' Branch              | Vernon    | settlers     |  |
| Swamp River                  | Vernon    | situation    |  |
| Swan Branch                  | Bates     | fauna        |  |
| Sycamore Branch              | Bates     | flora        |  |
| Teel's Branch                | Vernon    | local figure |  |
| Tolley's Branch              | Vernon    | settler      |  |
| Town Branch                  | Bates     | town         |  |
| Town Creek                   | Henry     | town         |  |
| Townsend's Branch            | Vernon    | settlers     |  |
| Trap Branch                  | Henry     | descriptive  |  |
| Trinity Branch               | Hickory   | descriptive  |  |
| Tucker's Branch              | Vernon    | settler      |  |
| Turkey Creek                 | Benton    | fauna        |  |
| Turkey Creek                 | Hickory   | fauna        |  |
| Turkey Creek                 | St. Clair | fauna        |  |
| Turnback River               | Cedar     | descriptive  |  |
| Turpin Branch                | Benton    | family       |  |
| Two Mile Branch              | Vernon    | length       |  |
| Underwood Branch             | Vernon    | local figure |  |
| Vermilion Creek              | Benton    | color        |  |
| Walnut Branch                | Vernon    | flora        |  |
| Walnut Creek                 | Henry     | flora        |  |
| Walnut Creek                 | Bates     | flora        |  |
| West Branch of Tebo<br>Creek | Henry     | direction    |  |
| Whig Creek                   | Benton    | politics     |  |
| White Branch                 | Benton    | local figure |  |
| White Oak Creek              | Henry     | flora        |  |
| Wild Cat Branch              | Bates     | flora        |  |
| Wilkey Creek                 | Vernon    | settlers     |  |
| Williams Branch              | Bates     | settlers     |  |
| Williams Creek               | Benton    | settlers     |  |
|                              |           |              |  |

•

C

1

[•]

•

| Streams/Creeks  | County    | Named for    |   |
|-----------------|-----------|--------------|---|
| Willow Branch   | Bates     | flora        | • |
| Willow Branch   | Henry     | flora        |   |
| Willow Branch   | Vernon    | flora        |   |
| Wilson's Branch | Vernon    | local figure |   |
| Wold Branch     | Bates     | local figure | • |
| Wright's Creek  | St. Clair | settlers     |   |
|                 |           |              |   |

4

l

1

Ч

•

#### Counties

| County  |
|---------|
| Bates   |
| Benton  |
| Cedar   |
| Henry   |
| Hickory |
| Meadow  |
| Rives   |

[•]

ká

1

 $\bullet$ 

6

•

•

•

Rives St. Clair Vernon national politician national figure creek national figure national figure ideal national figure national figure national figure

. . . . .

Named For

Ferries

Name Browning's Ferry Heath's Ferry Hoffman's Ferry People's Ferry Power's Ferry Son's Ferry Taber's Ferry Thornton's Ferry Upper Ferry White's Ferry

•

ķ

4

C

(

Н

Named for County local figure Henry St. Clair operator St. Clair operator Benton owners Benton operator land owner Vernon St. Clair operator Henry operator Benton descriptive Henry operator

## Land Forms

| Land Form                       |  |  |  |
|---------------------------------|--|--|--|
| Barber Hollow                   |  |  |  |
| Bender's Field                  |  |  |  |
| Berry Bend                      |  |  |  |
| Big Coal Bank                   |  |  |  |
| Blue Mounds                     |  |  |  |
| Brickley Hollow                 |  |  |  |
| Brill's Hill                    |  |  |  |
| Brushy Mound                    |  |  |  |
| Brushy Mound                    |  |  |  |
| Buckley Hollow                  |  |  |  |
| Cal Waldo Bend                  |  |  |  |
| Collen's Ford                   |  |  |  |
| Crawfish Hollow                 |  |  |  |
| Crescent Hill Lake              |  |  |  |
| Crow Island                     |  |  |  |
| Dan Waldo Bend                  |  |  |  |
| Davison Bend                    |  |  |  |
| Dodson Mounds                   |  |  |  |
| Double Lake                     |  |  |  |
| Durham Hollow                   |  |  |  |
| Goose Lake                      |  |  |  |
| Goose Lake                      |  |  |  |
| Halley's Bluff                  |  |  |  |
| Hamlin's Mound                  |  |  |  |
| Harris Bend                     |  |  |  |
| Heath's Bend                    |  |  |  |
| Head of steamboat<br>navigation |  |  |  |
| Hogan's Crossing                |  |  |  |
| Hoffman Bend                    |  |  |  |
| Holloway Island                 |  |  |  |
|                                 |  |  |  |

1 11-

li

1

11

 $\mathbf{C}$ 

•

•

۲

•

| County   |   | Named       | for    |  |
|----------|---|-------------|--------|--|
| Benton   |   | family      |        |  |
| Benton   |   | family      |        |  |
| St. Clai | r | family      |        |  |
| Henry    |   | size        |        |  |
| Vernon   |   | appearance  |        |  |
| Benton   |   | family      |        |  |
| Benton   |   | local       | figure |  |
| Bates    |   | flora       |        |  |
| Vernon   |   | flora       |        |  |
| Benton   |   | local       | figure |  |
| St. Clai | r | local       | figure |  |
| Vernon   |   | local       | figure |  |
| Benton   |   | fauna       |        |  |
| Bates    |   | town        |        |  |
| St. Clai | r | local       | figure |  |
| St. Clai | r | local       | figure |  |
| St. Clai | r | local       | figure |  |
| Vernon   |   | local       | figure |  |
| Bates    |   | descriptive |        |  |
| Benton   |   | fauna       |        |  |
| Bates    |   | fauna       |        |  |
| Henry    |   | fauna       |        |  |
| Vernon   |   | local       | figure |  |
| Vernon   |   | local       | figure |  |
| St. Clai | r | local       | figure |  |
| Benton   |   | local       | figure |  |
| Vernon   |   | description |        |  |
| Vernon   |   | local       | figure |  |
| St. Clai | r | local       | figure |  |
| Benton   |   | local       | figure |  |
|          |   |             |        |  |

| Land Forms             | County       | Named for       |
|------------------------|--------------|-----------------|
| Horseshoe Bend         | St. Clair    | shape           |
| Horseshoe Lake         | Henry        | shape           |
| Horseshoe Lake         | Vernon,Bates | shape           |
| Howard's Mound         | Vernon       | local figure    |
| Island Slough          | Bates        | descriptive     |
| "La Hulta"             | St. Clair    | French          |
| Lake George            | Henry        | settler         |
| Lake of the Ozarks     | Benton       | hills           |
| Lake Sac-Osage         | St. Clair    | rivers          |
| Large Prairie          | Vernon,Cedar | size            |
| Letiembre Hill         | Vernon       | descriptive     |
| Lundley Prairie        | Cedar        | family          |
| Lindley Prairie School | Cedar        | family          |
| Little Lake            | Henry        | local figure    |
| Matlock Hollow         | Benton       | residents       |
| May Hollow             | Benton       |                 |
| Monegaw Cave           | St. Clair    | springs         |
| Moon Lake              | Vernon       | shape           |
| Mound Lake             | Bates        | descriptive     |
| Oak Hunter Hollow      | Benton       | flora, fauna    |
| Ozark Mountains        |              | Indians, French |
| Peal Bend              | Benton       | settler         |
| Picnic Hollow          | Benton       | use             |
| Pleasant Hill          | Hickory      | situation       |
| Pole Hollow            | Benton       | flora           |
| Prairie Lake           | Bates        | location        |
| Rapids de Kaw          | Vernon       | French          |
| Rock House             | St. Clair    | description     |
| Round Mound            | Bates        | shape           |
| Sacosage Lake          | St. Clair    | descriptive     |
| Scott Hollow           | Benton       | landowner       |
| Shawnee B <b>en</b> d  | Benton       | Indians         |

.

L

Z

¢

| Land Forms          | County    | Named for    |
|---------------------|-----------|--------------|
| Short School Hollow | Benton    | school       |
| Smith Bend          | St. Clair | family       |
| Spry Hollow         | Benton    |              |
| Spy Mound           | Bates     |              |
| Stevenson Hollow    | Benton    | family       |
| Stutt's Lake        | Vernon    | landowner    |
| Sugar Camp Hollow   | Benton    | flora        |
| Tally's Bend        | St. Clair | local figure |
| Thatcher Hollow     | Benton    | family       |
| Timbered Hill       | Vernon    | description  |
| Tucker's Lake       | Vernon    | local figure |
| Twin Mounds         | Vernon    | description  |
| Wayne Hollow        | Benton    | family       |
| Warsaw Island       | Benton    | town         |
| Whitley Bend        | St. Clair | settler      |
| Wild Cat Cave       | Hickory   | fauna        |
| Williams Island     | Benton    | local figure |
| Wilson Hollow       | Benton    | family       |
| Wind Cave           | Benton    | descriptive  |
| Wold Branch Hollow  | Benton    | fauna        |
| Wolf Mound          | Bates     | family       |
| Wright's Island     | Benton    | creek        |
|                     |           |              |

#### Mills

| Austin's Mill   |
|-----------------|
| Bells Mill      |
| Bells Mill      |
| Blakely's Mill  |
| Blakely's Mill  |
| Boyler's Mill   |
| Boot's Mill     |
| Brown's Mill    |
| Caplinger Mill  |
| Carrsville      |
| Cedar Mill      |
| Chorette's Mill |
| Cogswell Mill   |
| Collins Mill    |
| Cook's Mill     |
| Cook's Mill     |
| Crow's Mill     |
| Diamond Mill    |
| Dixon's Mill    |
| Dunnegan's Mill |
| Cardner's Mill  |
| Garrett's       |
| Goddard's Mill  |
| Haymaker's Mill |
| Hill's Mill     |
| Howard's Mill   |
| Jackson's Mill  |
| Kinsey's Mill   |
| Kreissel's Mill |
| Lafker Hill     |
|                 |

1

1

L

1

1

6

Name

| nii 10    |                     |  |  |
|-----------|---------------------|--|--|
| County    | Named for           |  |  |
| Vernon    | builder             |  |  |
| Bates     | builder             |  |  |
| Cedar     | builder             |  |  |
| St. Clair | owner               |  |  |
| Cedar     | builder             |  |  |
| Benton    | owner               |  |  |
| St. Clair | owner               |  |  |
| St. Clair | owner and operator  |  |  |
| Cedar     | owner               |  |  |
| Henry     | settler             |  |  |
| Cedar     | creek               |  |  |
| Bates     |                     |  |  |
| Vernon    | local figure        |  |  |
| llenry    | builder             |  |  |
| Cedar     | builder             |  |  |
| Henry     | builder             |  |  |
| Cedar     | owner               |  |  |
| Bates     | emblematic          |  |  |
| Henry     | owner               |  |  |
| Cedar     | settler and builder |  |  |
| St. Clair | builder             |  |  |
| Benton    | builder             |  |  |
| Bates     | local figure        |  |  |
| Bates     | owner               |  |  |
| St. Clair | owner               |  |  |
| St. Clair | operator            |  |  |
| Henry     | builder             |  |  |
| Henry     | builder             |  |  |
| Benton    | builder             |  |  |
| Bates     | local figure        |  |  |
|           |                     |  |  |

| Name             | County    | Named for    |
|------------------|-----------|--------------|
| Lutsenhizer Mill | Bates     | settler      |
| McNeil's Mill    | Vernon    | builder      |
| Martin's Mill    | Vernon    | settler      |
| Monegaw Mill     | St. Clair | town         |
| Owens Mill       | Cedar     | owner        |
| Pape's Mill      | St. Clair | owner        |
| Powers Mill      | Bates     | owner        |
| Ritchie          | St. Clair | builder      |
| Settle Ford Mill | Bates     | settler      |
| Smith Mill       | Benton    | settler      |
| Snyder Mill      | St. Clair | builder      |
| Taberville Mill  | St. Clair | town         |
| Talley's Mill    | St. Clair | family       |
| Wade Mill        | Henry     | builder      |
| Wagner's Mill    | St. Clair | builder      |
| White's Mill     | Bates     | local figure |
| Williams Mill    | Cedar     | builder      |
| Wolfe's Mill     | St. Clair | owner        |
| Zener's Mill     | St. Clair | operator     |
| Zinn's Mill      | Bates     | builder      |
| Zinn's Mill      | Cedar     | builder      |

E1

ķ.

1

•

•

•

#### Prairies

| Prairies            |
|---------------------|
| Allen's Prairie     |
| Fifteen Mile        |
| Hogles' Creek       |
| King's Prairie      |
| Large Prairie       |
| Lindley Prairie     |
| Round Prairie       |
| Six Mile Prairie    |
| Square Prairie      |
| Ten Mile            |
| Twelve Mile Prairie |
| Thirty-five Mile    |

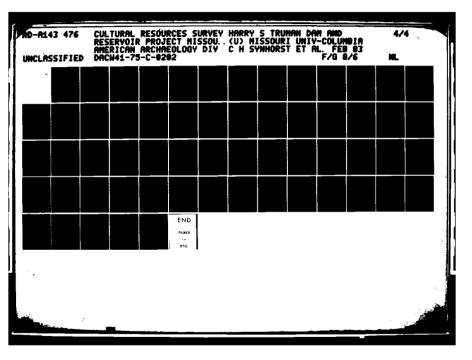
Named for County family St. Clair length Benton creek Hickory St. Clair family Vernon size family Cedar descriptive Vernon descriptive Henry St. Clair shape length Henry Bates and length Hickory length Hickory


#### Churches

| Name                               | County    | Named for      |
|------------------------------------|-----------|----------------|
| Adobe Church                       | Henry     | construction   |
| Antioch Christian Church           | Hickory   | Biblical       |
| Antioch Church                     | Hickory   | Biblical       |
| Arbor Grove M.E. Church<br>South   | Vernon    | arbor          |
| Bear Creek Church                  | Henry     | creek          |
| Bethel Church                      | Benton    | Biblical       |
| Bethel Church                      | St. Clair | Biblical       |
| Bethel M.E. Church                 | Vernon    | Biblical       |
| Bethlehem Baptist Church           | Henry     | Biblical       |
| Blakey Church                      | Vernon    | builder        |
| Bronaugh Church                    | Henry     | local figure   |
| Brownington Presbyterian<br>Church | Henry     | town           |
| Brushy Church                      | Henry     | creek          |
| Brushy M.E. Church                 | Henry     | creek          |
| Camp Branch Church                 | Henry     | creek          |
| Camp Eranch M.E. Church            | Henry     | creek          |
| Carsville Union Church             | Henry     | town and unity |
| Cedar Church                       | Cedar     | creek          |
| Cedar Grove Church                 | Benton    | flora          |
| Clear Creek Church                 | Benton    | creek          |
| Coon Creek Church                  | St. Clair | creek          |
| Cove Creek Baptist<br>Church       | Bates     | creek          |
| Double Branch Church               | Bates     | stream         |
| Durnell Chapel                     | Hickory   | tamily         |
| East Liberty M.E. Church           | Vernon    | ideal          |
| Fairview Church                    | Bates     | situation      |
| Fairview Church                    | Vernon    | situation      |
| Forrest Chappel                    | Hickory   | situation      |
| Fowler Chapel                      | Benton    | local figure   |
|                                    |           |                |

ł

•





ē

MICROCOPY RESOLUTION TEST CHART NATIONAL BUREAU OF STANDARDS-1963-A

| Name                                       | County    | Named for                 |
|--|-----------|---------------------------|
| Freedom Church                             | Henry     | local ideal               |
| Harmony Mission                            | Bates     | ideal                     |
| Hickory Grove Church                       | Henry     | flora                     |
| High Hill Church                           | St. Clair | location                  |
| Hoover Chapel                              | Vernon    | local family              |
| Kidd's Chapel                              | St. Clair | local figure              |
| LaDue Church                               | Henry     | town                      |
| Liberty Baptist Church                     | Vernon    | ideal                     |
| Liberty Church                             | Hickory   | ideal                     |
| Liberty Church                             | St. Clair | for a school              |
| Little Niangua Baptist<br>Church           | Hickory   | river                     |
| Long Ridge Church                          | St. Clair | situation                 |
| Macedonia Church                           | Hickory   | Biblical                  |
| McKill's Chapel                            | Vernon    | local figure              |
| M & P Church                               | Hickory   | descriptive               |
| Montrose Cumberland<br>Presbyterian Church | Henry     | descriptive               |
| Mount Carmel Church                        | Henry     | Biblical                  |
| Mt. Carmel M.E. Church                     | Bates     | Biblical                  |
| Mt. Hebron Baptist<br>Church               | Vernon    | Biblical                  |
| Mount Hope Baptist<br>Church               | Henry     | situation                 |
| Mt. Olivet Church                          | Benton    | Biblical                  |
| Mt. Olivet Church                          | Henry     | Biblical                  |
| Mt. Olivet Church                          | St. Clair | Biblical                  |
| Mt. Pleasant Church                        | Benton    | for school                |
| Mt. Pleasant Church                        | Henry     | situation                 |
| Mt. Taber Christian<br>Church              | St. Clair | Biblical                  |
| Mt. Vernon M.E. Church                     | Vernon    | George Washington<br>home |
| Mt. Zion Baptist Church                    | Henry     | Biblical                  |

Į

6

•

| Name  | County    | Named for          |
|---|-----------|--------------------|
| Mt. Zion M.E. Church                                    | Henry     | Biblical           |
| Moxley Chapel   | Benton    | settler            |
| Oak Grove Baptist Church                                | Vernon    | flora              |
| Olive Branch Baptist<br>Church                          | Vernon    | Biblical           |
| Pleasant Grove Baptist<br>Church                        | Henry     | flora              |
| Pleasant Grove Baptist<br>Church                        | St. Clair | location           |
| Pleasant Hill Church                                    | St. Clair | location           |
| Pleasant Springs<br>Baptist Church                      | St. Clair | location           |
| Poplar Bluff Church                                     | Benton    | flora              |
| Prairie Grove Baptist<br>Church                         | St. Clair | location           |
| Prairie Zion Church                                     | Henry     | location, Biblical |
| Roscoe Congregation of<br>Disciples of Christ<br>Church | St. Clair | town               |
| St. Ludger Church                                       | Henry     | religious figure   |
| Sardis Baptist Church                                   | Henry     | Biblical           |
| Sardis Bethlehem Church                                 | Henry     | church             |
| Shiloh Church   | Benton    | Biblical           |
| Spout Springs Baptist<br>Church                         | Hickory   | spring             |
| Spring Grove Church                                     | Benton    | location           |
| Stone Chapel  | Henry     | local figure       |
| Sulphur Springs Baptist<br>Church                       | Vernon    | location           |
| Sunny Side Church                                       | Benton    | situation          |
| Surprise Cumberland<br>Presbyterian Church              | Henry     | social             |
| Teays Chapel  | Henry     | local figure       |
| Tebo Baptist Church                                     | Henry     | creek              |
| Underwood Chapel  | Vernon    | local figure       |

| Name  | County    | Named for   |
|---|-----------|-------------|
| Union Church                                      | Bates     | descriptive |
| Union Church                                      | St. Clair | descriptive |
| Union Baptist Church                              | Henry     | town        |
| Veve Branch of Reorgan-<br>ized Latter Day Saints | Vernon    | town        |
| Wesley Chapel                                     | Benton    | foreign     |
| Westfield Presbyterian<br>Church                  | St. Clair | location    |
| Willow Branch Church                              | Bates     | stream      |
| Wright's Creek Baptist<br>Church                  | St. Clair | location    |

#### Schools

| Name          | County    | Named for     |
|---------------|-----------|---------------|
| Adrian        | Bates     | town          |
| Agricola      | Henry     | Masonic lodge |
| Alder         | Cedar     | family        |
| Altoona       | Bates     | town          |
| American      | Henry     | nationalist   |
| Amith         | Cedar     | ideal         |
| Allen         | Benton    | local figure  |
| Antioch       | Benton    | Biblical      |
| Antioch       | Henry     | Biblical      |
| Ararat        | St. Clair | Biblical      |
| Arkansas      | St. Clair | situation     |
| Arnica        | Cedar     | town          |
| Arthur        | Vernon    | town          |
| Ashworth      | St. CLair | local figure  |
| Avery         | Benton    | town          |
| Avola         | Vernon    | town          |
| Badger        | Vernon    | local figure  |
| Balke Prairie | Benton    | family        |
| Ballard       | Bates     | town          |
| Baird College | Henry     | local figure  |
| Barnes        | Cedar     | family        |
| Baugh         | Benton    | local figure  |
| Bear Creek    | Cedar     | township      |
| Bear Creek    | St. Clair | stream        |
| Bee Branch    | Henry     | stream        |
| Bellamy       | Vernon    | town          |
| Belmont       | Bates     | literary?     |
| Belmont       | Vernon    | literary?     |
| Belvoir       | Vernon    | for town      |
| Benton        | St. Clair | local leader  |
| Bethel        | Bates     | church        |
|               |           |               |

¢

đ

Ľ

þ

4

| Name          | County    | Named for        |
|---------------|-----------|------------------|
| Bethel        | Cedar     | church           |
| Bethel        | Vernon    | church           |
| Bethlehem     | Henry     | church           |
| Bever         | Bates     | local figure     |
| Big Buffalo   | Benton    | stream           |
| Bird          | Benton    | stream           |
| Black Jack    | St. Clair | town             |
| Black         | Bates     | local figure     |
| Blair         | Vernon    |                  |
| Blairstown    | Henry     | town             |
| Blalock       | Henry     | local figure     |
| Blue Mound    | Vernon    | mound            |
| Blue Ridge    | St. Clair | landscape        |
| Bluff Springs | Cedar     | stream           |
| Board         | Vernon    | local figure     |
| Bohrenburg    | Benton    | local figure     |
| Bowling Green | St. Clair | Kentucky city    |
| Box           | Benton    | local figure     |
| Brackney      | Bates     | local figure     |
| Bradford      | St. Clair | local figure     |
| Bronough      | Henry     | local figure     |
| Bronaugh      | Vernon    | town             |
| Browder       | Hickory   | local figure     |
| Browning      | Hickory   | local figure     |
| Brownington   | Henry     | town             |
| Brush College | Vernon    | flora            |
| Brush Creek   | St. Clair | creek            |
| Bryan         | Bates     | W. J. Bryan      |
| Bryan         | Vernon    | W. J. Bryan      |
| Buckhorn      | Bates     | fauna            |
| Bunker Hill   | Henry     | local fist fight |
|               |           |                  |

| Name            | County    | Named for       |
|-----------------|-----------|-----------------|
| Burdett         | Bates     | town            |
| Burgess         | St. Clair | local figure    |
| Burns           | St. Clair | local figure    |
| Busbee          | Vernon    | local figure    |
| Butler Academy  | Bates     | town            |
| Butler          | Bates     | town            |
| Calhoun         | Henry     | town -          |
| Camp Branch     | Henry     | stream          |
| Cane Hill       | Cedar     | town            |
| Caplinger Mills | Cedar     | town            |
| Carl            | Vernon    | local figure    |
| Cedar Hall      | Cedar     | flora           |
| Cedar Springs   | Cedar     | town            |
| Centennial      | St. Clair | year            |
| Center          | Cedar     | location        |
| Center          | St. Clair | location        |
| Centerview      | Benton    | location        |
| Chalk Level     | St. Clair | town            |
| Cherry Dale     | Benton    | flora           |
| Cherry Grove    | Bates     | flora           |
| Cherry Valley   | Cedar     |                 |
| Clay Hill       | Bates     | soil            |
| Cleveland       | Henry     | national figure |
| Climax          | St. Clair | ideal?          |
| Cline Hill      | Cedar     | family          |
| Clinton Academy | Henry     | town            |
| Clinton         | Henry     | town            |
| Clintonville    | Cedar     | town            |
| Cloverdale      | Vernon    | flora           |
| Coal            | Henry     | town            |
| Cole            | St. Clair | local figure    |

288

١.

7

۲

ķ

| Name               | County    | Named for    |
|--------------------|-----------|--------------|
| Coleville          | Bates     | town         |
| Collins            | Cedar     | town         |
| Collins            | Henry     | local figure |
| Collins            | St. Clair | town         |
| Columbia Hall      | Henry     | lodge        |
| Comer              | Henry     | local figure |
| Concord            | Bates     | ideal        |
| Concord            | Benton    | ideal        |
| Concord            | Cedar     | ideal        |
| Concord            | Hickory   | ideal        |
| Concord            | St. Clair | ideal        |
| Cooper College     | Vernon    | local figure |
| Cooper             | Benton    | family       |
| Cornett            | Henry     | local figure |
| Corn Hill          | Benton    | flora        |
| Cornland           | Bates     | town         |
| Cottey College     | Vernon    | local figure |
| County Line        | Henry     | location     |
| Crawford           | Bates     | local figure |
| Crawley            | Vernon    | local figure |
| Cream Ridge        | Hickory   | mineral      |
| Crest Hill         | Bates     | town         |
| Crews              | Henry     | local figure |
| Cross Lane         | Hickory   | location     |
| Cross Roads        | St. Clair | location     |
| Cumpton            | Bates     | local figure |
| Curtis             | Henry     | local figure |
| Davis              | Benton    | site         |
| Dederick           | Vernon    | town         |
| Deepwater          | Henry     | town         |
| Deer Cr <b>eek</b> | Henry     | stream       |
|                    |           |              |

1

j

ł

í

| Name            | County    | Named for       |
|-----------------|-----------|-----------------|
| Deerfield       | Vernon    | town            |
| Dell            | Vernon    | landscape       |
| Diamond Grove   | Vernon    | flora           |
| Diamond Point   | Henry     | emblematic      |
| Diehr           | Vernon    | local figure    |
| Dillon          | Benton    | family          |
| Dillon          | St. Clair | local figure    |
| Dixie           | Bates     | ideal           |
| Dooley Bend     | Hickory   | local figure    |
| Double Branch   | Bates     | stream          |
| Douglas         | Bates     | national figure |
| Downing         | Vernon    | local figure    |
| Dunham          | Henry     | local figure    |
| Dunkard         | St. Clair | religious       |
| Durham          | Vernon    | local figure    |
| East Fairview   | Vernon    | location        |
| East            | Henry     | local figure    |
| East Washington | Vernon    | location        |
| Edgewood        | Bates     | situation       |
| Edgewood        | Henry     | situation       |
| Edmonson        | Benton    | town            |
| Edwards         | Bates     | local figure    |
| Edwards         | Benton    | village         |
| Eldorado        | Bates     | ideal           |
| El Dorado       | Cedar     | town            |
| Elkton          | Hickory   | town            |
| Elliston        | Cedar     | family          |
| Elm Branch      | Henry     | stream          |
| Elm Grove       | St. Clair | flora           |
| Elswick         | Bates     | local figure    |
| Enterprise      | Bates     | ideal           |
|                 |           |                 |

| Name              | County    | Named for    |  |
|-------------------|-----------|--------------|--|
| Enterprise        | Henry     | ideal        |  |
| Eureka            | Vernon    | emblematic   |  |
| Evening Shade     | Benton    | location     |  |
| Excelsior         | Cedar     | ideal        |  |
| Fairfield         | Benton    | town         |  |
| Fair Haven        | Vernon    | town         |  |
| Fairmount         | Bates     | situation    |  |
| Fairplay          | Bates     | ideal        |  |
| Fairview          | Bates     | ideal        |  |
| Fairview          | Benton    | ideal        |  |
| Fairview          | Cedar     | ideal        |  |
| Fairview          | Henry     | ideal        |  |
| Fairview          | Hickory   | ideal        |  |
| Fairview          | Vernon    | ideal        |  |
| Fan               | Bates     | building     |  |
| Fargo             | Benton    | village      |  |
| Farmers Institute | Henry     | location     |  |
| Fenster           | Benton    | local figure |  |
| Ferry             | Vernon    | local figure |  |
| Field's Creek     | Henry     | stream       |  |
| Finey             | Henry     | town         |  |
| Flat Rock         | Cedar     | location     |  |
| Flat Rock         | Vernon    | soil         |  |
| Flint Springs     | Hickory   | location     |  |
| Flowing Springs   | Cedar     | stream       |  |
| Fly Creek         | Vernon    | stream       |  |
| Forbes            | Bates     | local figure |  |
| Fordney           | Bates     | family       |  |
| Forest Grove      | Cedar     | location     |  |
| Forest Grove      | St. Clair | situation    |  |
| Forest Home       | Cedar     | town         |  |

ł

| Name           | County    | Named for        |
|----------------|-----------|------------------|
| Foster         | Bates     | town             |
| Fowler         | Cedar     | family           |
| Fox Ridge      | Hickory   |                  |
| Fraction Point | Benton    | description      |
| Fraley         | St. Clair | local figure     |
| Francis        | St. Clair | local figure     |
| Franklin       | Bates     | for Ben Franklin |
| Franklin       | Henry     | for Ben Franklin |
| Franklin       | Vernon    | for Ben Franklin |
| Frazier        | Vernon    | local figure     |
| Freedonia      | Benton    | town             |
| Freedom        | Henry     | for church       |
| Freeman        | St. Clair | local figure     |
| Freeze Out     | Bates     | location         |
| Friendship     | Cedar     | ideal            |
| Freund         | Benton    | family           |
| Fristoe        | Benton    | town             |
| Fry            | Bates     | local figure     |
| Garland        | Henry     | town             |
| George         | Henry     | local figure     |
| German Center  | St. Clair | settlers         |
| Gerster        | St. Clair | town             |
| Gill           | Vernon    | local figure     |
| Glade Springs  | Vernon    | church           |
| Glendale       | Henry     | situation        |
| Glendale       | St. Clair | situation        |
| Glendale       | Vernon    | situation        |
| Glenwood       | Henry     | situation        |
| Glenwood       | Vernon    | situation        |
| Globe          | Benton    | school's globe   |
| Golden         | Benton    | ideal            |

| Name          | County    | Named for    |
|---------------|-----------|--------------|
| Good Hope     | Henry     | church       |
| Goodin        | Bates     | local figure |
| Gordon        | Cedar     | family       |
| Graham        | St. Clair | local figure |
| Grand View    | Bates     | situation    |
| Grand View    | St. Clair | situation    |
| Grange Hall   | Henry     | town         |
| Grant         | Henry     | local figure |
| Greasy Corner | St. Clair | joke         |
| Greasy Nation | Vernon    | joke         |
| Green Castle  | Bates     | descriptive  |
| Greenfield    | Benton    | location     |
| Green Ridge   | Bates     | location     |
| Green Ridge   | Cedar     | location     |
| Green Ridge   | Henry     | location     |
| Green Springs | Vernon    | town         |
| Green Top     | Vernon    | situation    |
| Green Valley  | Bates     | situation    |
| Green Valley  | St. Clair | situation    |
| Green Valley  | Vernon    | situation    |
| Green View    | Bates     | situation    |
| Greenwood     | St. Clair | situation    |
| Griggs        | Bates     | local figure |
| Gum Springs   | Cedar     | location     |
| Hackler       | Bates     | local figure |
| Hall          | Cedar     | local figure |
| Happy Hill    | Bates     | joke         |
| Harmony       | Bates     | settlement   |
| Harper        | St. Clair | local figure |
| Harris        | St. Clair | bend         |
| Hartley       | Cedar     | family       |
|               |           |              |

293

1

j.

1

4

C

| Name          | County    | Named for    |
|---------------|-----------|--------------|
| Hartville     | Hickory   | family       |
| Hartwell      | Henry     | town         |
| Harvard       | St. CLair | ideal?       |
| Harwood       | Vernon    | town         |
| Hastian       | Benton    | village      |
| Haynes        | Bates     | local figure |
| Hayzell Dell  | Bates     | flora        |
| Hayzell Dell  | Cedar     | flora        |
| Hayzell Dell  | Vernon    | flora        |
| Hazel Valley  | Hickory   | flora        |
| Herrel        | Bates     | local figure |
| Hess          | Bates     | local figure |
| Hickory Grove | Cedar     | flora        |
| Hickory Grove | Henry     | flora        |
| High Hill     | St. Clair | situation    |
| Highland      | Henry     | situation    |
| High Point    | Cedar     | situation    |
| Highway       | Vernon    |              |
| Hillsdale     | St. Clair | situation    |
| Hillside      | Bates     | situation    |
| Hink          | Benton    | family       |
| Hogles Creek  | Benton    | creek        |
| Hog Skin      | Bates     |              |
| Hoover        | St. Clair | local figure |
| Hortense      | Henry     | town         |
| Horton        | Vernon    | town         |
| Hot Water     | Bates     | joke         |
| Howard        | Vernon    | local figure |
| Howell        | St. Clair | local figure |
| Kimsey        | Henry     | local figure |
| Kings Prairie | St. Clair | prairie      |
| -             |           |              |

Ŭ

L

•

6

| Name              | County    | Named for        |
|-------------------|-----------|------------------|
| Klondike          | Bates     | another town     |
| Kreisel           | Benton    | mill             |
| La Due            | Henry     | town             |
| Lake Creek        | Benton    | P.O.             |
| Lake              | Vernon    | township         |
| Landaker          | St. Clair | local figure     |
| Land              | Henry     | local figure     |
| Lawler            | Henry     | local figure     |
| Leach             | Vernon    | local figure     |
| Ledbetter         | St. Clair | local figure     |
| Leesville         | Henry     | town             |
| Lefler            | Vernon    | local figure     |
| Lewellen          | St. Clair | local figure     |
| Lewis             | Henry     | town             |
| Lewis             | St. Clair | local figure     |
| Liberty Hall      | Cedar     | ideal            |
| Liberty           | Bates     |                  |
| Liberty           | Benton    |                  |
| Liberty           | Cedar     |                  |
| Liberty           | Henry     |                  |
| Liberty           | St. Clair |                  |
| Lima              | Henry     | S. American city |
| Limestone         | Benton    | land forms       |
| Lincoln           | Henry     | national figure  |
| Lincoln           | Vernon    | national figure  |
| Little Deer Creek | Bates     | stream           |
| Little Grant      | Henry     | a building       |
| Little Jewel      | St. Clair | emblematic       |
| Lizard Lick       | St. Clair | fauna            |
| Locust Grove      | St. Clair | flora            |
| Logan             | Henry     | local figure     |
|                   |           |                  |

| Name           | County    | Named for              |
|----------------|-----------|------------------------|
| Logan          | Vernon    | local figure           |
| Lone Elm       | Vernon    | flora                  |
| Lone Oak       | Vernon    | flora                  |
| Lone Star      | Bates     | emblematic             |
| Lone Star      | Vernon    | emblematic             |
| Lonevale       | Henry     | situation              |
| Longacre       | Vernon    | local figure           |
| Long Ridge     | St. Clair | church                 |
| Look Out       | Benton    | situation              |
| Look Out       | Henry     | situation              |
| Lost Corner    | Bates     | situation              |
| Love           | Cedar     | ideal                  |
| Lowe           | Vernon    | local figure           |
| Lowry City     | St. Clair | town                   |
| L. P. Union    | St. Clair | river (Little Potomac) |
| Lucas          | Henry     | town                   |
| Lutjen         | Benton    | family                 |
| Mabary         | Hickory   | local figure           |
| McDavitt       | Bates     | local figure           |
| McFarland      | Benton    | local figure           |
| McHugh         | Vernon    | local figure           |
| McKill         | Vernon    | local figure           |
| McKinley       | Bates     | national figure        |
| McMurdo        | Benton    | local figure           |
| McNeil         | Bates     | local figure           |
| Maple Dale     | Vernon    | flora                  |
| Maple Grove    | Bates     | flora                  |
| Maple Grove    | Henry     | flora                  |
| Maple Grove    | Henry     | flora                  |
| Marshall Creek | Henry     | stream                 |
| Marshall       | Bates     | local figure           |

296

4

.

L

**(**•

0

•

l

•

Ţ

1

| Name               | County    | Named for    |
|--------------------|-----------|--------------|
| Marvin             | Henry     | town         |
| Merritt            | Henry     | local figure |
| Marryfield         | St. Clair | local figure |
| Merwin             | Bates     | town         |
| Metz               | Vernon    | town         |
| Miami Center       | Bates     | stream       |
| Miller             | Bates     | local figure |
| Miller             | Henry     | local figure |
| Miller             | Hickory   | local figure |
| Miller             | Vernon    | local figure |
| Milo               | Vernon    | town         |
| Mingo              | Bates     | stream       |
| Mission Branch     | Bates     | stream       |
| Mitchell           | Cedar     | family       |
| Mobley             | Vernon    | local figure |
| Moffatt            | Henry     | local figure |
| Monegaw            | St. Clair | town         |
| Montevallo Academy | Vernon    | town         |
| Montgomery         | Bates     | local figure |
| Montgomery         | Cedar     | local figure |
| Montrose           | Bates     | literary     |
| Montrose           | Henry     | town         |
| Moore              | Henry     | local figure |
| Moore              | St. Clair | local figure |
| Mora               | Benton    | village      |
| Morgan             | Hickory   | family       |
| Moss               | Vernon    | local figure |
| Mossy              | Benton    | creek        |
| Motley             | St. Clair | local figure |
| Mound              | Henry     | situation    |
| Mound              | St. Clair | situation    |

X

C

k

0

C

Ç

| Name           | County    | Named for                   |
|----------------|-----------|-----------------------------|
| Mound Springs  | Henry     | spring                      |
| Mound Valley   | Bates     | situation                   |
| Mound Valley   | Vernon    | situation                   |
| Moundville     | Vernon    | town                        |
| Mountain Grove | Cedar     | town                        |
| Mt. Carmel     | Henry     | church                      |
| Mt. Enon       | Cedar     | church                      |
| Mt. Heerman    | Benton    | Biblical                    |
| Mt. Home       | Benton    | situation                   |
| Mt. Hope       | Benton    | ideal                       |
| Mt. Lasca      | Benton    | location                    |
| Mt. Olive      | Cedar     | church                      |
| Mt. Olive      | St. Clair | church                      |
| Mt. Vernon     | Bates     | George Washington's<br>home |
| Mt. Victory    | St. Clair | situation                   |
| Mt. View       | Benton    | P.O.                        |
| Mulberry       | Bates     | town                        |
| Mulberry       | Hickory   | flora                       |
| Myers          | Hickory   | local figure                |
| Nash           | Vernon    | local figure                |
| National       | Benton    | ideal                       |
| Nemo           | Hickory   | town                        |
| Nevada         | Vernon    | town                        |
| New Harmony    | Henry     | ideal                       |
| New Harmony    | Vernon    | ideal                       |
| New Haven      | Hickory   | ideal                       |
| New Home       | Bates     | town                        |
| Norris         | Henry     | town                        |
| North Muddy    | Bates     | stream                      |
| North Dell     | Benton    | location                    |
|                |           |                             |

298

•

1. Bea

đ

Ľ

ŀ

6

| Name            | County    | Named for    |
|-----------------|-----------|--------------|
| North Fairfield | Benton    | town         |
| North Pleasant  | Benton    | description  |
| North Star      | Benton    | emblematic   |
| Nyhart          | Bates     | town         |
| Oakdale         | Henry     | flora        |
| Oakdale         | Vernon    | flora        |
| Oak Grove       | Bates     | flora        |
| Oak Grove       | Benton    | flora        |
| Oak Grove       | Henry     | flora        |
| Oak Grove       | St. Clair | flora        |
| Oak Grove       | Vernon    | flora        |
| Oakland         | Henry     | flora        |
| Oakridge        | St. Clair | flora        |
| Oakridge        | St. Clair | flora        |
| Ohio            | St. Clair | town         |
| Old Walnut      | Bates     | town         |
| Olive Branch    | Bates     | emblematic   |
| Olive Branch    | Benton    | emblematic   |
| Olive Point     | Hickory   | church       |
| Olive           | Bates     | emblematic   |
| Orchard Grove   | Bates     | flora        |
| Orr             | Benton    | landowner    |
| Osage           | Bates     | river        |
| Osage           | St. Clair | river        |
| Osceola         | St. Clair | town         |
| Ovid            | Bates     | town         |
| Owsley          | Hickory   | local figure |
| Palm            | Henry     | local figure |
| Panama          | Vernon    | town         |
| Papinsville     | Bates     | town         |
| Parker          | Cedar     | family       |
|                 |           |              |

-

Name County Named for St. Clair Park Grove town Parks St. Clair local figure Passaic Bates town local figure Patty Bates Peal Bend Benton location Peru Bates town Phillips Vernon local figure Pierce Benton family Piper Henry town Pittsburg Hickory town Plain View Bates situation Plain View situation Benton Pleasant Gap Bates town Pleasant Green descriptive Benton Pleasant Grove St. Clair situation Pleasant Hill situation Benton Pleasant Hill St. Clair situation Pleasant Plain Vernon situation Pleasant Ridge situation Bates Pleasant Ridge situation Cedar Pleasant Ridge situation Henry Pleasant Ridge Hickory situation Pleasant Ridge Vernon situation Pleasant Valley Henry situation Pleasant Valley situation Bates Pleasant Valley situation Hickory Pleasant Valley St. Clair situation **Pleasant Valley** Vernon situation Pleasant View Henry situation Pleasant View St. Clair situation Pleasant View Vernon situation

300

ļ

ļ

r

Ľ

•

6

| Name              | County    | Named for    |
|-------------------|-----------|--------------|
| Plum Grove        | Henry     | flora        |
| Poplar            | Benton    | flora        |
| Possum Trot       | Bates     | fauna        |
| Potter            | Cedar     | local figure |
| Potts             | St. Clair | local figure |
| Powell            | Henry     | local figure |
| Prairie Center    | Vernon    | situation    |
| Prairie City      | Bates     | town         |
| Prairie Dell      | Vernon    | situation    |
| Prairie Flower    | Benton    | emblematic   |
| Prairie Grove     | Henry     | situation    |
| Prairie Grove     | Hickory   | situation    |
| Prairie Hill      | St. Clair | situation    |
| Prairie Home      | St. Clair | situation    |
| Prairie Mound     | Cedar     | situation    |
| Prairie Rose      | Bates     | flora        |
| Prairie           | St. Clair | situation    |
| Prairie Union     | Vernon    | situation    |
| Prairie Valley    | Hickory   | situation    |
| Prairie Valley    | Cedar     | situation    |
| Prairie Valley    | Vernon    | situation    |
| Prairie View      | Benton    | situation    |
| Prairie View      | Cedar     | situation    |
| Pretty Bob Creek  | Henry     | creek        |
| Public Swindle    | Vernon    | descriptive  |
| Quincy            | Hickory   | town         |
| Racket            | Benton    | P.O.         |
| Rainey            | St. Clair | town         |
| Red Hill          | Cedar     | descriptive  |
| Redmond           | Bates     | local figure |
| Red, White & Blue | Bates     | flag         |

| Name            | County    | Named for    |
|-----------------|-----------|--------------|
| Reynard         | Bates     | town         |
| Richards        | Vernon    | town         |
| Rich Hill       | Bates     | town         |
| Richland        | Henry     | descriptive  |
| Richland Valley | Bates     | situation    |
| Rinehart        | Vernon    | local figure |
| River View      | St. Clair | situation    |
| Roberts         | Vernon    | local figure |
| Robinson        | Vernon    | local figure |
| Rock            | Cedar     | location     |
| Rock Springs    | Benton    | spring       |
| Rockville       | Bates     | town         |
| Rocky Isle      | Benton    | location     |
| Rocky Point     | St. Clair | mineral      |
| Rocky Ridge     | Benton    | situation    |
| Roland          | Cedar     | town         |
| Roscoe          | St. Clair | town         |
| Rose Hill       | Cedar     | descriptive  |
| Roseland        | Henry     | descriptive  |
| Rose Valley     | Henry     | location     |
| Ross Creek      | Benton    | creek        |
| Round Prairie   | Vernon    | descriptive  |
| Round Top       | Vernon    | descriptive  |
| Royal           | Hickory   | family       |
| Ruark           | St. Clair | local figure |
| Russell         | Henry     | local figure |
| Salem           | Hickory   |              |
| Sand Hill       | Cedar     | descriptive  |
| Sandridge       | Cedar     | town         |
| Sandstone       | Vernon    | descriptive  |
| Santiago        | Benton    | village      |
|                 |           |              |

302

)

, in the second se

D

-1

| Name                | County    | Named for    |
|---------------------|-----------|--------------|
| Sartorious          | Vernon    | local figure |
| Schoonover          | Henry     | local figure |
| Science Hill        | Vernon    | location     |
| Scifers             | Bates     | local figure |
| Scrappie            | Vernon    | fights       |
| Scroghum            | Vernon    | local figure |
| Schell City         | Vernon    | town         |
| Sellinger           | Bates     | local figure |
| Shady Dell          | Bates     | situation    |
| Shady Grove         | Henry     | situation    |
| Shady Grove         | Hickory   | situation    |
| Shady Grove         | St. Clair | situation    |
| Shady Hill          | Cedar     | situation    |
| Shady Nook          | St. Clair | situation    |
| Shawnee Mound       | Henry     | town         |
| Sheep Skin          | Bates     |              |
| Sheldon             | Vernon    | town         |
| Shiloh              | Benton    | Biblical     |
| Shiloh              | Henry     | Biblical     |
| Shiloh              | Vernon    | Biblical     |
| Shoe                | St. Clair | local figure |
| Short               | St. Clair | local figure |
| Shryer              | St. Clair | local figure |
| Silver Dale         | Bates     | landscape    |
| Smith               | Vernon    | local figure |
| Smoky Row           | Bates     | settler      |
| Snyder              | St. Clair | local figure |
| Sorghum College     | Henry     | flora        |
| South Dell          | Benton    | location     |
| South Pleasant Hill | Benton    | location     |
| Sprague College     | Bates     |              |
|                     |           |              |

303

•

ĺ

I

Ĩ

)

2

7

)

| Name           | County    | Named for    |
|----------------|-----------|--------------|
| Sprague        | Bates     | town         |
| Spring Grove   | St. Clair | flora        |
| Spring Valley  | Cedar     | descriptive  |
| Square Prairie | St. Clair | location     |
| Stanton        | Vernon    | local figure |
| Star Hill      | Hickory   | emblematic   |
| Star           | Bates     | emblematic   |
| Star           | Henry     | emblematic   |
| Star           | St. Clair | emblematic   |
| Star           | Vernon    | emblematic   |
| Stiles         | St. Clair | local figure |
| Stone Front    | Vernon    | situation    |
| Stonegate      | Vernon    | mineral      |
| Stone          | Vernon    | mineral      |
| Stony Point    | Cedar     | descriptive  |
| Stony Point    | St. Clair | descriptive  |
| Stony Point    | Vernon    | descriptive  |
| Stotesbury     | Vernon    | town         |
| Stringtown     | Vernon    | town         |
| Summit         | Bates     | town         |
| Sunny Side     | Benton    | church       |
| Sunny Slope    | Hickory   | location     |
| Sunny Slope    | Vernon    | location     |
| Surprise       | Henry     | church       |
| Sweet          | St. Clair | local figure |
| Sweet Water    | Benton    | situation    |
| Sylvan Dale    | Vernon    | situation    |
| Taberville     | St. Clair | town         |
| Thomas         | St. Clair | local figure |
| Tillery        | St. Clair | local figure |
| Timber         | Vernon    | flora        |
|                |           |              |

| Name          | County    | Named for    |
|---------------|-----------|--------------|
| Tisco         | Hickory   |              |
| Totten        | Vernon    | local figure |
| Tower Grove   | St. Clair | flora        |
| Towne         | Vernon    | local figure |
| Tranquillity  | Henry     | ideal        |
| Tripp         | Bates     | local figure |
| Turner        | Henry     | local figure |
| Tygard        | Bates     | local figure |
| Union Hall    | Cedar     | ideal        |
| Union Point   | St. Clair | ideal        |
| Union         | Benton    | ideal        |
| Union         | Henry     | ideal        |
| Union         | St. Clair | ideal        |
| Union         | Vernon    | ideal        |
| Union Valley  | Vernon    | ideal        |
| Urich         | Henry     | town         |
| Upper Monegaw | St. Clair | stream       |
| Valley Center | St. Clair | location     |
| Valley        | Bates     | location     |
| Vandenburg    | Cedar     | family       |
| Vernon        |           |              |
| Victory       | Bates     | social       |
| Victory       | Henry     | local figure |
| Vine Hill     | St. Clair | flora        |
| Virgil City   | Vernon    | town         |
| Virginia      | Bates     | town         |
| Virginia      | St. Clair | state        |
| Vista         | St. Clair | P.O.         |
| Wagner        | Henry     | local figure |
| Wagoner       | Cedar     | family       |
| Walker        | Vernon    | town         |
|               |           |              |

| Name                              | County    | Named for       |
|-----------------------------------|-----------|-----------------|
| Walnut Grove                      | Benton    | flora           |
| Walnut Grove                      | Cedar     | flora           |
| Walnut Valley                     | Benton    | flora           |
| Warsaw Male and Female<br>Academy | Benton    | descriptive     |
| Warwick                           | Vernon    | town            |
| Washington                        | Bates     | national figure |
| Washington                        | Henry     | national figure |
| Washington                        | St. Clair | national figure |
| Washington                        | Vernon    | national figure |
| Weaubleau Institute               | Hickory   | town            |
| Webster                           | Bates     | national figure |
| Webster                           | Bates     | national figure |
| WeMott                            | Bates     | local figure    |
| West Fairview                     | Vernon    | location        |
| West Point                        | Bates     | town            |
| West Point                        | Vernon    | location        |
| West Union                        | Cedar     | location        |
| West Washington                   | Vernon    | location        |
| Wheatley                          | Henry     | local figure    |
| White Hall                        | Cedar     | family          |
| White Hall                        | St. Clair | descriptive     |
| White Oak                         | Henry     | stream          |
| White Rock                        | Vernon    | mineral         |
| White                             | Henry     | local figure    |
| Wilcox                            | Bates     | local figure    |
| Wild Rose                         | Vernon    | local figure    |
| Willhite                          | Vernon    | local figure    |
| Willow Branch                     | Bates     | stream          |
| Willow Branch                     | Henry     | stream          |
| Willow Grove                      | Vernon    | tree, flora     |

| Name           | County    | Named for    |
|----------------|-----------|--------------|
| Willow Tree    | Bates     | tree, flora  |
| Wilson         | Hickory   |              |
| Windsor        | Henry     | town         |
| Wiseman        | Benton    | family       |
| Wolf           | Vernon    | town         |
| Woodland       | Bates     | flora        |
| Woods          | Vernon    | local figure |
| Worland        | Bates     | town         |
| Wright         | Cedar     | family       |
| Wright's Creek | St. Clair | stream       |
| Yeager         | Benton    | village      |
| Zodiac         | Vernon    | town         |

. e<sup>1</sup> -

#### Springs

Spring Arnica Big Spring Black Sulphur Springs Clair Springs Clark Sulphur Springs Clear Spring Connely's Springs Copperas Springs Fair Haven Springs "Free Nigger Springs" Greene Springs Gum Springs Iron Springs Lake Springs Park Lone Spring Looney's Spring Magneola Springs Monegaw Springs Mound Springs Osateka Springs Peelor Springs Pleasant Springs Radio Springs Park Salt Creek Spring Spout Spring Stinking Waters Sulphur Springs Walker Spring Wayland Spring White Sulphur Spring Zodiac Springs

٠,

14

1

Named for County ideal Cedar size Benton distinction Benton county Cedar family Benton Cedar creek family Vernon mineral St. Clair ideal Vernon local figures Benton local figure Vernon local family Cedar water Vernon descriptive Vernon descriptive Hickory St. Clair owner descriptive St. Clair St. Clair Indian descriptive Henry Vernon Indian settlers Henry situation St. Clair descriptive Vernon creek St. Clair Hickory descriptive St. Clair descriptive Vernon family Hickory family Bates descriptive water Benton zodiac Vernon

#### Towns and Post Offices

L

4

ŀ

[1

| Name              | County             | Named for           |
|-------------------|--------------------|---------------------|
| Aaron             | Bates              | local figure        |
| Adrian            | Bates              | another town        |
| Akard             | Cedar              | local figure        |
| Alberta P.O.      | Henry              | local figure        |
| Alexander's Mills | Benton             | local figure        |
| Alice             | Cedar              | local figure        |
| Almon             | Hickory            | local family        |
| Altona            | Bates              | another town        |
| Amoret            | Bates              | Biblical            |
| Amos              | Vernon             | local figure        |
| Amsterdam         | Bates              | Dutch capitalists   |
| Appleton City     | St. Clair          | New York capitalist |
| Argos             | Benton             | literary            |
| Arlington         | St. Clair          | local figure        |
| Arnica            | Cedar              | ideal               |
| Arthur            | Vernon             | family              |
| Athol             | Bates              | railroad station    |
| Austin City       | Henry              | local figure        |
| Avery             | Benton,<br>Hickory | local figure        |
| Avery Settlement  | Henry              | family              |
| Avola             | Vernon             | acronym             |
| Baker P.O.        | St. Clair          | local figure        |
| Baker's store     | Cedar              | local figure        |
| Bakersville       | Vernon             | local figure        |
| Ballard P.O.      | Bates              | local figure        |
| Balm              | Cedar              | ideal               |
| Balltown          | Vernon             | local figure        |
| Batesville        | Bates              | county              |
| Bear Creek        | Cedar              | creek               |
| Bedford           | Vernon             | capitalist          |
| Bellamy City      | Vernon             | local family        |
|                   |                    |                     |

Name Bells Mill P.O. Belmont Belvoir Bentonville Birdsong P.O. Bishop's Store Black Jack P.O. Black Oak Blaine Blaine Blairstown Bledsoe Bledsoe's Landing Boeschenville Bowen Boyler's Mill Brandon P.O. Brauersville P.O. Bristoe's Town Bristow Bronaugh Brownington Bugtussle Burdett Butler Butcher Burrows P.O. Calhoun Campbells Station Camp Clark Cane Hill Caplinger Mills

Named for mill literary literary county local figure St. Clair local figure flora St. Clair flora Hickory national politician Benton national politician Vernon capitalist local figure Hickory local figure Benton local figure Benton coal company owner Benton local figure Benton local figure Benton local figure Benton U.S. postmaster Vernon local figure Vernon local figure joke congressman national politician Hickory local figure national figure local figure state figure Vernon local figure local figure

310

County

Bates

Henry

Vernon

Benton

Benton

Henry

Henry

Henry

Cedar

Bates

Bates

Bates

Henry

Bates

Cedar

Cedar

| Carbon CenterVernonmineralCarrsville P.O.Henrylocal figureCatherine P.O.St. Clairlocal figureCedar SpringsCedarcountyCentervilleCedarlocationChalk LevelSt. ClairsoilChapmanBentonlocal figureChidersHickorylocal figureChouteau's StoreBatesstate figureClaudCedarlocal figureClaudCedarlocal figureClaudCedarlocal figureClay P.O.St. Clairlocal figureClayton Station (rail-<br>road)Vernonnational figureClintonHenrynational figureCloverdaleBentonfloraCoale or CoalHenrymineralCoale or CoalHenrymineralCoaleSt. ClairfloraCole campBentonlocal figureColesburgHenrymineralColesburgHenrymineralCollegeHickorylocal figureCollinsSt. ClairfloraColomaHenryanother townComoHenrymineralColomaHenryanother townConsvilleHenryanother townCollinsSt. ClairfloraCoon CreekSt. ClaircreekConnely's SpringsVernonsettlerConnely's SpringsVernonsettler   | Name              | County    | Named for       |
|---|-------------------|-----------|-----------------|
| Catherine P.O.St. Clairlocal figureCedar SpringsCedarcountyCentervilleCedarlocationChalk LevelSt. ClairsoilChapmanBentonlocal figureChidersHickorylocal figureChouteau's StoreBatesstate figureClaudCedarlocal figureClay P.O.St. Clairlocal figureClayton Station (rail-<br>road)Vernonnational figureClintonHenrynational figureCloverdaleBentonfloraCoale or CoalHenrymineralCoaleSt. ClairfloraCoaleHenrymineralCoaleSt. ClairfloraCoaleHenrymineralCoaleSt. ClairfloraCoaleHenrymineralCoaleSt. ClairfloraCoaleHenrymineralCoaleHenrymineralColesburgHenrymineralColesvilleBateslocal figureCollegeHickorycoal figureCollinsSt. ClairtownshipColonaHenryanother townComoHenryanother townConsvilleHenryaconymConsvilleHenrylocal figureCoon CreekSt. ClaircreekConnely's SpringsVernonsettler  | Carbon Center     | Vernon    | mineral         |
| Cedar Springs Cedar county<br>Centerville Cedar location<br>Chalk Level St. Clair soil<br>Chapman Benton local figure<br>Childers Hickory local figure<br>Chouteau's Store Bates state figure<br>Chouteau's Store Bates state figure<br>Claud Cedar local figure<br>Claud Cedar local figure<br>Clay P.O. St. Clair<br>Clayton Station (rail-<br>road)<br>Clinton Henry national figure<br>Clinton Henry national figure<br>Clintonville Cedar another town<br>Cloverdale Benton flora<br>Coale or Coal Henry mineral<br>Coale or Coal Henry mineral<br>Coale Henry mineral<br>Coale St. Clair flora<br>Coale Gamp Benton local figure<br>Colesburg Henry mineral<br>Colesburg Henry mineral<br>Colesorile Bates local figure<br>Collen's Ford Vernon local figure<br>Collins St. Clair township<br>Coloma Henry another town<br>Como Henry acronym<br>Consville Henry local figure<br>Coon Creek St. Clair creek<br>Connely's Springs Vernon settler  | Carrsville P.O.   | Henry     | local figure    |
| Centerville Cedar location<br>Chalk Level St. Clair soil<br>Chapman Benton local figure<br>Childers Hickory local figure<br>Chouteau's Store Bates state figure<br>Claud Cedar local figure<br>Claud Cedar local figure<br>Clay P.O. St. Clair<br>Clayton Station (rail-<br>road)<br>Clinton Henry national figure<br>Clinton Henry national figure<br>Cloverdale Cedar another town<br>Cloverdale Benton flora<br>Coale or Coal Henry mineral<br>Coale or Coal Henry mineral<br>Coale Henry mineral<br>Coale St. Clair flora<br>Cole Camp Benton local figure<br>Clolesburg Henry mineral<br>Colesburg Henry mineral<br>Colesburg Henry mineral<br>Colesburg Henry mineral<br>Colesburg Henry mineral<br>Colesorile Bates local figure<br>Collen's Ford Vernon local figure<br>Collins St. Clair township<br>Coloma Henry another town<br>Como Henry acronym<br>Consville Henry local figure<br>Consville Henry Iocal figure<br>Consville Kenry Iocal figure<br>Consville Henry Iocal figure<br>Consville Henry Iocal figure<br>Consville Kenry Iocal figure<br>Consville Kenry Iocal figure<br>Consville Kenry Iocal figure | Catherine P.O.    | St. Clair | local figure    |
| Chalk Level St. Clair soil<br>Chapman Benton local figure<br>Childers Hickory local figure<br>Chouteau's Store Bates state figure<br>Claud Cedar local figure<br>Claud Cedar local figure<br>Clay P.O. St. Clair<br>Clayton Station (rail-<br>road)<br>Clinton Henry national figure<br>Cloverdale Benton flora<br>Coale or Coal Henry mineral<br>Coale or Coal Henry mineral<br>Coale Henry mineral<br>Coale Gamp Benton local figure<br>Cole Camp Benton local figure<br>Clesville Bates local figure<br>Clesville Bates local figure<br>Clairs Ford Vernon local figure<br>Colsourd Henry another town<br>Como Henry another town<br>Coale Gamp St. Clair Coal figure<br>Coale St. Clair flora<br>Coale Gamp Benton local figure<br>Coale Gamp Benton local figure<br>Coale Gamp Henry mineral<br>Coale St. Clair township<br>Coloma Henry Another town<br>Como Henry Acronym<br>Consville Henry Iocal figure<br>Coon Creek St. Clair creek<br>Connely's Springs Vernon settler  | Cedar Springs     | Cedar     | county          |
| ChapmanBentonlocal figureChildersHickorylocal figureChouteau's StoreBatesstate figureClaudCedarlocal figureClaudCedarlocal figureClay P.O.St. ClairCaliralClayton Station (rail-<br>road)Vernonnational figureClintonHenrynational figureClintonvilleCedaranother townCloverdaleBentonfloraCoale or CoalHenrymineralCoaleK. ClairfloraCoaleHenrymineralCobbSt. ClairfloraCole CampBentonlocal figureColesburgHenrymineralColesvilleBateslocal figureCollegeHickorymineralColomaKernonlocal figureColomaHenryanother townComoHenryanother townComoHenryanother townConsvilleHenryanother townConsvilleHenryanother townConsvilleHenrylocal figureConnely's SpringsVernonsettler  | Centerville       | Cedar     | location        |
| Childers Hickory local figure<br>Childers Store Bates state figure<br>Chouteau's Store Bates state figure<br>Claud Cedar local figure<br>Clay P.O. St. Clair<br>Clayton Station (rail- Vernon national figure<br>road)<br>Clinton Henry national figure<br>Clintonville Cedar another town<br>Cloverdale Benton flora<br>Coale or Coal Henry mineral<br>Coale or Coal Henry mineral<br>Coale MINI Cedar Mineral<br>Coale MINI Cedar Mineral<br>Coale St. Clair flora<br>Cole Camp Benton local figure<br>Colesburg Henry Mineral<br>Colesville Bates local figure<br>College Hickory<br>Collen's Ford Vernon local figure<br>Coloma Henry another town<br>Como Henry acronym<br>Consville Henry Iocal figure<br>Coloma Henry Mineral<br>Coal figure<br>Consville Henry St. Clair Coal figure<br>Coloma Henry St. Clair Conship<br>Coloma Henry Another town<br>Como Henry Acronym<br>Consville Henry Iocal figure<br>Coal figure<br>Coal figure<br>Con Creek St. Clair creek<br>Connely's Springs Vernon settler  | Chalk Level       | St. Clair | soil            |
| Chloe P.O.St. Clairlocal figureChouteau's StoreBatesstate figureClaudCedarlocal figureClay P.O.St. ClairClayton Station (rail-<br>road)National figureClintonHenrynational figureClintonvilleCedaranother townCloverdaleBentonfloraCoale or CoalHenrymineralCoaleCedarmineralCoaleHenrymineralCoaleHenrymineralCobbSt. ClairfloraCole CampBentonlocal figureColesburgHenrymineralColesvilleBateslocal figureCollegeHickorycoal figureCollinsSt. ClairtownshipColomaHenryanother townComoHenryanother townComoK. ClairtownshipColomaHenrylocal figureConsvilleHenryacronymConsvilleHenrylocal figureConnely's SpringsVernonsettler   | Chapman           | Benton    | local figure    |
| Chouteau's Store Bates state figure<br>Claud Cedar local figure<br>Clay P.O. St. Clair<br>Clayton Station (rail- Vernon national figure<br>road)<br>Clinton Henry national figure<br>Clintonville Cedar another town<br>Cloverdale Benton flora<br>Coale or Coal Henry mineral<br>Coale or Coal Henry mineral<br>Coale de Cedar mineral<br>Coale St. Clair flora<br>Cole Camp Benton local figure<br>Colesburg Henry mineral<br>Colesville Bates local figure<br>College Hickory<br>Collen's Ford Vernon local figure<br>Collins St. Clair township<br>Coloma Henry another town<br>Como Henry acronym<br>Consville Henry local figure<br>Consville Henry Iocal figure<br>Consville Henry St. Clair Comp<br>Consville Henry St. Clair Creek<br>Connely's Springs Vernon Settler   | Childers          | Hickory   | local figure    |
| Claud Cedar local figure<br>Clay P.O. St. Clair<br>Clayton Station (rail-<br>road)<br>Clinton (rail-<br>road)<br>Clinton (rail-<br>road)<br>Clinton (rail-<br>road)<br>Clinton (rail-<br>road)<br>Clinton (rail-<br>road)<br>Clinton (rail-<br>Vernon national figure<br>Cedar another town<br>Cloverdale Cedar another town<br>Cloverdale Benton flora<br>Coale or Coal Henry mineral<br>Coale Henry mineral<br>Coale Henry mineral<br>Cole Camp Benton local figure<br>Colesburg Henry mineral<br>Colesville Bates local figure<br>College Hickory<br>Collen's Ford Vernon local figure<br>Collins St. Clair township<br>Coloma Henry another town<br>Como Henry acronym<br>Consville Henry local figure<br>Con Creek St. Clair creek<br>Connely's Springs Vernon settler   | Chloe P.O.        | St. Clair | local figure    |
| Clay<br>Clay P.O.St. ClairClayton Station (rail-<br>road)Vernonnational figureClintonHenrynational figureClintonvilleCedaranother townCloverdaleBentonfloraCoale or CoalHenrymineralCoale or CoalHenrymineralCoaleCedarmineralCoaleHenrymineralCoaleHenrymineralCobbSt. ClairfloraCole CampBentonlocal figureColesburgHenrymineralColesvilleBateslocal figureCollen's FordVernonlocal figureColmaHenryanother townComoHenryanother townConsvilleHenrylocal figureConsvilleHenryacronymConsvilleHenrylocal figureCoon CreekSt. ClaircreekConnely's SpringsVernonsettler  | Chouteau's Store  | Bates     | state figure    |
| Clayton Station (rail-<br>road)Vernonnational figureClintonHenrynational figureClintonvilleCedaranother townCloverdaleBentonfloraCoale or CoalHenrymineralCoale or CoalHenrymineralCoaleCedarmineralCoaleHenrymineralCoaleHenrymineralCobbSt. ClairfloraCole CampBentonlocal figureColesburgHenrymineralColesvilleBateslocal figureCollen's FordVernonlocal figureColmaHenryanother townComoHenryanother townConsvilleHenrylocal figureConsvilleKenryconspan="2">ConsvilleConsvilleKenrylocal figureConsvilleKenryacronymConsvilleKenrylocal figureConnely's SpringsVernonsettler   | Claud             | Cedar     | local figure    |
| road)ClintonHenrynational figureClintonvilleCedaranother townCloverdaleBentonfloraCoale or CoalHenrymineralCoal or CoalHenrymineralCoaleHenrymineralCoaleHenrymineralCoaleBentonlocal figureCobbSt. ClairfloraCole CampBentonlocal figureColesburgHenrymineralColesvilleBateslocal figureColler's FordVernonlocal figureColomaHenryanother townComoHenryanother townComoHenryacronymConsvilleHenrylocal figureCoon CreekSt. ClaircreekConnely's SpringsVernonsettler  | Clay P.O.         | St. Clair |                 |
| ClintonvilleCedaranother townCloverdaleBentonfloraCoale or CoalHenrymineralCoal for CoalHenrymineralCoaleHenrymineralCoaleHenrymineralCobbSt. ClairfloraCole CampBentonlocal figureColesburgHenrymineralColesvilleBateslocal figureCollegeHickorycoal figureCollen's FordVernonlocal figureColomaHenryanother townComoHenryanother townConsvilleHenryacronymConsvilleHenrylocal figureConnely's SpringsVernonsettler  |                   | Vernon    | national figure |
| CloverdaleBentonfloraCoale or CoalHenrymineralCoal fullCedarmineralCoaleHenrymineralCoaleHenrymineralCobbSt. ClairfloraCole CampBentonlocal figureColesburgHenrymineralColesvilleBateslocal figureCollegeHickoryCollen's FordCollinsSt. ClairtownshipColomaHenryanother townComoHenryacronymConsvilleHenrylocal figureConsvilleKernonst. ClairConsvilleKernyst. Cole figureConsvilleKernyst. ClairConsvilleKernyst. ClairConnely's SpringsVernonsettler   | Clinton           | Henry     | national figure |
| Circle or CoalHenrymineralCoale or CoalHenrymineralCoaleHenrymineralCoaleHenrymineralCobbSt. ClairfloraCole CampBentonlocal figureColesburgHenrymineralColesvilleBateslocal figureCollegeHickoryCollen's FordVernonlocal figureCollinsSt. ClairtownshipColomaHenryanother townComoHenryacronymConsvilleHenrylocal figureCoon CreekSt. ClaircreekConnely's SpringsVernonsettler  | Clintonville      | Cedar     | another town    |
| Coale of coalHenrymineralCoaleHenrymineralCoaleHenrymineralCobbSt. ClairfloraCole CampBentonlocal figureColesburgHenrymineralColesvilleBateslocal figureCollegeHickoryCollen's FordVernonlocal figureColomaSt. ClairtownshipColomaHenryanother townComoHenryacronymConsvilleHenrylocal figureCoon CreekSt. ClaircreekConnely's SpringsVernonsettler   | Cloverdale        | Benton    | flora           |
| CoaleHenrymineralCoaleHenrymineralCobbSt. ClairfloraCole CampBentonlocal figureColesburgHenrymineralColesvilleBateslocal figureCollegeHickoryCollen's FordVernonlocal figureColomaSt. ClairtownshipColomaHenryanother townComoHenryacronymConsvilleHenrylocal figureCoon CreekSt. ClaircreekConnely's SpringsVernonsettler  | Coale or Coal     | Henry     | mineral         |
| CouncSt. ClairfloraCobbSt. ClairfloraCole CampBentonlocal figureColesburgHenrymineralColesvilleBateslocal figureCollegeHickoryCollen's FordVernonlocal figureCollinsSt. ClairtownshipColomaHenryanother townComoHenryacronymConsvilleHenrylocal figureCoon CreekSt. ClaircreekConnely's SpringsVernonsettler  | Coal HIll         | Cedar     | mineral         |
| ColeCompBentonlocal figureColesburgHenrymineralColesvilleBateslocal figureCollegeHickoryCollen's FordVernonlocal figureCollinsSt. ClairtownshipColomaHenryanother townComoHenryacronymConsvilleHenrylocal figureCoon CreekSt. ClaircreekConnely's SpringsVernonsettler  | Coale             | Henry     | mineral         |
| ColesburgHenrymineralColesvilleBateslocal figureCollegeHickoryCollen's FordVernonlocal figureCollinsSt. ClairtownshipColomaHenryanother townComoHenryacronymConsvilleHenrylocal figureCoon CreekSt. ClaircreekConnely's SpringsVernonsettler  | Cobb              | St. Clair | flora           |
| ColesvilleBateslocal figureCollegeHickoryCollen's FordVernonlocal figureCollinsSt. ClairtownshipColomaHenryanother townComoHenryacronymConsvilleHenrylocal figureCoon CreekSt. ClaircreekConnely's SpringsVernonsettler   | Cole Camp         | Benton    | local figure    |
| CollegeHickoryCollen's FordVernonlocal figureCollinsSt. ClairtownshipColomaHenryanother townComoHenryacronymConsvilleHenrylocal figureCoon CreekSt. ClaircreekConnely's SpringsVernonsettler  | Colesburg         | Henry     | mineral         |
| Collen's FordVernonlocal figureCollinsSt. ClairtownshipColomaHenryanother townComoHenryacronymConsvilleHenrylocal figureCoon CreekSt. ClaircreekConnely's SpringsVernonsettler  | Colesville        | Bates     | local figure    |
| CollinsSt. ClairtownshipColomaHenryanother townComoHenryacronymConsvilleHenrylocal figureCoon CreekSt. ClaircreekConnely's SpringsVernonsettler   | College           | Hickory   |                 |
| ColomaHenryanother townComoHenryacronymConsvilleHenrylocal figureCoon CreekSt. ClaircreekConnely's SpringsVernonsettler   | Collen's Ford     | Vernon    | local figure    |
| ComoHenryacronymConsvilleHenrylocal figureCoon CreekSt. ClaircreekConnely's SpringsVernonsettler  | Collins           | St. Clair | township        |
| ConsvilleHenrylocal figureCoon CreekSt. ClaircreekConnely's SpringsVernonsettler  | Coloma            | Henry     | another town    |
| Coon CreekSt. ClaircreekConnely's SpringsVernonsettler  | Como              | Henry     | acronym         |
| Connely's Springs Vernon settler  | Consville         | Henry     | local figure    |
|   | Coon Creek        | St. Clair | creek           |
| Copeland P.O. St. Clair settler   | Connely's Springs | Vernon    | settler         |
|   | Copeland P.O.     | St. Clair | settler         |

| Name |
|------|
|      |

C

1

312

| Corbin P.O.          |
|----------------------|
| Cornersville         |
| Cornland             |
| Courtney             |
| Cove City            |
| Crackerbox           |
| Cresent Hill         |
| Crest                |
| Crook's Springs      |
| Cross Roads          |
| Cross Timbers        |
| Crow and Crutchfield |
| Culver               |
| Damascus P.O.        |
| Dana                 |
| Decherd              |
| Dederick             |
| Deepwater            |
| Deepwater P.O.       |
| Deepwater P.O.       |
| Deerfield            |
| Dell                 |
| Delmar P.O.          |
| Dito P.O.            |
| Dixon's Store        |
| Dollie               |
| Donia P.O.           |
| Dottie P.O.          |
| Doyleston P.O.       |
| Drexel               |
| Duncan Creek P.O.    |
| Dunnagan's Grove     |
|                      |

| County      | Named for    |
|-------------|--------------|
| St. Clair   | settler      |
| Hickory     | location     |
| Bates       | flora        |
| Bates       | local figure |
| Bates       | creek        |
| Cedar       | size         |
| Bates       | hill         |
| Benton      | location     |
| St. Clair   | local figure |
| St. Clair   | location     |
| Hickory     | flora        |
| St. Clair   | local figure |
| Bates       | local figure |
| St. Clair   | Biblical     |
| Bates       |              |
| Bates       | local figure |
| Vernon      | local figure |
| Henry       | stream       |
| Henry       | stream       |
| Hickory     | location     |
| Vernon      | township     |
| Benton      |              |
| Henry       | another town |
| St. Clair   | joke         |
| Cedar       | owner        |
| St. Clair   |              |
| St. Clair   | local figure |
| St. Clair   | local figure |
| St. Clair   | local figure |
| Cass, Bates | capitalist   |
| Vernon      | local figure |
| Vernon      | local figure |
|             |              |

•

•

| Name               | County    | Named for         |
|--------------------|-----------|-------------------|
| Duroc              | Benton    | fauna             |
| Dwight P.O.        | St. Clair | joke              |
| Eaton              | Cedar     | local figure      |
| Ebb P.O.           | St. Clair |                   |
| Edgewood           | Henry     | location          |
| Edmonson           | Benton    | family            |
| Edsall             | Cedar     | local figure      |
| Edwards            | Benton    | local figure      |
| El Dorado Springs  | Cedar     | ideal             |
| Elk Fork P.O.      | Bates     | creek             |
| Elkhart            | Bates     | township          |
| Elkton             | Hickory   | fauna             |
| Ellis              | Vernon    | railroad employee |
| English settlement | St. Clair | settlers          |
| Enoch P.O.         | Vernon    | local figure      |
| Eve                | Vernon    | local figure      |
| Fairfield          | Benton    | situation         |
| Fairmount          | Henry     | descriptive       |
| Fairview           | Vernon    | descriptive       |
| Fair Oaks          | Bates     | flora             |
| Fargo              | Benton    | national figure   |
| Feely Junction     | Bates     | family            |
| Filley             | Cedar     | state figure      |
| Fincastle          | Cedar     | unknown           |
| Finey              | Henry     | family            |
| Forthview          | Benton    | descriptive       |
| Forest Grove       | Cedar     | situation         |
| Foster             | Bates     | national figure   |
|                    |           |                   |

Benton

Benton

Benton

Cedar

ideal

ideal

local figure

local figure

1

Fredonia

Fremont

Fristoe

Fristoe Town

| Name                | County    | Named for                |
|---------------------|-----------|--------------------------|
| Fuller              | Benton    |                          |
| Gaines              | Henry     | local figure             |
| Galbreath           | Henry     | local figure             |
| Galmey              | Hickory   |                          |
| Gardner's Mills     | St. Clair | mill                     |
| Garland             | Henry     | local figure             |
| Germantown          | Henry     | settlers                 |
| Gerster             | St. Clair | local figure             |
| Gibson              | Benton    | local figure             |
| Glenrock            | Henry     | local figure             |
| Goff's P.O.         | Henry     | local figure             |
| Goodrick            | Vernon    | local figure             |
| Goose Creek         | Hickory   |                          |
| Gooseneck           | Hickory   |                          |
| Gouge-eye           | Henry     | fights                   |
| Graceland           | Cedar     | situation                |
| Grand Osage Village | Vernon    | inhabitants              |
| Grange Hall         | Henry     | granges                  |
| Grapevine P.O.      | St. Clair | fauna                    |
| Greene Springs      | Vernon    | local figure,<br>springs |
| Griesel P.O.        | St. Clair | local figure             |
| Haletown Settlement | Vernon    | local figure             |
| Halls Point         | Cedar     | family                   |
| Hamlet              | Cedar     | local figure             |
| Handley             | Vernon    | local figure             |
| Handley             | Vernon    | MKT                      |
| Harah               | Hickory   |                          |
| Hardscrabble        | Bates     | joke                     |
| Hardwood            | Vernon    | flora                    |
| Harlan Junction     | St. Clair | figure                   |
| Harmony Mission     | Bates     | ideal                    |
| -                   |           |                          |

T

.

(

| Name                 | County        | Named for         |
|----------------------|---------------|-------------------|
| Harper P.O.          | St. Clair     | local figure      |
| Harris               | Vernon        | local figure      |
| Hartley              | Cedar         | local figure      |
| Harvey               | Henry         | national figure   |
| Harviell             | Henry         |                   |
| Hardwood             | Vernon        | state figure      |
| Hastian              | Benton        | local family      |
| Hartwell             | Henry         | railroad employee |
| Heimsath's Store     | Benton        | local figure      |
| Heard's Spring       | Hickory       | local figure      |
| Hermitage            | Hickory       | national figure   |
| Hockman              | Benton        | local figure      |
| Hog Eye              | Vernon        | descriptive       |
| Hogle's Creek P.O.   | St. Clair     | creek             |
| Hoover               | Vernon        | local figure      |
| Hortense             | Henry         | literary          |
| Horton               | Vernon        | railroad official |
| Howard               | Bates         | township          |
| Hudson               | Bates         | river             |
| Humble               | Vernon        | local figure      |
| Hume                 | Bates         | another town      |
| Huntingdale          | Henry         | descriptive       |
| Hyattsville          | Cedar         | local figure      |
| Iconium              | St. Clair     | Biblical          |
| Igo P.O.             | Vernon        | joke              |
| Industry             | Henry         | ideal             |
| Ionia                | Benton-Pettis | Masonic           |
| Iuka Springs         | St. Clair     | Indian            |
| Ivy                  | Cedar         | descriptive       |
| Jaketown             | Cedar         | local figure      |
| Jenkin's Bridge P.O. | St. Clair     | bridge            |
| Jerico Springs       | Cedar         | Biblical          |

315

U

L

ŀ

| Name                 | County    | Named for                   |
|----------------------|-----------|-----------------------------|
| Jerusalem            | Cedar     | Biblical                    |
| Johnson City         | St. Clair | national figure             |
| Johnstown            | Bates     | local figure                |
| Jonesville           | Henry     | local figure                |
| Jordan               | Hickory   | local figure                |
| Judy's Gap           | Hickory   | local figure                |
| Kader                | Cedar     | local figure                |
| Katy P.O.            | Vernon    | railroad                    |
| Keith                | Bates     | capitalist                  |
| Ketterman P.O.       | Vernon    | local figure                |
| Kimseyville          | Henry     | local figure                |
| Kinneytown           | Cedar     | local figure                |
| Kisner P.O.          | Bates     | local figure                |
| Knobby P.O.          | Benton    | creek                       |
| Kreissel's Mill P.O. | Benton    | creek mill                  |
| LaDue                | Henry     | railroad capitalist         |
| Lahia                | Bates     |                             |
| Lake Creek           | Benton    | stream                      |
| Lamberton's Store    | Cedar     | local figure                |
| Lancaster            | Cedar     | another town                |
| Lebeck               | Cedar     | local figure                |
| Leesville            | Henry     | local figure                |
| Lelia                | Cedar     | local figure                |
| Leslie               | Benton    | family                      |
| Levy                 | Henry     | local railroad<br>figure    |
| Lewis Station        | Henry     | local railroad<br>figure    |
| Ligonier P.O.        | Vernon    |                             |
| Lincoln              | Benton    | national railroad<br>figure |
| Lindale              | St. Clair | U.K. railroad               |
| Little Osage         | Vernon    | river                       |
| Little Osage Village | Vernon    | inhabitants                 |

)

7

.

| Name                           | County    | Named for                       |
|--------------------------------|-----------|---------------------------------|
| Lively                         | Benton    | descriptive                     |
| Locust Grove                   | Henry     | flora                           |
| Log Town                       | Benton    | descriptive                     |
| Lone Oak P.O.                  | Bates     | stream                          |
| Lone Spring                    | Hickory   | descriptive                     |
| Louisville                     | Bates     | another town                    |
| Lowry City                     | St. Clair | out of state<br>railroad figure |
| Lucas P.O.                     | Henry     | settler                         |
| Macedonia P.O.                 | Hickory   | Greek area                      |
| McPeak Switch                  | Bates     | railroad capitalist             |
| Majorville                     | Benton    | settler                         |
| Mallard                        | Henry     | flora, railroad                 |
| Malt's Point                   | Cedar     |                                 |
| Manoa                          | St. Clair | Indian ?                        |
| Marge                          | St. Clair | local railroad<br>figure        |
| Marion                         | Vernon    | national figure                 |
| Marshall Creek Settle-<br>ment | Henry     | creek                           |
| Marvel P.O.                    | Bates     | local figure                    |
| Marvin P.O.                    | Henry     | local figure                    |
| Masters                        | Cedar     | state figure                    |
| Mate Creek                     | Cedar     | creek                           |
| Maurine                        | Henry     | local railroad<br>figure        |
| Mayesburgh                     | Bates     | local figure                    |
| Meadow                         | Cedar     | flora                           |
| Melvin P.O.                    | Benton    | local figure                    |
| Merwin                         | Bates     | railroad capitalist             |
| Metz                           | Vernon    | Franco-Prussian<br>battle       |
| Midway                         | Bates     | location                        |
| Milo                           | Vernon    | railroad settler                |

I

l

| Name             | County    | Named for                   |
|------------------|-----------|-----------------------------|
| Mokan            | Bates     | location                    |
| Mollie P.O.      | Cedar     | local figure                |
| Monegaw P.O.     | St. Clair | spring                      |
| Monteith         | Bates     | by railroad                 |
| Monegaw City     | St. Clair | spring                      |
| Montevallo       | Vernon    | descriptive                 |
| Montrose         | Henry     | descriptive-railroad        |
| Mora             | Benton    | Mexican-railroad            |
| Morris Place     | Vernon    | state figure, rail-<br>road |
| Mounds           | Vernon    | location                    |
| Moundville       | Vernon    | situation                   |
| Mountain View    | Benton    | situation                   |
| Mount Enterprise | Cedar     |                             |
| Mount Hulda      | Benton    |                             |
| Mount Langdon    | Cedar     | situation                   |
| Mt. Zion P.O.    | Henry     | church                      |
| Mulberry P.O.    | Bates     | creek                       |
| Mule Creek       | Cedar     | creek                       |
| N & M Connection | Vernon    | descriptive, rail-<br>road  |
| Nassau Junction  | Vernon    | New York town,<br>railroad  |
| Nay              | Benton    | family                      |
| Needmore         | Cedar     | joke                        |
| Nemo             | Hickory   | literacy                    |
| Nevada           | Vernon    | Calif. county               |
| New Covington    | Henry     | local railroad<br>figure    |
| New Home         | Bates     | local figure                |
| New Tiffin       | St. Clair |                             |
| New Piper        | Henry     | local figure                |
| New Town         | Benton    | for owners                  |
| Noah P.O.        | Henry     | Biblical                    |

l

K

| Name                     | County    | Named for           |
|--------------------------|-----------|---------------------|
| Nobby                    | Benton    |                     |
| Norris                   | Henry     | stream              |
| Norrisfork               | Henry     | stream              |
| North P.O.               | Henry     | railroad capitalist |
| Northville               | St. Clair |                     |
| Nyhart P.O.              | Bates     | pioneer             |
| Ohio P.O.                | St. Clair | state               |
| Old Montevallo           | Vernon    | situation           |
| Old Shawnee Town         | Benton    |                     |
| Old Tiffin               | St. Clair | Ohio town           |
| Old Town (Osage village) | Benton    | age                 |
| Olympia                  | Cedar     | another town        |
| Onen                     | Cedar     | local figure        |
| Orion P.O.               | St. Clair |                     |
| Osage                    | Benton    | river               |
| Osceola                  | St. Clair | Indian              |
| Osiris                   | Cedar     | mythology           |
| Ovid                     | Bates     | local figure        |
| Oyer                     | St. Clair | store owner         |
| Pacetown                 | Cedar     | local figure        |
| Packard                  | Hickory   |                     |
| Palopinto                | Benton    | Spanish             |
| Panama                   | Vernon    | another city        |
| Pape                     | St. Clair | local figure        |
| Papinsville              | Bates     | local figure-French |
| Parkerville              | Bates     | local figure        |
| Parks Grove P.O.         | St. Clair | local figure        |
| Parks Settlement         | Henry     | family              |
| Pashaw                   | Vernon    | Indian              |
| Passaic                  | Bates     | another town        |
| Passo                    | Benton    | Mexican             |
| Patrick                  | Henry     | national figure     |
|                          |           |                     |

| Payntersville Cedar local figure   |   |
|------------------------------------|---|
|                                    |   |
| Peel Tree Benton flora             |   |
| Peoria P.O. Bates Indians          |   |
| Pepperville Cedar nickname         |   |
| Peru Bates S. American countr      | 1 |
| Petersburgh Henry local figure     |   |
| Piper Henry local figure           |   |
| Pittsburg Hickory family           |   |
| Pleasant Gap Bates situation       |   |
| Pleasant Site St. Clair situation  |   |
| Pleasant Run Vernon stream         |   |
| Pleasant Valley Vernon situation   |   |
| Pleasant View Cedar situation      |   |
| Poplar Benton flora                |   |
| Portia Vernon literary             |   |
| Prairie City Bates situation       |   |
| Preston Hickory                    |   |
| Prewitt Vernon                     |   |
| Quarles P.O. Henry settler         |   |
| Queen City of the Osage St. Clair  |   |
| Quincy Hickory national figure     |   |
| Racket Benton                      |   |
| Rainey P.O. St. Clair local figure |   |
| Raymond Benton local figure        |   |
| Red Hill Cedar descriptive         |   |
| Reo Vernon auto, railroad          |   |
| Reynard Bates railroad figure      |   |
| Richards Vernon capitalist         |   |
| Rich Hill Bates capitalist         |   |
| Rich Hill P.O. Bates situation     |   |
| Rinehart P.O. Vernon local figure  |   |
| Rively Bates capitalist            |   |
| Rock P.O. Vernon situation         |   |

320

í

1

Î

| News               |           |                       |
|--------------------|-----------|-----------------------|
| Name               | County    | Named for             |
| Rockville          | Bates     | situation             |
| Roney              | Hickory   |                       |
| Rookins P.O.       | St. Clair | local figure          |
| Roscoe             | St. Clair |                       |
| Roseland P.O.      | Henry     | school                |
| Rose P.O.          | St. Clair | flora                 |
| Rosier             | Bates     | local figure          |
| Round Prairie      | Vernon    | location              |
| Rowland            | Cedar     | local figure          |
| Rucker             | Bates     | local railroad figure |
| Ryther             | Vernon    |                       |
| Sacville           | Cedar     | river                 |
| St. Hellen         | Cedar     | •                     |
| Sample P.O.        | St. Clair | local figure          |
| Sandridge          | Cedar     | location              |
| Sandstone P.O.     | Vernon    | location              |
| Santiago           | Benton    | S. American town      |
| Schell City        | Vernon    | capitalist            |
| Schuyler           | Benton    | family                |
| Seldom             | Bates     | joke                  |
| Sexson             | Cedar     | local figure          |
| Shanghai           | Vernon    | character             |
| Shawnee Mound P.O. | Henry     | location              |
| Shawnee P.O.       | Henry     | Indians               |
| Sheldon            | Vernon    | railroad              |
| Shiptonsburg       | Benton    | local figure          |
| Shobe              | Bates     | local figure          |
| Smackout           | Cedar     | descriptive           |
| Small P.O.         | St. Clair | local figure          |
| Smoky Row          | Bates     | appearance            |
| Sonta P.O.         | St. Clair |                       |
| South Drexel       | Bates     | direction             |
| South Worland      | Bates     | direction, railroad   |
|                    |           |                       |

| Name           | County    | Named for .               |
|----------------|-----------|---------------------------|
| Sparrow P.O.   | Henry     | creek                     |
| Speedwell      | St. Clair |                           |
| Sprague        | Bates     | railroad capitalist       |
| Spring City    | St. Clair | location                  |
| Spring Grove   | Henry     | location                  |
| Spruce         | Bates     |                           |
| Stafford       | Hickory   | another town              |
| Stockton       | Cedar     | national figure           |
| Story P.O.     | St. Clair | local figure              |
| Stotesbury     | Vernon    | railroad capitalist       |
| Strington      | Vernon    | descriptive               |
| Stuart City    | Bates     | local railroad figure     |
| Stumpton       | Bates     | descriptive               |
| Swartz         | Vernon    | capitalist                |
| Taberville     | St. Clair | local figure              |
| Tackner        | Benton    | local figure              |
| Tahoma         | Benton    | Mexican                   |
| Taylor's Store | Cedar     | local figure              |
| Теро           | Henry     | settler                   |
| Temple P.O.    | Vernon    | local figure              |
| Terry P.O.     | St. Clair | local figure              |
| Thrush         | Henry     | local figure              |
| Tiffen         | St. Clair |                           |
| Tiger          | Bates     | mineral                   |
| Tightwad       | Henry     | joke                      |
| Tingley        | Cedar     | local figure              |
| Toledo P.O.    | Henry     | local figure              |
| Tope P.O.      | Henry     | local figure              |
| Tracy Junction | St. Clair | railroad station<br>agent |
| Turkey Creek   | Benton    | location                  |
| Umber          | Cedar     | local figure              |
| Uneeda         | Henry     | biscuits                  |

)

-

D

.

| Name              | County    | Named for                   |
|-------------------|-----------|-----------------------------|
| Union Town        | Bates     | another town                |
| Urbana            | Hickory   |                             |
| Urich             | Henry     | foreigner                   |
| Valhalla P.O.     | St. Clair | literary                    |
| Veve P.O.         | Vernon    | local figure                |
| Vinton            | Bates     | family                      |
| Virgil City       | Cedar     | local figure                |
| Virgil City       | Vernon    | local figure                |
| Virginia          | Bates     | settler                     |
| Vista P.O.        | St. Clair | local figure                |
| Voice P.O.        | Vernon    |                             |
| Wagoner           | Cedar     | local figure                |
| Wales             | Vernon    | country, railroad           |
| Walker            | Vernon    | local figure, rail-<br>road |
| Walnut            | Bates     | capitalist                  |
| Walnut Creek P.O. | Bates     | stream                      |
| Want-a-More       | St. Clair | social                      |
| Warder            | Vernon    | local figure                |
| Warsaw            | Benton    | foreign town                |
| Warwick P.O.      | Vernon    | foreign                     |
| Waverly           | Henry     | another town                |
| Weaubleau         | Hickory   | stream                      |
| West Butler       | Bates     | descriptive, rail-<br>road  |
| West Eldorado     | Cedar     | direction                   |
| West Point        | Bates     | descriptive                 |
| Wheatland         | Hickory   | another town                |
| Wheeling P.O.     | Vernon    | local figure                |
| Whitakerville     | Benton    | family                      |
| White Cloud       | Hickory   | Indian                      |
| Whitehare         | Cedar     | local figure                |
| White Spring      | Benton    | spring                      |

•

| Name          | County    | Named for             |
|---------------|-----------|-----------------------|
| Whitley       | St. Clair | local figure          |
| Williamsburg  | Cedar     | local figure          |
| Willowville   | Cedar     | tree                  |
| Winchell      | Henry     | railroad area         |
| Windsor       | Henry     | foreign               |
| Wisdom        | Benton    | local figure          |
| Wisdom P.O.   | St. Clair |                       |
| Wolfe P.O.    | Vernon    | local figure          |
| Worland       | Bates     | local railroad figure |
| Wrightsburg   | Bates     | local figure          |
| Wyatt's Grove | St. Clair | family                |
| Yeager        | Benton    | settler               |
| Yocum         | Benton    | settler               |
| Yolo P.O.     | Henry     | California town       |
| Youngtown     | Cedar     | local figure          |
| Zinc          | Benton    | mineral               |
| Zodiac        | Vernon    | spring                |
| Zora          | Benton    | Biblical              |
| Zulu          | Vernon    | foreign               |

Ċ

11

.

## Townships

| Name         | County    | Named for       |
|--------------|-----------|-----------------|
| Appleton     | St. Clair | town            |
| Bacon        | Vernon    | local figure    |
| Badger       | Vernon    | local figure    |
| Bear Creek   | Vernon    | -               |
| Benton       | Cedar     | T. H. Benton    |
| Bethlehem    | Henry     | church          |
| Big Creek T. | Henry     | stream          |
| Blue Mound   | Vernon    | mound           |
| Bogard       | Henry     | stream          |
| Box          | Cedar     | local figure    |
| Butler       | St. Clair | national figure |
| Cedar        | Cedar     | county          |
| Center       | Hickory   | location        |
| Center       | St. Clair | location        |
| Center       | Vernon    | location        |
| Chalk Level  | St. Clair | town            |
| Charlotte    | Bates     | local figure    |
| Clear Creek  | Vernon    | stream          |
| Clinton      | Henry     | town            |
| Coal         | Vernon    | mineral         |
| Cole         | Benton    | local figure    |
| Dallas       | St. Clair | local figure    |
| Davis        | Henry     | local figure 🕒  |
| Deepwater    | Bates     | stream          |
| Deepwater    | Henry     | stream          |
| Deer Creek   | Bates     | stream          |
| Deer Creek   | Henry     | stream          |
| Deerfield    | Vernon    | fauna           |
| Dover        | Vernon    | family          |
| Doyal        | St. Clair | local figure    |
| Elkhart      | Bates     | for town        |
|              |           |                 |

# Townships: Continued

1

| Name          | County    | Named for       |
|---------------|-----------|-----------------|
| Fairview      | Henry     | school          |
| Field's Creek | Henry     | local figure    |
| Fristoe       | Benton    | local figure    |
| Grand River   | Bates     | river           |
| Grand River   | Henry     | river           |
| Greene        | Hickory   | national figure |
| Harrison      | Vernon    | national figure |
| Henry         | Vernon    | local figure    |
| Hickory       | Benton    | national figure |
| Hickory       | Hickory   | national figure |
| Homer         | Bates     |                 |
| Honey Creek   | Henry     | stream          |
| Howard        | Bates     | state figure    |
| Hudson        | Bates     | town            |
| Jackson       | St. Clair | national figure |
| Jefferson     | Cedar     | national fígure |
| Jordan        | Hickory   | town            |
| Lake          | Vernon    | lake            |
| Leesville     | Henry     | town            |
| Lindsey       | Benton    | local figure    |
| Linn          | Cedar     | flora           |
| Lone Oak      | Bates     | stream          |
| Madison       | Cedar     | national figure |
| Metz          | Vernon    | town            |
| Mingo         | Bates     | creek           |
| Montevallo    | Vernon    | town            |
| Montgomery    | Benton    | local figure    |
| Montgomery    | Hickory   | local figure    |
| Mound         | Bates     | topography      |
| Moundville    | Vernon    | town            |
| Mt. Pleasant  | Bates     | situation       |
|               |           |                 |

Þ

# Townships: Continued

ą

6

| Name         | County    | Named for                    |
|--------------|-----------|------------------------------|
| New Home     | Bates     | town                         |
| Osage        | Bates     | river                        |
| Osage        | Henry     | river                        |
| Osage        | St. Clair | river                        |
| Osage        | Vernon    | river                        |
| Osceola      | St. Clair | town                         |
| Pleasant Gap | Bates     | town                         |
| Polk         | St. Clair | national political<br>figure |
| Prairie      | Bates     | town                         |
| Pres Blevins | Henry     | local figure                 |
| Richland     | Vernon    | farm land                    |
| Rockville    | Bates     | town                         |
| Roscoe       | St. Clair | town                         |
| Shawnee      | Henry     | Indians                      |
| Speedwell    | St. Clair | surveyor                     |
| Springfield  | Henry     | another town                 |
| Spruce       | Bates     | town                         |
| Stark        | Hickory   | creek                        |
| Summers      | Vernon    | settlers                     |
| Summit       | Bates     | situation                    |
| Taber        | St. Clair | town                         |
| Tebo         | Henry     | stream                       |
| Tom          | Benton    | settler                      |
| Tyler        | Hickory   | national political<br>figure |
| Union        | Benton    | descriptive                  |
| Virgil       | Vernon    | town                         |
| Walker       | Henry     | settler                      |
| Walker       | Vernon    | town                         |
| Washington   | Cedar     | national political<br>figure |

# Townships: Continued

| Name           | County    | Named for                    |
|----------------|-----------|------------------------------|
| Washington     | St. Clair | national political<br>figure |
| Washington     | Vernon    | national political<br>figure |
| Weaubleau      | Hickory   | stream                       |
| West Boone     | Bates     | national figure              |
| Wheatland      | Hickory   | town                         |
| White Oak      | Henry     | stream                       |
| White Township | Benton    | local figure                 |
| Williams       | Benton    | local figure                 |
| Windsor        | Henry     | town                         |

328

Í

1

1

lo

Ţ

••

ĽJ

•

Ē

•

•

•

IV

329

### CODED REFERENCES FOR HISTORICAL GAZETTEER

Į

l

ŀ

AB Standard Atlas of Bates County, Missouri (Chicago: Brock & Company, 1928) ABC A. B. Conrad A. B. Owen ABO ACJ Appleton City Journal, May, 1920 ACTS Acts of the Apostles, Biblical ADH A. D. Hughes AH A. Humphreys AHB W. O. Atkeson, History of Bates County, Missouri (Cleveland, 1918) AJK A. J. King AK Albert Keesser AM Standard Atlas of Morgan County, Missouri (Philadelphia: Alden Company, 1905) AMW A. M. Weaver AW Allen Walker, "Proposed Names for the United States," Modern Language Association of America, December 28, 1937. A. W. Allinson AWA BAB B. A. Biggerstaff BCD Bates County Democrat, May 18, 1916 BCR Bates County Republican, December 7, 1923 BFJ B. F. Jetter Bell Hayes BH BHB B. H. Bratcher BIB Biblical - book, chapter, verse BJ Bill Johnson BM Atlas o' Cass and Bates Counties, Missouri (Sedalia, Missouri: Warner & Foote, 1877) B. M. Wix BMW BRC B. R. Crawford BW Bill Walker ΒZ Ben Zener

| С   | Howard L. Conrad, <u>Encyclopedia of the History of</u><br><u>Missouri</u> (St. Louis: The Southern History Company,<br>1901)   |
|-----|---|
| CA  | Clayton Abbott & Lewis B. Hoff, <u>Missouri History in</u><br><u>Cedar County</u> (Greenfield, Missouri: Vedette<br>Printing Company, 1971)                               |
| CAL | C. A. Lusk  |
| CAM | C. A. Mitchell  |
| СС  | County Court Records - Bates, Benton, Cedar, Henry,<br>Hickory, St. Clair, Vernon counties  |
| ССН | C. C. Haynes  |
| CCL | Cass County Leader  |
| CGM | Campbell's Gazeteer of Missouri (St. Louis: R. A. Campbell, 1874)   |
| CHJ | Ewing Cockrell, <u>History of Johnson County</u> (St.<br>Joseph: Historical Publishing Company, 1918)   |
| СМ  | Colton's Map of Missouri, editions in 1861, 1866, 1870  |
| СМН | C. M. Howard  |
| СР  | Carl Chapman in McDermott, <u>The Spanish in the</u><br><u>Mississippi Valley, 1762-1804</u> (Urbana, Illinois:<br>University of Illinois Press, 1974)                    |
| CPr | Charles Prewitt   |
| CWW | C. W. Wolfe   |
| CZP | Elliott Coues, The Expeditions of Zebulon Montgomery<br>Pike (New York: F. P. Harper, 1895)   |
| DF  | Drury Field   |
| DLF | D. L. Flynn   |
| Ε   | David W. Eaton, "How Missouri Counties, Towns and<br>Streams Were Named," <u>Missouri Historical Review</u> ,<br>10: 197-312, 263-287; 11: 164-200, 330-347;<br>13: 57-74 |
| EB  | Encyclopedia Britannica   |
| EHP | E. H. Pruitt  |
| EIM | E. I. Miller  |
| EJH | E. J. Heerman   |
| ER  | Elizabeth Rubel   |
| EW  | Ed Wilson   |

•1

4

[•

C

0

FEG F. E. Griese Francis Kirby FK F. M. Brady FMB F. M. Davis FMD John West Goodwin, Pacific Railway Business Guide and Gazetteer of Missouri and Kansas (St. Louis, GG 1867) George Hornbeck GH History of Cole, Moniteau, Morgan, Benton, Miller, GHB Maries and Osage Counties, Missouri (Chicago: Goodspeed Publishing Company, 1889) GHH History of Hickory, Polk, Cedar, Dade, and Barton Counties, Missouri (Chicago: Goodspeed Publishing Company, 1889) Mrs. G. M. Mills GMM GWB G. W. Jrown Hammond's Handy Atlas of the World (Boston: C. S. HA Hammond & Company, 1931) HAH H. A. Higgins HAL Hattie A. Landon HC History of Hickory, Polk, Cedar, Dade, and Barton Counties (Chicago: Goodspeed Publishing Company, 1889) HCB History of Cass and Bates Counties, Missouri (St. Joseph: National Historical Publishing Company, 1883) HCP Henry County Plat Book, 1877 HD Hugh Decherd John Hayward, A Gazetteer of the United States of HG America (Hartford, Case, Tiffany & Company, 1853) HH Uel Lamkin, History of Henry County, Missouri (St. Joseph: Historical Publishing Company, 1919) HHAI Frederic W. Hodge (ed.), Handbook of American Indians North of Mexico (Washington: GPO, 1912) HHB H. H. Bratcher HHi F. Marion Wilson, History of Hickory County, Missouri (Hermitage: Wilson Brothers, 1907) HHM Louis Houck, A History of Missouri (Chicago: R. R. Donnelley & Sons Company, 1908)

. وجي

| ннѕс | History of Henry and St. Clair Counties, Missouri<br>(St. Joseph: National Historical Company, 1883) |
|------|--|
| нмм  | Hatawa Map of Missouri, 1844   |
| HPT  | H. P. Thomas   |
|      |  |
| HS   | Henry Slack  |
| нун  | History of Vernon County, Missouri (St. Louis: Brown & Company, 1887)                                |
| ISH  | Illinois State Historical Society Transactions, 1910   |
| JA   | Jim Atteberry  |
| JAG  | J. A. Gunnier  |
| JAH  | J. A. Hake   |
| JAJ  | J. A. Jackson  |
| JAW  | J. A. Weaver   |
| JBJ  | J. B. Journey  |
| JC   | Jim Corbin   |
| JDH  | J. D. Hendricks  |
| JDT  | J. D. Teay   |
| JEC  | J. E. Conyers  |
| JFM  | John F. McDermott, A Glossary of Mississippi Valley<br>French, 1673-1850 (St. Louis, 1941)           |
| JH   | Julian Huff  |
| JL   | James Janning  |
| JM   | John Mills   |
| JNA  | J. N. Adams  |
| JOT  | J. O. Taylor   |
| JP   | Jim Penn   |
| JPD  | J. P. Dennis   |
| JR   | James Roundtree  |
| JRB  | J. R. Boring   |
| JSA  | J. S. Allen  |
| JSB  | J. S. Bacon  |
| JSBa | J. S. Barnett  |
| JSP  | J. S. Pence  |
| JW   | James West, Plainville, U.S.A. (New York, 1945)  |

ł

ł

| JZP  | Zebulon M. Pike Journals, With Letters & Related<br>Documents, Donald Jackson (ed.) (Norman, University<br>of Oklahoma Press, 1966) |
|------|---|
| LC   | Lee Crook   |
| LCO  | Lucetta Cobb  |
| LHB  | James H. Lay, <u>A Sketch of the History of Benton</u><br><u>County, Missouri</u> (Hannibal: Winchell & Ebert<br>Company, 1876)     |
| LLA  | L. L. Alexander   |
| LLU  | L. L. Urich   |
| LR   | Leonard Ray   |
| LTS  | Lee T. Simms  |
| М    | <u>Missouri Maps</u> , 1824, 1844, 1848, 1853, 1860, 1872   |
| MAD  | Missouri and Arkansas Map   |
| MBM  | Mary Balger Myers   |
| MC   | Mildred Church  |
| MD   | Miles Dunning   |
| MHR  | Missouri Historical Review  |
| MI   | Missouri and Illinois Map, 1827   |
| MJ   | Mary Jackson  |
| MM   | Map of Missouri, Illinois, Iowa, Wisconsin (1850)   |
| NMS  | Mrs. Mary Sturgis   |
| MS   | Molly Smith   |
| MSH  | Mrs. Sally Hunt   |
| MTP  | M. T. Peelor  |
| MW   | M. Wilson   |
| NBC  | N. B. Conrad  |
| NH   | Newton Hurst  |
| NMM  | Fiala's <u>New Map of Missouri, 1846, 1860</u>  |
| 0    | John Mathews, <u>The Osages</u> (Norman: University of Oklahoma Press, 1961)  |
| OSHB | Old Settlers' History of Bates County, Missouri<br>(Amsterdam, Missouri, c1897)   |
| OWN  | O. W. Neff  |
| PB   | Code for the plat books of the various counties followed by counties: Bates (B), Benton (BE),                                       |

|      | Cedar (C), Henry (H), Hickory (Hi), St. Clair (St. C),<br>Vernon (V)   |
|------|--|
| PG   | Postal Guide, manuscript United States Post Office records for Missouri  |
| РН   | Nathan H. Parker, <u>The Missouri Hand-book</u> (St. Louis:<br>P. M. Pinckard, 1865)   |
| РМ   | Pierre Margry, Explorations of the Tributaries of the<br>Mississippi and Discovery of the Rocky Mountains,<br>typescript translation by Beatrice Paddock, 1936 |
| PoG  | Polk's Gazetteer, 1891-2   |
| RI   | Rodd Ingles  |
| RIR  | R. I. Ramsay   |
| RJ   | Robert Johnson   |
| RLR  | R. L. Ramsay   |
| RLT  | Mrs. R. L. Tie   |
| RM   | Rand McNally Atlas, 1939   |
| RVH  | R. V. Homes  |
| SC   | Sam Cooper   |
| SCC  | St. Clair County Courier   |
| SCD  | St. Clair County Democrat  |
| SH   | Stanton Herrick  |
| SHa  | Sol Hartley  |
| SJH  | S. J. Hutton   |
| SMS  | S. M. Snodgrass  |
| SNL  | Springfield News & Leader  |
| SSR  | Missouri State Superintendent of Schools Report,<br><u>1931-1932</u>   |
| SWG  | S. W. Gerster  |
| TAL  | T. A. Law  |
| TED  | T. E. Dade   |
| TGB  | T. G. Bernard  |
| TGR  | T. G. Rechow   |
| THBD | T. H. B. Dunnegan  |
| TL   | Reuben Gold Thwaites, Early Western Travels, 1748-<br>1846, XVI (Cleveland: A. H. Clark Company, 1904-<br>1907)  |

İ

| TLC | Reuben Gold Thwaites, Original Journals of the Lewis<br>and Clark Expedition, 1804-1806 (New York: Dodd,<br>Mead & Company, 1904-1906) |
|-----|--|
| TLP | T. L. Pinkerton  |
| TOG | Augusta Graham, Tales of the Osage Country (1929)  |
| TP  | Tom Parks  |
| TWO | T. W. Ogg  |
| VD  | Verne Dyson, <u>The Story of Monegaw</u> , <u>A Chief of the</u><br><u>Osages</u> (Kansas City: I. W. Dumm, 1905)                      |
| VH  | J. B. Johnson, <u>History of Vernon County Missouri</u><br>(Chicago: C. F. Cooper & Company, 1911)                                     |
| W&M | K. K. White & K. W. Miles, <u>A History of Benton</u><br><u>County, Missouri</u> (Clinton: The Printery, 1969)                         |
| WC  | F. M. Williams, <u>Early Days in Cedar County</u> (Kansas<br>City: Punton Clark Publishing Company, 1908)                              |
| WCM | "William Clark Map by John C. Sullivan, 1824,"<br>Missouri Historical Society  |
| WG  | Alphonso Wetmore, <u>Gazetteer of the State of Missouri</u><br>(St. Louis: C. Keemle, 1837)  |
| WGB | W. G. Brown  |
| WGY | Mrs. W. G. Young   |
| WHA | W. H. Allen  |
| WHP | William H. Dorman  |
| WIB | W. I. Bunch  |
| WJ  | William Johnson  |
| WJM | "William Johnson May, 1874," Missouri State Histori-<br>cal Society  |
| WLA | W. L. Allmond  |
| WLC | W. L. Cox  |
| WLP | W. L. Pinkston   |
| WRM | W. R. Morrison   |
| WS  | William Smith  |
| WW  | Walter Williams (ed.), <u>The State of Missouri</u><br>(Columbia, Missouri: E. W. Stephens, 1904)                                      |

)

1

ŧ

### MITIGATION OF THE IMPACT OF THE HARRY S. TRUMAN DAM AND RESERVOIR ON THE CULTURAL-HISTORIC RESOURCES IN THE UPPER OSAGE RIVER VALLEY

From the survey of cultural-historic resources in the Harry S. Truman Reservoir, I wish now to turn to the prospect of mitigating the impact of the dam and reservoir on the cultural resources. First, the survey is itself only an outline of the past in the Upper Osage Valley. It covers the major contours of change and continuity in the valley but only begins to give a picture of sufficient diversity. This can come only through the contributions of those who I invite commentary and criticism, additions of new know. facts that refine, confute, or support the general statements in the Chronology. The place name study or Historical Gazetteer is even more obviously a living thing (or should be). Here I drew especially heavily on earlier compilers, adding to their work my own discoveries. Since place names are always changing, future modifications are inevitable. The Gazetteer and Chronology should not be viewed as completed things but as projects.

My best hope for the cultural-historic resources is that they should provide a sense of perspective for future generations, and therefore, a possible source of wisdom. I believe this can best be achieved through an integrated program of preservation, display, and publication.

I. Preservation:

1

The number one priority for mitigation should be preservation. In this, the work of the Army Corps should compliment not conflict with the work of state and local historical organizations. Since most of the historic sites have already been cleared of their cultural remains, I recommend that the major effort in preservation be in preserving

336

v

memories. An oral history project will draw together the recent past and provide a cultural-historic benchmark by which to measure change in future eras.

a. Oral History

2

By oral history I mean the systematic interviewing of people, with the intention of preserving their memories. This could be as simple as gathering the reminiscenses of a few people talking about specific historic sites, the interviews to be edited to accompany a slide show of the sites. Or it could be a one to two year or continuing project to record in detail the ways in which people have related to their environment in the Osage Valley. How have agriculture, fishing, hunting, mining, recreation, old-age, youth, government, and family changed in the recent past? Such a big oral history project would probably be natural environment oriented. This approach would highlight the diversity of resources in the valley and their changing human uses. There are many types of agricultural soils and settings -bottomland, prairie, and rocky hills in the area. How is one kind of farm and farmer different from another. The same diversity holds in subsoil mineral resources and their exploitation. Interest in mineral resources first drew white men to the valley and there have been diverse efforts aimed at exploiting mineral resources ever since. Regional adaptations to the turbulent weather and fickle rivers also deserve attention. Federal projects, now so important to the region, are relative newcomers and are effecting changes in the Osage Valley that will run very deep. This process of change is itself worth documenting. The Chronology in the survey is suggestive in each of these areas.

b. Historic Sites:

Historic sites should also be included in a program of preservation. The historic site forms and photographs in

the survey offer some information on the important sites in the project area. Colored slide photographic records of the sites most affected by the reservoir project should be made to supplement the black and white photos in the survey. More in-depth research on sites considered for "site enrichment" in proposed public use areas is recommended.

The following list of historic siles on the various rivers affected by the reservoir should be considered for National Register nominations or site enrichment:

> American Fur Company Post Halley's Bluff Baker Post Office Harmony Mission Bledsoe's Ferry Hogles Trading Post Berry Bend Thomas Moore Johnson Library Bone Spring Nigger Springs Caplinger Mills Osceola Steamboat Clinton Artesian Park Landing Cook's Mill Peelor Spring Crossing of the Osage at Roscoe Crow and Crutchfield's Sardis Baptist Church Fairfield Covered Bridge Upper Swinging Bridge Fort Carondelet White Sulphur Spring Francis Rockhouse Whitley Bend Rockhouse Grand Fork

c. Place Names

Special efforts should be made to draw on the heritage of place names outlined in the Historical Gazetteer in establishing new place names with changes demanded by the reservoir project. Below is a list of the places most directly affected by the project:

| Akard             | Baker Post Office |
|-------------------|-------------------|
| Alexander's Mills | Bear Creek        |
| Avery             | Belvoir           |
| Avery School      | Bender's Field    |

Berry Bend Bishop's Store Black Sulphur Springs Blakely's Mill Bledsoe's Landing Brownings Ferry Cal Waldo Bend Caplinger Mills Chorette's Mill Chouteau's Store Clark Sulphur Springs Clinton Cobb Coqswell's Mill Collen's Ford Cook's Mill Coon Creek Settlement Corbin Post Office Crow and Crutchfield's Crossing Crow Island Crow's Mill Dan Waldo Bend Davison Bend Deepwater Dottie Post Office Dunnegan's Mill Fairfield Fairfield School Fort Carondelet Free Nigger Springs Fristoe Town Gardner's Mill

Garrett's Mill Halley's Bluff Hallico River Harris Bend Head of Steamboat Navigation Heath's Bend Heath's Ferry Hoffman Bend Hoffman's Ferry Hogles Creek Holloway Island Horseshoe Bend Howard's Mill Huntley Mill Jackson's Mill Jenkin's Bridge Post Office Kaysinger Bluff Kimsey's Mill La Hunta Lake Sac-Osage Leesville Lime River Little Osage Lower Ferry Marshall Creek Settlement Mine River Monegaw Springs New Town Nigger Springs Old Road Old Shawnee Town

Osage River Osceola Owens Mill Peal Bend Peelor Springs People's Ferry Pomme de Terre River Powers Ferry Rapids de Kaw Ritchie's Mill Rock House Roscoe Sac River Sacosage Sardis Baptist Church Shawnee Bend Smith Bend Son's Ferry Speedwell

Stinking Waters Taber's Ferry Tally Bend Tally's Mill Tebo Tebo Baptist Church Tebo Creek Thornton's Ferry Upper Ferry Valhalla Post Office Want-a-More Warsaw Weaubleau Creek White's Ferry White Sulphur Spring Whitley Bend Wright's Island Yeager

### II. Display

C

Į.

1.

While display of cultural resources is not of as immediate concern as preservation, efforts to highlight the heritage of the region would compliment preservation work by raising consciousness and sensitivity to the value of that cultural heritage.

a. Slides

Colored slides available for public showing should depict the important sites as well as the topography and character of the region.

b. Historic Maps

At modest cost, a collection of historic maps depicting the changing cartographic perceptions of the region could be acquired and displayed. A more ambitious

project might include the commissioning of a large muralmap specially conceived to see the region through the eyes of the past.

c. Printed Material

Several copies of the county histories and any other books or pamphlets in print that relate to the history of the Osage Valley should be acquired and made available.

III. Publications

Another way of raising appreciation for the culturalhistoric heritage in the area would be through a series of pamphlets on selected regions and periods in Osage Valley history.

CONTRACT PRINTING OFFICE: 1983 666-683

يد في

# FILMED

8-84

DTIC